

3-5, December, 2023 Chongqing, China

FINAL PROGRAM

Sponsors:

- ◆ Beijing Institute of Technology
- ◆ The Institution of Engineering and Technology
- **♦** Radar Society of Chinese Institute of Electronics
- ◆ Signal Processing Society of Chinese Institute of Electronics

Organizer:

◆ Beijing Institute of Technology Chongqing Innovation Center

Co-organizers:

- ◆ The No.23 Institute of The Second Academy of China Aerospace Science & Industry Corporation
- ◆ The 38th Research Institute of China Electronics Technology Group Corporation
- ◆ Institute of Remote Sensing Satellites, China Academy of Space Technology
- Aerospace Information Research Institute, Chinese Academy of Sciences
- ◆ The 14th Research Institute of China Electronics Technology Group Corporation





Content

Welcome Message from IET President	1
Welcome Message from Honorary Chair	2
Welcome Message from General Chair	3
Welcome Message from Technical Program Committ	ee Chair 4
Organizations	5
Committee	6
Layout of Conference Venue	10
Schedule	12
Keynote Speech	22
Tutorials	32
Oral Sessions	35
Poster Sessions	73
About Chongqing	170
Transportation	172



Welcome Message from IET President



Hello everyone. I'm Professor Bob Cryan and I'm proud to be the Emeritus President of the Institution of Engineering and Technology – the IET. It is my great pleasure to welcome you all to Radar 2023 – a prestigious conference where you'll hear the latest trends, innovations and developments in radar. It is a real honor to be partnering with the Beijing Institute of Technology on the 6th edition of the Radar conference. The growing success of this conference over the years reflects the great technological development happening in China in the radar technology industry. Events, such as this one today, are incredibly important to bring the right people from all over the world together into one space – and it has never been more important for us all to work closely and to learn from each

For those of you who don't know, the IET is a diverse home for engineering and technology throughout the world and is one of the largest professional institutions. We have 154,000 members in 148 countries, including around 9,000 members in Greater China. We're actually celebrating a special anniversary this year. 100 years ago in 1923, the IET opened its China Local Centre in Shanghai. This is a great example of the long history and friendship we have with China, and we look forward to continuing this for another 100 years! The IET's mission is to inspire, inform and influence the global engineering community, supporting technology innovation to meet the needs of society. In short, we exist to help engineer a better world and this drives everything that we do. We're passionate about supporting engineers and technicians at every stage of their journey – from students and apprentices at the start of their career right through to experience professionals with established skills and capabilities. We're a home for life for engineers and technicians across all sectors and disciplines, of course including those working in radar. We provide opportunities where they can come together to discuss, debate and create solutions to the important issues where radar can have a significant impact.

Across all of our work, we connect individuals with the cutting edge knowledge they need, whilst also bringing them together to make better sense of the challenges we're facing and how to solve them. We believe that by working collaboratively with organizations from all around the world and in particular in China, the engineering community can deliver the solutions that ensure a more digital, smarter and brighter future for us all. By thinking long-term and globally, striving to innovate, using all resources responsibly and championing climate change across governments, industries and wider society, our profession is in the position to foster real change and progress. I'd like to close by thanking the conference organising committee and the Beijing Institute of Technology for inviting me here today to welcome you. From the IET, we look forward to continuing the relationship and building on how we work with many of you in this conference, for years to come.

I hope you enjoy the conference and make the most of this excellent opportunity to learn from the incredible experts here. I wish you and the Radar conference 2023 every success. Thank you.

Bob Coyan

Prof. Bob Cryan, President of the Institution of Engineering and Technology Honorary Chair of IET International Radar Conference 2023

Welcome Message from Honorary Chair



The IET International Radar Conference was initiated by The Institution of Engineering and Technology and the Beijing Institute of Technology in 2008. This series of conferences is held twice every five years. The first conference was held in April 2009 in Guilin, China. IET International Radar Conference 2023 is the sixth IET International Radar Conference in China. Today, it is successfully held in Chongqing, a beautiful mountain city. As the President of the Beijing Institute of Technology and one of the Honorary Chairs of this conference, I sincerely congratulate the opening of this great event.

In today's world, with the development of information technology, many advanced radar systems, such as automotive radars, deformation measurement radars, and Foreign Object Debris (FOD) radars, help improve human living standards and guarantee the safety of people's lives and properties. The

improve human living standards and guarantee the safety of people's lives and properties. The combination of radars and artificial intelligence, biomedical science, the Internet of Things, and some other emerging fields also provide new opportunities to drive the innovation of radar techniques. It can be seen that more civil radars will play continuously important roles in people's modern lives in the near future. To facilitate the innovative development of radar technology, this conference brings the best scientists, researchers, and engineers in the radar research field together, exchanging innovative ideas and promoting cooperation.

As one of the most important sponsors of the series of conferences, Beijing Institute of Technology (BIT) has always been devoted to the economic and social development of China and the technical progress of humans since its establishment in 1940. BIT insists on aiming at the development frontier of the world's science and technology, and contributes to the promotion of technological development in related fields, the improvement of people's livelihood, and the well-being of all humankind with worldwide scholars. As the host of this conference, we will certainly make every effort to do the careful organization and arrangements to make the conference successful.

Finally, I wish this conference a complete success! I also wish the experts, scholars, and friends all the best in Chongqing! I sincerely invite you to visit BIT and the Chongqing Innovation Center of BIT for further communication when you are convenient.

龙腾

Prof. Teng Long, President of Beijing Institute of Technology Academician of Chinese Academy of Engineering Honorary Chair of IET International Radar Conference 2023



Welcome Message from General Chair

It is our great pleasure to welcome you to participate in IET International Radar Conference 2023, which is the sixth IET International Radar Conference series in China after the first five successful conferences held in April 2009, Guilin, April 2013, Xi'an, October 2015, Hangzhou, October 2018, Nanjing and 2020 (published conference papers only), respectively. Becoming more and more active, this conference continues to provide a platform for radar experts and technicians to exchange ideas and achievements by introducing the latest technological development and academic research hot issues of the radar technology.

This conference is sponsored by Beijing Institute of Technology, the Institution of Engineering and Technology, Radar Society of Chinese Institute of Electronics and Signal Processing Society of Chinese Institute of Electronics, organized by Beijing Institute of Technology Chongqing Innovation Center, and co-organized by the No. 23 Institute of the Second Academy of China Aerospace Science & Industry Corporation, the 38th Research Institute of China Electronics Technology Group Corporation, Institute of Remote Sensing Satellites of the China Academy of Space Technology, Aerospace Information Research Institute of the Chinese Academy of Sciences and the 14th Research Institute of China Electronics Technology Group Corporation. We would like to thank the technical co-sponsor, National Key Laboratory of Science and Technology on Space-Born Intelligent Information Processing, National Key Laboratory of Microwave Imaging Technology of the Chinese Academy of Sciences, Key Laboratory of Electronic and Information Technology in Satellite Navigation of the Ministry of Education, Beijing Key Laboratory of Embedded Real-Time Parallel Processing Technology, Key Laboratory of Intelligent Unmanned System Technology, Key Laboratory of Aperture Array and Space Application, Advanced Technology Research Institute of the Beijing Institute of Technology, Yangtze Delta Region Academy of Beijing Institute of Technology, National Nature Science Foundation of China, Chinese Institute of Electronics, China Radar Industry Association, Beijing Institute of Electronics, China Hi-Tech Industrialization Association Intelligent Information Processing Industrialization Branch, Chinese Institute of Command and Control and China Instrument and Control Society, for their strong supports to this conference. We would also express appreciation to all authors, keynote and tutorial speakers for sharing their unique insight into their professional specific areas. Special thanks to the Technical Program Committee for reviewing and selecting the excelle

As you know, Chongqing is one of four municipalities and the biggest city in China in terms of area and population, which is a popular destination for travelers, and also well known for ancient Three Kingdom culture and Three Gorges culture. On behalf of entire organizing committee, sponsors and supporters, we hope you participate in passionate discussions, exchange ideas and enjoy IET International Conference 2023 in this beautiful city.

Prof. Xiaopeng Yang, Beijing Institute of Technology General Chair of IET Radar Conference 2023

格小廳

3

Welcome Message from TPC Chair

On behalf of the Technical Program Committee, I would like to welcome you to the IET International Radar Conference 2023 (IRC 2023). IET International Radar Conference 2023 is IET's 6th international conference held in China specifically dedicated to radar concepts and technologies. The objectives of the series events are to showcase the latest developments in radar technology and to explore related academic research issues, especially on the new applications of radar technology. The lively response to our call for papers confirms again that the IET International Radar Conference is becoming the worldwide forum in the field of radar.

All submitted papers to this conference were reviewed by both the technical program committee and peer-reviewed experts based on publication format, originality, significance, and clarity. Finally, 148 papers were selected for oral presentation and 611 papers for interactive poster presentation. This conference is honored to feature 10 keynote speeches, 3 tutorials, and 87 invited talks from distinguished experts who will share with us their latest research results and their insights into the future radar technique development. During the conference, 30 oral presentation sessions and 7 parallel poster presentation sessions will be given. To our pleasure, the selected papers and invited talks cover a wide range of Advanced Radar Systems and Signal Processing Algorithms, Target Scattering Analysis and Modeling, Marine Target Detection, SAR/ISAR Imaging and Interferometry, Deep Learning for Radar-based Target Recognition, Advanced Radar Application, etc. Parallel to the conference, a commercial exhibition is arranged to show the advances in radar-related technology and publishment.

I would like to express my thanks to all the authors for their outstanding contributions. In particular, I would like to send my appreciation to all technical program committees and reviewers for their hard work and contribution to the conference.

I wish the IET International Radar Conference 2023 a great success. And I hope you will enjoy the conference and your stay in Chongqing.

Thank you!

Assoc. Prof. Yuanhao Li, Beijing Institute of Technology Technical Program Committee Chair of IET International Radar Conference 2023



Organizations

Sponsors:

Beijing Institute of Technology The Institution of Engineering and Technology Radar Society of Chinese Institute of Electronics Signal Processing Society of Chinese Institute of Electronics

Organizer:

Beijing Institute of Technology Chongqing Innovation Center

Co-organizers:

The No. 23 Institute of the Second Academy of China Aerospace Science & Industry Corporation The 38th Research Institute of China Electronics Technology Group Corporation Institute of Remote Sensing Satellites, China Academy of Space Technology Aerospace Information Research Institute, Chinese Academy of Sciences The 14th Research Institute of China Electronics Technology Group Corporation

Technical Sponsors:

National Key Laboratory of Science and Technology on Space-Born Intelligent Information Processing

National Key Laboratory of Microwave Imaging Technology, Chinese Academy of Sciences Key Laboratory of Electronic and Information Technology in Satellite Navigation, Ministry of Education

Beijing Key Laboratory of Embedded Real-Time Parallel Processing Technology

Key Laboratory of Intelligent Unmanned System Technology

Key Laboratory of Aperture Array and Space Application

Advanced Technology Research Institute, Beijing Institute of Technology

Yangtze Delta Region Academy of Beijing Institute of Technology

Innovative Equipment Research Institute of Beijing Institute of Technology in Sichuan Tianfu New Area

National Nature Science Foundation of China

Chinese Institute of Electronics

China Radar Industry Association

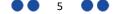
Beijing Institute of Electronics

Intelligent Transportation and Information Engineering Society of Chinese Institute of Electronics China Hi-Tech Industrialization Association Intelligent Information Processing Industrialization Branch

Chinese Institute of Command and Control China Instrument and Control Society

Media Supporters:

Science China Information Sciences Journal of Signal Processing Journal of Radars Modern Radar Radar Science and Technology





Committee

Honorary Chairs:

Prof. Bob Cryan, President of the Institution of Engineering and Technology, UK

Prof. Manqing Wu, Vice President of Chinese Academy of Engineering, China

Prof. Teng Long, President of Beijing Institute of Technology, China

General Chair:

Prof. Xiaopeng Yang, Beijing Institute of Technology, China

General Co-Chairs:

Prof. Cangsong Jin, The No. 23 Institute of the Second Academy of China Aerospace Science & Industry Corporation, China

Prof. Chengwei Zhang, The 38Th Research Institute of China Electronics Technology Group Corporation, China

Prof. Jianming Wang, The 14th Research Institute of China Electronics Technology Group Corporation, China

Prof. Qingjun Zhang, Institute of Remote Sensing Satellites, China Academy of Space Technology, China

Prof. Yu Wang, Aerospace Information Research Institute, Chinese Academy of Sciences, China Prof. Liang Chen, Beijing Institute of Technology, China

Technical Program Committee Chair:

Dr. Yuanhao Li, Beijing Institute of Technology, China

Technical Program Committee Co-Chairs:

Prof. Jiaguo Lu, The 38Th Research Institute of China Electronics Technology Group Corporation, China

Prof. Fei Meng, The No. 23 Institute of the Second Academy of China Aerospace Science & Industry Corporation, China

Prof. Pin Li, The 14th Research Institute of China Electronics Technology Group Corporation, China Prof. Mingming Bian, Institute of Remote Sensing Satellites, China Academy of Space Technology, China

Dr. Yanhua Wang, Beijing Institute of Technology, China

Technical Program Committee:

Prof. Xueru Bai, Xidian University, China

Dr. Zengdi Bao, Beijing Institute of Technology, China

Prof. Liheng Bian, Beijing Institute of Technology, China

Dr. Ling Chang, Universiteit Twent, Netherlands

Dr. Shaoqiang Chang, Beijing Institute of Technology, China

Prof. Lawrence Chen, McGill University, Canada

Prof. Yong Chen, The 38Th Research Institute of China Electronics Technology Group Corporation, China

Dr. Zhanye Chen, Chongqing University, China

Dr. Zhiyang Chen, Beijing Institute of Technology, China

Prof. Guolong Cui, University of Electronic Science and Technology of China, China

Dr. Kai Cui, Beijing Institute of Technology, China

Prof. Zegang Ding, Beijing Institute of Technology, China

Prof. Yuandan Dong, University of Electronic Science and Technology of China, China

Dr. Zehua Dong, Beijing Institute of Technology, China

6 0



Prof. Lan Du, Xidian University, China

Dr. Yanlei Du, Aerospace Information Research Institute, CAS, China

Prof. Mihai Dutcu, DLR, German

Dr. Huayu Fan, Beijing Institute of Technology, China

Prof. Zesong Fei, Beijing Institute of Technology, China

Dr. Weike Feng, Air force Engineering University, China

Dr. Jean-Michel Friedt, University of Franche Comte, France

Dr. Shisheng Guo, University of Electronic Science and Technology of China, China

Prof. Xiaolei Han, Institute of Remote Sensing Satellites, China Academy of Space Technology, China

Dr. Yuqi Han, Beijing Institute of Technology, China

Dr. Fengming Hu, Fudan University, China

Dr. Weidong Hu, Beijing Institute of Technology, China

Prof. Pingping Huang, Inner Mongolia University of Technology

Dr. Yan Huang, Southeast University, China

Dr. Zhongling Huang, Northwestern Polytechnical University, China

Prof. Tian Jin, National University of Defense Technology, China

Prof. Youngwook Kim, Sogang University, Korea

Prof. Ercan E. Kuruoglu, ISTI - CNR/ Tsinghua-Berkeley Shenzhen Institute, China

Dr. Lan Lan, Xidian University, China

Dr. Tian Lan, Beijing Institute of Technology, China

Prof. Dong Li, Chongqing University, China

Dr. Gen Li, Beijing Institute of Technology, China

Prof. Hai Li, Civil Aviation University of China, China

Dr. Han Li, Beijing Institute of Technology, China

Prof. Jianbing Li, National University of Defense Technology, China

Dr. Linghao Li, Beijing Institute of Technology, China

Dr. Tao Li, Land Satellite Remote Sensing Application Center, Ministry of Natural Resources, China

Dr. Weidong Li, Beijing Institute of Technology, China

Prof. Yachao Li, Xidian University, China

Prof. Yongsheng Li, National Institute of Natural Hazards, Ministry of Emergency Management of China, China

Prof. Zhongyu Li, University of Electronic Science and Technology of China, China

Dr. Zhennan Liang, Beijing Institute of Technology, China

Prof. Dan Liu, The No. 23 Institute of the Second Academy of China Aerospace Science & Industry Corporation, China

Dr. Feifeng Liu, Beijing Institute of Technology, China

Prof. Hai Liu, Guangzhou University, China

Dr. Jun Liu, University of Science and Technology of China, China

Dr. Yanyang Liu, Shanghai institute of satellite engineering, China

Dr. Carlos López-Martínez, Universitat Politècnica de Catalunya, Spain

Dr. Pingping Lu, Aerospace Information Research Institute, Chinese Academy of Sciences, China

Prof. Yilong Lu, Nanyang Technological University, Singapore

Dr. Linqing Luo, Lawrence Berkeley National Laboratory, USA

Prof. Ying Luo, Air Force Engineering University, China

Prof. Andrea Monti-Guarnieri, Politecnico di Milano, Italy

Dr. Yongfei Mao, Institute of Remote Sensing Satellites, China Academy of Space Technology, China

Dr. Danilo Orlando, Università degli Studi "Niccolò Cusano", Italy

Dr. Junhui Qian, Chongqing University, China

Dr. Xiaodong Qu, Beijing Institute of Technology, China

Prof. Yinghui Quan, Xidian University, China

Prof. Hanssen Ramon, Delft University of Technology, Netherlands

Prof. Piotr Samczynski, Warsaw University of Technology Institute of Electronic Systems, Poland

Dr. Hao Shi, Beijing Institute of Technology, China

Prof. Zhiguo Shi, Zhejiang University, China

7



Dr. Nan Su, Harbin Engineering University, China

Prof. Guangcai Sun, Xidian University, China

Dr. Zhichao Sun, University of Electronic Science and Technology of China, China

Prof. Weixian Tan, Inner Mongolia University of Technology, China

Prof. Haihong Tao, Xidian University, China

Prof. Jing Tian, Beijing Institute of Technology, China

Prof. Weiming Tian, Beijing Institute of Technology, China

Dr. Bin Wang, Beijing Institute of Technology, China

Dr. Jianping Wang, Delft University of Technology, Netherlands

Prof. Qingwang Wang, Kunming University of Technology, China

Dr. Rui Wang, Beijing Institute of Technology, China

Dr. Yan Wang, Beijing Institute of Technology, China

Dr. Yanhua Wang, Beijing Institute of Technology, China

Prof. Yong Wang, Harbin Institute of Technology, China

Dr. Yupei Wang, Beijing Institute of Technology, China

Dr. Zhen Wang, Beijing Institute of Technology, China

Dr. Yangkai Wei, Beijing Institute of Technology, China

Dr. Cai Wen, Northwest University, China

Prof. Junjie Wu, University of Electronic Science and Technology of China, China

Dr. Congan Xu, Naval Aviation University, China

Dr. Gang Xu, Southeast University, China

Prof. Shuwen Xu, Xidian University, China

Dr. Jian Xue, Xi'an University of Posts & Telecommunications, China

Prof. Jian Yang, Tsinghua University, China

Dr. Mengshi Yang, Yunnan University, China

Prof. Yuhao Yang, The 14th Research Institute of China Electronics Technology Group Corporation, China

Dr. Xiaolu Zeng, Beijing Institute of Technology, China

Prof. Fan Zhang, Beijing University of Chemical Technology, China

Prof. Lei Zhang, Sun Yat-sen University, China

Prof. Rui Zhang, Southwest Jiaotong University, China

Dr. Tianyi Zhang, Beijing Institute of Technology, China

Prof. Weifeng Zhang, Beijing Institute of Technology, China

Prof. Zhe Zhang, AIR, CAS, China

Prof. Jibin Zheng, Xidian University, China

Prof. Le Zheng, Beijing Institute of Technology, China

Dr. Rui Zhu, Beijing Institute of Technology, China

Award Committee Chair:

Prof. Cheng Hu, Beijing Institute of Technology, China

Award Committee Co-Chair:

Dr. Rui Wang, Beijing Institute of Technology, China

Publication Committee Chair:

Prof. Quanhua Liu, Beijing Institute of Technology, China

Publication Committee Co-Chair:

Ms. Kruna Vukmirovic, The Institution of Engineering and Technology, UK

International Advisory Committee Chairs:

Prof. Tao Zeng, Beijing Institute of Technology, China

Prof. Kai Han, Beijing Institute of Technology Chongqing Innovation Center, China

8 •



International Advisory Committee:

Prof. Maksim Bano, EOST/ITES, Strasbourg University, France

Dr. Andrea Buono, Università degli Studi di Napoli Parthenope, Italy

Prof. Jie Chen, Beihang Univeristity, China

Prof. Mihai Dutcu, DLR, German

Prof. Aly Fathy, University of Tennessee, USA

Prof. Dr. Markus Gardill, Brandenburg University of Technology Cottbus-Senftenberg, Germany

Prof. Stephen Hobbs, Cranfield University, UK

Prof. Wen Hong, Chinese Academy of Sciences, China

Prof. Defeng Huang, University of Western Australia, Australia

Dr. Julien Le Kernec, University of Glasgow, France

Prof. Ercan Engin Kuruoglu, Tsinghua-Berkeley Shenzhen Institute, China

Prof. Gang Li, Tsinghua University, China

Prof. Zhenhong Li, Chang'an University, China

Prof. Yilong Lu, Nanyang Technological University, Singapore

Prof. Andrea Monti-Guarnieri, Politecnico di Milano, Italy

Prof. Roberto Orosei, Istituto Nazionale di Astrofisica/ Università di Bologna, Italy

Prof. Hanssen Ramon, Delft University of Technology, Netherlands

Prof. Motoyuki Sato, Tohoku University, Japan

Dr. Ziqiang Tong, NXP Semiconductors, Germany

Prof. Feng Xu, Fudan Univeristy, China

Organizing Committee Chair:

Dr. Xichao Dong, Beijing Institute of Technology, China

Organizing Committee Co-Chairs:

Mr. Paulo Lopes, IET China, Portugal

Prof. Liang Li, Aerospace Information Research Institute, Chinese Academy of Sciences, China

Dr. Zheng Lu, Institute of Remote Sensing Satellites, China Academy of Space Technology, China

Dr. Yunkai Deng, Beijing Institute of Technology, China

Organizing Committee:

Mrs. Chu Deng, Beijing Institute of Technology, China

Mrs. Jingxin Fu, Beijing Institute of Technology, China

Mrs. Feifei Han, Beijing Institute of Technology, China

Mrs. Dandan Liu, Beijing Institute of Technology, China

Mrs. Tingting Liu, IET China, China

Prof. Dewu Wang, The No. 23 Institute of the Second Academy of China Aerospace Science & Industry Corporation, China

Mrs. Yizhi Wang, Beijing Institute of Technology, China

Mrs. Fang Wei, Beijing Institute of Technology, China

Prof. Jianming Xia, The 38Th Research Institute of China Electronics Technology Group Corporation,

Prof. Linghao Xia, The 14th Research Institute of China Electronics Technology Group Corporation, China

Mrs. Mingdi Xie, Beijing Institute of Technology, China

Mr. Liyang Zhang, Beijing Institute of Technology, China

Mrs. Xinyin Zhang, Beijing Institute of Technology Chongqing Innovation Center, China

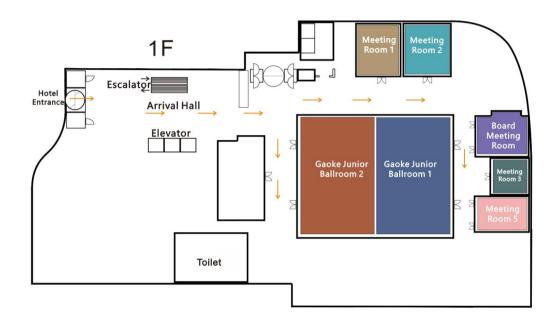
Dr. Shichao Zhong, Beijing Institute of Technology, China

Prof. Yiming Zhou, Institute of Remote Sensing Satellites, China Academy of Space Technology, China

9 •

Layout of Conference Venue

1st Floor:



Hotel Lobby/酒店大堂: 1st Floor of Hotel

Gaoke Junior Ballroon1/高科宴会厅 1: 1st Floor of Hotel

Gaoke Junior Ballroon2/高科宴会厅 2: 1st Floor of Hotel

Meeting Rooml/金星会议室: 1st Floor of Hotel

Meeting Room2/麒麟会议室: 1st Floor of Hotel

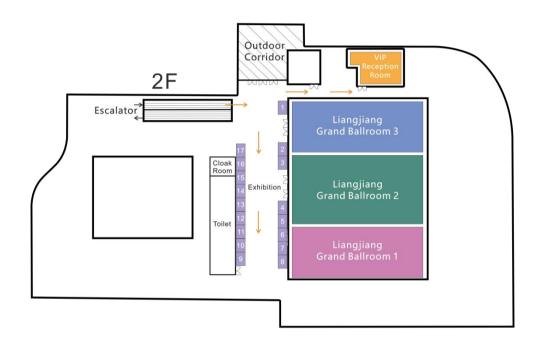
Meeting Room3/星汇会议室: 1st Floor of Hotel

Meeting Room5/海王会议室: 1st Floor of Hotel

Function Room Foyer/一层走廊: 1st Floor of Hotel



2nd Floor:



Liangjiang Grand Ballroom1/两江大宴会厅 1: 2nd Floor of Hotel Liangjiang Grand Ballroom2/两江大宴会厅 2: 2nd Floor of Hotel Liangjiang Grand Ballroom3/两江大宴会厅 3: 2nd Floor of Hotel VIP Reception Room/贵宾接待厅: 2nd Floor of Hotel

Banquet Foyer /二层走廊: 2nd Floor of Hotel Kitchen Craft/厨艺西餐厅: 32th Floor of Hotel PANA/帕娜风味餐厅: 33th Floor of Hotel

Schedule at a Glance

Date	Time		Content				
December 3	08:00-22:00		Registration	Hotel Lobby			
Sunday	17:30		Dinner	PANA (33F)			
Date	Time		Content	Place			
	08: 30-12: 30		Registration	Hotel Lobby			
	08: 30-09: 00		Opening Ceremony				
	09: 00-09: 30	Keynote Speech 1	Prof. Ramon Hanssen, QA/QC for Satellite Radar Interferometry: A New Perspective				
	09: 30-10: 00	Keynote Speech 2	Prof. Roberto Orosei, Seeing the Invisible: Radar Experiments in Space Missions for the Exploration of the Solar System	Liangjiang Grand Ballroom			
	10: 00-10: 30	Keynote Speech 3	Prof. Dan Liu, Research on Radar Detection Technology of Astronomical Objects				
	10: 30-11: 00		Tea Break	Banquet Foyer			
December 4 Monday	11: 00-11: 30	Keynote Speech 4	Prof. Xiaopeng Yang, Penetrating Detection and Information Perception for Urban Buildings	Liangjiang			
	11: 30-12: 00	Keynote Speech 5	Grand Ballroom				
	12: 00-13: 30		Lunch	Gaoke Junior Ballroom(1F) / Kitchen Craft (32F)			
		Oral Session 1	Machine Learning and Optimization for Radar Signal Processing	Liangjiang Grand Ballroom 3			
	13: 30-15: 30	Oral Session 2	Microwave Remote Sensing of Marine Target Monitoring	VIP Reception Room			
	15. 30-15: 30	Oral Session 3	Radar Target Detection and Recognition in the Era of AI	Meeting Room 1			
		Oral Session 4	Radar Imaging Jamming and Anti-Jamming Technology	Meeting Room 2			



		Oral Session 5	Ground Penetrating Radar	Meeting Room 3	
		Oral Session 6	Automotive Radar	Meeting Room 5	
	15: 30-16: 00		Tea Break	Banquet Foyer	
		Poster Session 1	Radar Signal and Data Processing		
	15: 30-16: 30	Poster Session 2	SAR and ISAR	Liangjiang Grand	
	13. 30-10. 30	Poster Session 3	Emerging Technology	Ballroom1+2	
		Poster Session 4	Target and Environment Characteristics		
		Oral Session 7	Clutter Suppression/Classification and Target Detection for Complex Scenarios	Liangjiang Grand Ballroom3	
	16: 30-18: 30	Oral Session 8	Advances in Multi-temporal InSAR Algorithms and Applications for the Urban Environment	VIP Reception Room	
		Oral Session 9	Electromagnetic Scattering Theory and Applications of Polarimetric Radar Remote Sensing	Meeting Room 1	
		Oral Session 10	Passive Radar Technology	Meeting Room 2	
		Oral Session 11	Weather Radar and its Application	Meeting Room 3	
		Oral Session 12	Planetary Radar	Meeting Room 5	
	18:30-19:30		Dinner	Kitchen Craft (32F) / PANA (33F)	
		Tutorial 1	Prof. Andrea Monti-Guarnieri, From LEO to GEO: Options for SAR Remote Sensing with Short Revisit	Meeting Room1	
	19: 30-22: 00	Tutorial 2	Prof. Maksim BANO, EM Waves and GPR Method, Processing and 1D Modeling	Meeting Room 2	
		Tutorial 3	Prof. Andrea Buono, Synthetic Aperture Radar Fundamentals and Advanced Technologies	Meeting Room 5	
	08: 00 - 18: 00		Exhibition Time	Banquet Foyer	

Date	Time		Content	
		Oral Session 13	Advanced ISAR Signal Processing and Information Acquisition	Liangjiang Grand Ballroom3
		Oral Session 14	Exploiting Diversities in Array Radar Signal Processing	Gaoke Junior Ballroom 1
	08: 00 - 10: 00	Oral Session 15	Intelligent and Real-time Understanding and Processing for Earth-Observation Remote Sensing Tasks	Meeting Room 1
		Oral Session 16	MIMO Radars: Systems and Signal Processing	Meeting Room 2
		Oral Session 17	Intelligent Optical Signal Processing	Meeting Room 3
		Oral Session 18	Advanced Radar Target Tracking and Recognition Algorithm	Meeting Room 5
	10: 00 - 10: 15		Tea Break	Banquet Foyer
December 5	10: 15 - 12: 15	Oral Session 19 Spaceborne SAR System and Signal Processing		Liangjiang Grand Ballroom 3
Tuesday		Oral Session 20	Surface Deformation Monitoring Systems and Signal Processing	VIP Reception Room
		Oral Session 21	Advanced SAR Imaging and Target Recognition Using Intelligent Technology	Meeting Room 1
		Oral Session 22	LuTan-1: Processing and Applications	Meeting Room 2
		Oral Session 23	Through the Medium Sensing and Applications	Meeting Room 3
		Oral Session 24	Integrated Sensing and Communication	Meeting Room 5
	12: 15 - 13: 00		Lunch	Kitchen Craft (32F) / PANA (33F)
		Oral Session 25	Aerial Migration Observation Technologies and Applications	VIP Reception Room
	13: 00-15: 00	Oral Session 26	Radar Imaging, Processing and Image Interpretation with Knowledge Guided Deep Learning Approaches	Gaoke Junior Ballroon 1
		Oral Session 27	Bistatic/Multitatic Synthetic Aperture Radar	Meeting Room 1
		Oral Session 28	Advanced Radar Application: Geohazard Monitoring Technology	Meeting Room 2



	Oral Session 29	From LEO SAR to GEO SAR: System and Application	Meeting Room 3	
	Oral Session 30	Antenna and RF Component	Meeting Room 5	
15: 00-15: 30		Tea Break	Banquet Foyer	
	Poster Session 5	Radar Systems		
15: 00-16: 00	Poster Session 6	Advanced Signal Processing Algorithms	Gaoke Junior Ballroom 2	
Poster Session 7		Advanced Radar Application		
	Keynote Speech 6	Prof. Jiaguo Lu, Key Technologies, Equipment, and Applications of Spaceborne Wide Area Reconnaissance and Surveillance Radar		
16: 00-18: 00	Keynote Speech 7	Prof. Ercan Engin KURUOGLU, Levy-Stable Distribution Based Models for Speckle on Remote Sensing Images	Liangjiang	
10. 00-10. 00	Keynote Speech 8	Prof. Motoyuki Sato, The Role of Radar Technology for Disaster Mitigation	Grand Ballroom	
	Keynote Speech 9	Assoc. Prof. Yuanhao Li, Multi-scale Deformation Measurement by Radars for Geological Disaster Sensing		
19: 00		Liangjiang Grand Ballroom		
08: 00 - 18: 00		Banquet Foyer		

Oral Sessions Schedule at a Glance

		13: 30 -	- 15: 30, Dec	ember 4		
Sessions	Session 1	Session 2	Session 3	Session 4	Session 5	Session 6
Place&Time	Liangjiang Grand Ballroom 3	VIP Reception Room	Meeting Room 1	Meeting Room 2	Meeting Room 3	Meeting Room 5
13: 30	A0354	Zongxu Pan	Siwei Chen	Jiadong Wang	Deshan Feng	Yilong Lu
13: 45	B0548	Xue Jiang	Lei Zuo	Shuyuan Yang	Xuan Feng	C0817
14: 00	C0597	Lamei Zhang	C0092	Daiyin Zhu	C0353	A609
14: 15	C0718	C0989	C0107	Yulin Huang	C0385	C0026
14: 30	C0720	C0990	C0202	Pingping Lu	C0603	C0490
14: 45	C0745	E0503	C0251	C0477	G195	C0598
15: 00	D650	E0877	C0428	C0483	G824	C0706
15: 15	E0546	F0268	Xiaolong Chen	D0916		C0924
		16: 30 -	- 18: 30, Dec	ember 4		
Sessions	Session 7	Session 8	Session 9	Session 10	Session 11	Session 12
Place&Time	Liangjiang Grand Ballroom 3	VIP Reception Room	Meeting Room 1	Meeting Room 2	Meeting Room 3	Meeting Room 5
16: 30	Yong Yang	Jicang Wu	D0627	Shuanggen Jin	Kun Zhao	Roberto Orosei
16: 45	Yongchan Gao	Mi Jiang	D0773	Jean-Michel Friedt	Songhua Wu	Jinhai Zhang
17: 00	Weijian Liu	Yuxiao Qin	A0782	XianRong Wan	Jinming Ge	Yan Su
17: 15	Jian Xue	A0601	D0097	Jun Wang	Weidong Hu	Yi Xu
17: 30	C0047	A0637	D0523	Lu Sun	Jianbing Li	Chunyu Ding
17: 45	C0070	A0960	D0535	Jian Gong	Hai Li	C0977
18: 00	C0294	D0805	E0779	A0812	Xichao Dong	G611
18: 15	C0401	D0847	E0922	C0389	Qiangyu Zeng	G772



		8: 00 -	10: 00, Dece	ember 5		
Sessions	Session 13	Session 14	Session 15	Session 16	Session 17	Session 18
Place&Time	Liangjiang Grand Ballroom 3	Gaoke Junior Ballroom 1	Meeting Room 1	Meeting Room 2	Meeting Room 3	Meeting Room 5
8: 00	Yong Wang	Lei Huang	Feng Xu	A0238	Yitang Dai	Wei Yi
8: 15	Xueru Bai	Guolong Cui	Gui Gao	A0630	Bin Wang	Jibin Zheng
8: 30	Shuanghui Zhang	Zhiguo Shi	Zenghui Zhang	A0767	C0228	D0338
8: 45	Lei Liu	Junli Liang	Shuang Wang	A0967	C0347	C0384
9: 00	C0665	Bo Tang	C0130	B0716	C0914	C0440
9: 15	D0728	Lan Lan	C0361	C0612	D0459	C0599
9: 30	D0778	A0479	C0448	C0894	F0078	C0729
9: 45	D906	C0274	C0981		F0160	C0984
		10: 15 –	12: 15, Dec	ember 5		
Sessions	Session 19	Session 20	Session 21	Session 22	Session 23	Session 24
Place&Time	Liangjiang Grand Ballroom 3	VIP Reception Room	Meeting Room 1	Meeting Room 2	Meeting Room 3	Meeting Room 5
10: 15	Yong Wang	Qilei Zhang	Zhiqi Gao	G669	Buge Liang	C0158
10: 30	Jie Chen	D0212	Wensheng Chang	D0910	Guolong Cui	C0375
10: 45	Hui Bi	A802	Zhen Dong	D0987	Xiaolu Zeng	F0190
11: 00	Bing Han	C0810	Xiangguang Leng	A0657	A0103	F0288
11: 15	Yan Wang	D0257	C0019	C0878	C0498	F0469
11: 30	Junjun Yin	D0398	C0108	D0829	C0664	F0639
11: 45	Lei Liu	F0838	C0431	D0947	G866	F0913
12: 00	Aifang Liu	D0252	D0644	G064	G879	



		13: 00 -	– 15: 00, Dec	cember 5		
Sessions	Session 25	Session 26	Session 27	Session 28	Session 29	Session 30
Place&Time	VIP Reception Room	Gaoke Junior Ballroom 1	Meeting Room 1	Meeting Room 2	Meeting Room 3	Meeting Room 5
13: 00	C0081	Zai Yang	D151	Weixian Tan	F0021	B0935
13: 15	C0488	Lan Du	D0833	Rui Zhang	A0804	B0900
13: 30	C0502	Xiaolan Qiu	A0290	Weiming Tian	D0925	B0110
13: 45	G066	Xian Sun	A0777	A0372	C0005	A0012
14: 00	G229	Julien Le Kernec	C0297	A0744	D0207	B0131
14: 15	G331	C0456	D0362	D0822	D0696	B0239
14: 30	G360	E0690	D0421	G457	F797	B0370
14: 45	G495	D0366		G480		B0521



Poster Sessions Schedule at a Glance

Time	: 15: 30 -	16: 30, De	ecember 4	, 2023	Place	: Liangjia	ing Grand	l Ballroor	n 1+2
		Sessio	n 1: Rad	ar Signa	l and Da	ta Proce	ssing		
C0003	C0018	C0029	C0033	C0036	C0053	C0056	C0080	C0087	C0096
C0105	C0123	C0134	C0137	C0138	C0139	C0140	C0145	C0146	C0147
C0163	C0166	C0167	C0172	C0191	C0196	C0197	C0208	C0209	C0210
C0211	C0219	C0224	C0225	C0236	C0246	C0254	C0255	C0265	C0271
C0272	C0277	C0282	C0300	C0309	C0318	C0319	C0323	C0327	C0337
C0342	C0346	C0368	C0369	C0371	C0376	C0382	C0392	C0396	C0405
C0426	C0429	C0433	C0451	C0452	C0458	C0464	C0466	C0467	C0500
C0509	C0510	C0524	C0525	C0528	C0534	C0540	C0542	C0544	C0551
C0555	C0561	C0563	C0569	C0583	C0587	C0594	C0595	C0600	C0614
C0617	C0628	C0636	C0649	C0651	C0658	C0659	C0662	C0671	C0688
C0689	C0719	C0725	C0733	C0735	C0736	C0737	C0754	C0756	C0765
C0770	C0774	C0780	C0781	C0784	C0791	C0818	C0834	C0841	C0843
C0848	C0856	C0864	C0867	C0870	C0875	C0911	C0915	C0921	C0954
C0962	C0980	C0993							
			Ses	sion 2: SA	AR and IS	AR			
D0009	D0011	D0013	D0037	D0055	D0091	D0094	D0109	D0122	D014
D0142	D0143	D0150	D0156	D0165	D0199	D020	D0218	D0249	D025
D0266	D0305	D0311	D0313	D0314	D0315	D0324	D0325	D0326	D0341
D0352	D0393	D0397	D0400	D0406	D0411	D0423	D043	D0430	D0441
D0449	D0453	D0455	D0460	D0461	D0491	D0496	D0504	D0507	D0508
D0537	D0567	D0568	D0570	D0571	D0582	D0585	D0588	D0590	D0593
D0626	D0634	D0640	D0643	D0648	D0668	D0674	D0680	D0691	D0693
D0708	D0709	D0711	D0717	D0721	D0727	D0731	D0732	D0734	D0739
D0740	D0748	D0760	D0763	D0769	D0775	D0789	D0790	D0803	D0806
D0808	D0809	D0816	D0819	D0831	D0850	D0855	D0860	D0862	D0892
D0897	D0898	D0899	D0901	D0905	D0909	D0926	D0927	D0928	D0929
D0936	D0949	D0974	D0988	D0994	D0998	D216	D269	D275	D312
D322	D348	D378	D432	D434	D450	D468	D474	D517	D574
D654	D667	D699	D835	D963					



			Session	3: Emerg	ging Tech	nology			
C0008	C0079	C0088	C0095	C0200	C0241	C0278	C0303	C0306	C0330
C0334	C0335	C0358	C0409	C0439	C0445	C0481	C0493	C0514	C0527
C0536	C0552	C0584	C0635	C0695	C0814	C0826	C0828	C0853	C0934
C0951	C0991	F0030	F0061	F0240	F0299	F0304	F0359	F0388	F0425
F0470	F0485	F0520	F0532	F0550	F0557	F0652	F0653	F0684	F0703
F0741	F0794	F0811	F0830	F0869	F0883	F0917	F0992		
		Session	4: Targe	t and Env	ironment	Characte	eristics		
C0016	C0024	C0051	C0052	C0090	C0148	C0250	C0267	C0351	C0436
C0484	C0501	C0511	C0512	C0533	C0591	C0596	C0610	C0625	C0629
C0633	C0645	C0655	C0738	C0757	C0821	C0823	C0825	C0836	C0839
C0846	C0863	C0874	C0882	C0885	C0955	E0028	E0046	E0054	E0059
E0135	E0149	E0155	E0157	E0162	E0273	E0415	E0422	E0438	E0547
E0573	E0592	E0606	E0679	E0705	E0768	E0854	E0907	E0932	E0979
E0997									



T	ime: 15: 0	00 - 16: 00	, Decemb	er 5, 2023	Pl	ace: Gaol	ke Junior	Ballroom	2
			Ses	sion 5: Ra	dar Syste	ems			
A0039	A0067	A0101	A0102	A0121	A0124	A0192	A0198	A0205	A0223
A0231	A0253	A0259	A0285	A0333	A0363	A0364	A0365	A0373	A0377
A0408	A0412	A0437	A0443	A0478	A0505	A0515	A0518	A0519	A0543
A0607	A0663	A0678	A069	A0715	A0746	A0751	A0783	A0792	A0815
A0842	A0881	A0886	A0888	A0889	A0933	A0950	A0956	A0964	A0969
A0973	A0975	A0986	A0995	A206	A893	A959	C0010	C0041	C0060
C0153	C0164	C0201	C0263	C0292	C0295	C0308	C0402	C0442	C0472
C0487	C0497	C0516	C0566	C0613	C0615	C0632	C0698	C0726	C0786
C0798	C0813	C0849							
		Sessio	n 6: Adva	nced Sign	al Proces	sing Algo	rithms		
C0001	C0002	C0031	C0040	C0044	C0045	C0058	C0082	C0161	C0193
C0194	C0248	C0296	C0301	C0317	C0321	C0336	C0343	C0344	C0356
C0374	C0387	C0391	C0424	C0427	C0462	C0471	C0506	C0513	C0529
C0531	C0549	C0553	C0556	C0558	C0562	C0572	C0586	C0616	C0624
C0631	C0673	C0682	C0683	C0685	C0686	C0687	C0704	C0723	C0749
C0755	C0761	C0801	C0844	C0852	C0859	C0873	C0887	C0896	C0930
C0953	C0966	C0970	C0985	C1000					
		5	Session 7:	Advanced	Radar A	pplication	n		
B0136	B0203	B0243	B0256	B0287	B0339	B0340	B0383	B0454	B0482
B0538	B0605	B0799	B0871	B795	B820	C0038	C0062	C0084	C0100
C0141	C0189	C0217	C0345	C0390	C0395	C0545	C0589	C0724	C0851
C0923	C0982	G015	G027	G106	G125	G235	G264	G307	G310
G320	G329	G355	G367	G379	G399	G414	G420	G475	G476
G489	G499	G559	G564	G565	G670	G681	G722	G742	G750
G758	G762	G764	G800	G880	G895	G919	G920	G931	G958
G968	G996	B057	D0006						



Keynote Speeches

Title: QA/QC for Satellite Radar Interferometry: A New Perspective

Speaker: Prof. Ramon Hanssen

Time: 09: 00-09: 30, December 4, 2023 Place: Liangjiang Grand Ballroom

Abstract: While satellite missions, data services, data availability, and technical innovations continue to thrive, the field of InSAR faces significant challenges in quality assurance and quality control (QA/QC). In fact, there Is currently no consensus on how to assess and control the quality, reliability, and consistency of InSAR information products (IIPs). The terminology of robustness, reproducibility, reliability, and integrity must be introduced to the field of InSAR, though they remain poorly defined at present. This report is on the concept of Quality Assurance and Quality Control (QA/QC) for both "application-agnostic" InSAR information products, or double-A and "advanced application-aligned products," or triple-A InSAR information products. We will delve into the critical aspect of parameterization choices and scrutinize the prevailing trend of delivering map-based products. In addition to the traditional quality metrics like coherence, we will introduce innovative concepts such as loss-of-lock, robustness, reliability, and integrity. Furthermore, we will demonstrate a remarkable capability: the potential to derive three-dimensional displacement estimates from just two satellite-viewing geometries. This underlines the versatility and depth of information that can be gleaned from InSAR data, broadening its utility beyond conventional expectations.



Biography: Ramon Hanssen (MSc 1993; PhD 2001, cum laude) is Antoni van Leeuwenhoek professor in Geodesy and Earth Observation at Delft University of Technology. His work centres around fundamental and applied problems in geodesy and satellite earth observation. In particular, he pioneered the geodetic use of synthetic aperture radar interferometry, as a high-precision technique to measure deformations of the earth's surface. His expertise domain should be placed in between the fields of electrical engineering and signal processing on one side, and geophysical applications on the other. The geodetic approach implies a focus on parameter estimation problems, quality control and error propagation, and testing theory. His interest ranges from deformation signals on wide scales, e.g., related to global

warming, sea level variability and subsidence, to fine scales, such as the deformation of critical civil infrastructure. He did pioneering work on atmospheric water vapor mapping using radar interferometry, published in Science in 1999. In 2003 he received the Bomford Prize from the International Association of Geodesy. In 2007, he was nominated for an Antoni van Leeuwenhoek-chair. He is author of two patents, and his monograph on radar interferometry is highly cited in the domain, with nearly 3800 citations in 2023. In 2007 he founded a spin-off company, now known as SkyGeo, for the operational geodetic monitoring of assets. Since 2012, he is visiting professor at Wuhan University, China. With 450+ publications and more than 10.000 citations Hanssen is a leading expert in his domain.



Title: Seeing the Invisible: Radar Experiments in Space Missions for the Exploration of the

Solar System

Speaker: Prof. Roberto Orosei

Time: 09: 30-10: 00, December 4, 2023 Place: Liangjiang Grand Ballroom

Abstract: Electromagnetic waves in the radio and microwave frequency bands can propagate through media that are opaque to visible and infrared light. The very low natural emission at these frequencies makes it also possible to use active sensors illuminating Solar System bodies hundreds or thousands of kilometers away, and to receive echoes carrying information on their topography, morphology, structure and composition. Radar sensors have thus been flown on deep space missions since the seventies of the last century, first to the Moon, then to Venus, Mars, the Saturnian system and to the nucleus of a comet. On the Moon, radar sounders operating at MHz frequencies penetrated below the surface and mapped the thickness of lunar Maria, while polarized SAR experiments studied the interior of permanently-shadowed craters near the poles searching for ground ice. An imaging radar and altimeter mapped the topography of Venus, shrouded in perennial clouds, and yielded the first views of its surface morphology. On Mars, both orbiting and rover-mounted ground penetrating radars provided unique insight on the thickness and composition of polar caps, on the presence of ground ice at low latitudes, and on the stratigraphy of lava flows and volcanic ash deposits. A multi-mode radar was used to study the surface geology and hydrology of perennially haze-shrouded Titan, Saturn's largest moon and the only satellite in the Solar System possessing an atmosphere. A tomographic radar was landed on the nucleus of comet 67P/Churyumov-Gerasimenko, providing information on its density and composition. Interpretation of data from planetary radars required the development of new analysis methods and the use of electromagnetic propagation simulations, as ground truth for data calibration and validation is not available. As this new methodology is developing, radar sounders are on their way to study the interior of the Galilean moons of Jupiter, and more experiments of this type are envisioned for the continuing study of planets, satellites and asteroids. Radar experiments are thus expected to continue to be part of the scientific payload of future missions for the exploration of Solar System objects in the foreseeable future.



Biography: Roberto Orosei was born in Reggio Emilia, Italy. He studied at the University of Bologna and received a Ph.D. degree from the University of Rome "La Sapienza". After spending two years as a Research Fellow at the European Space Research and Technology Centre in Noordwijk, the Netherlands, he moved to the Institute for Space Astrophysics in Rome, where he participated in the design and realization of instruments for solar system exploration missions. He is a science team member of space experiments for the Rosetta and Jupiter Icy Moons Explorer missions of the European Space Agency, and for NASA's Cassini, Mars Reconnaissance Orbiter, Dawn and Juno probes. He is the principal investigator of the MARSIS radar on board ESA's Mars Express spacecraft, which provided evidence of the presence of liquid water beneath the

South polar cap of Mars. He currently works at the Institute for Radioastronomy in Bologna and teaches a course of astrobiology at the University of Bologna.



Title: Research on Radar Detection Technology of Astronomical Objects

Speaker: Prof. Dan Liu

Time: 10: 00-10: 30, December 4, 2023 Place: Liangjiang Grand Ballroom

Abstract: Optical detection is the most common way to observe astronomical objects, while radar detection can directly obtain distance and velocity information of the objects as beneficial supplement to optical detection. Especially, with the development of radar technology, the detection sensitivity is becoming higher and higher, thus make it possible to actively detect astronomical objects with radar within the solar system. By analyzing the electromagnetic characteristics and motion attitude modulation laws of the astronomical objects within the detection spectrum of radar, this article describes the information features that can be obtained in astronomical object detection activities with radar, as well as some difficulties in such detection, and provides some possible development ideas.



Biography: Chief domain expert of Institute No.23 of the Second Academy of China Aerospace Science and Industry Corporation Limited (CASIC), professor, doctoral supervisor, fellow of the Chinese Institute of Electronics (CIE), chief designer of multiple radar products, beneficiary of the State Council Special Allowance, winner of the "National March 8th Red-banner Individual", the "China Youth Science and Technology Award", the "China Space Foundation Award", etc.



Title: Penetrating Detection and Information Perception for Urban Buildings

Speaker: Prof. Xiaopeng Yang

Time: 11: 00-11: 30, December 4, 2023 Place: Liangjiang Grand Ballroom

Abstract: With the development of urbanization and human activities, the urban building environment is becoming more and more complex. The target detection and information perception of urban building sheltered space is important for civil and other applications. The traditional methods for detection and localization of targets cannot work effectively because of the obstruction and the fading and multiple paths caused by the buildings. Therefore, the ultra-wideband through-the-wall radar is utilized for the penetrating detection and information perception of urban building. In this talk, the building structure reconstruction, the indoor target imaging and the human behavior recognition are mainly investigated and discussed. Firstly, the building structure is reconstructed by the joint estimation of wall and corners based on the attribute scattering center model with semantics constraints. In addition, the generative adversarial networks are explored to improve the resolution of target image by the fusion of image information from radar and camera. Finally, a lightweight multi-scale neural network is designed to extract macro and micro-Doppler features for indoor human activity recognition. These works will improve the performance of target detection and information perception of urban buildings, which will provide technical and information supports for the development, construction and security of city.



Biography: Xiaopeng Yang is currently a full Professor with the School of Information and Electronics, Beijing Institute of Technology (BIT), China. He is a fellow of Chinese Institute of Electronics (CIE), and senior member of IEEE. He received B.E. and M.E. degrees from Xidian University, and Ph.D. degree from Tohoku University. He was a Post-Doctoral Research Fellow with Tohoku University, Japan and a Research Associate with Syracuse University, USA, from 2007to 2010. Since 2010, he has been working with BIT. His current research interests include radar signal processing, through-the-wall radar and ground penetrating radar. He has published more than 60 Journal papers and 100 Conference papers, granted 18 Chinese patents, and more than 10 invited talks in academic conferences. He is the BOG of IEEE AESS, member of IEEE AESS Radar System Panels, BOG of

Chinese Radar Industry Association, the deputy director of CIE Radar society, the General Chair of IET International Radar Conference 2020 and 2023, and TPC Chair of IEEE ICSIDP 2019. He has been awarded the outstanding scientific researcher of CIE, Journal paper award in Chinese Electronics, paper awards of IEEE and IET International Conference and National Radar Conference, etc.



Title: Neural Networks in Automotive Radar Signal Processing

Speaker: Prof. Dr. Markus Gardill Time: 11: 30-12: 00, December 4, 2023 Place: Liangjiang Grand Ballroom

Abstract: The high-volume automotive market, focusing on advanced driver assistance systems and highly automated driving applications, pushed the development of, fully int, egrated and intelligent radar systems over the last decade. The current development of sensor hardware can be interpreted as a gradual evolution from previous generations, focusing, e.g., on advanced fully int, egrated ra, dar system, s on a chi, p, the applic, ation of waveguide antennas, netwo, rked radar sensors, and, an increased level of waveform flexibility. However, with the recent advances in machine learning, particularly neural networks, and deep learning, revolutionary concepts are proposed for automotive radar signal processing. Ranging from interference detection and mitigation applied to the raw data at the very beginning of the signal processing chain, over intermediate processing steps such as detection, direction-of-arrival estimation, and r, adar image enhancement, up to high-level processing such as object classification and semantic segmentation of the environment, neural networks show impressive performance when applied in automotive radar. In this talk, , the key concepts of applying neural networks throughout the whole signal-processing chain of automotive radar systems are reviewed and state-of-the-art ideas are discussed.



Biography: Markus Gardill is a professor and head of the Chair of Electronic Systems and Sensors and the Brandenburg University of Technology Cottbus—Senftenberg, Germany.He received the Dipl.-Ing. and Dr.-Ing. degree in systems of information and multimedia technology/electrical engineering from the Friedrich-Alexander-University Erlangen-Nürnberg, Germany, in 2010 and 2015, respectively, where he was a research assistant, teaching fellow, and later head of the team for radio communication technology.Between 2015 and 2020 he was R&D engineer and research cluster owner for optical and imaging metrology systems at Robert Bosch GmbH and later joined InnoSenT GmbH.Here he was head of the group radar signal processing & tracking, developing together with his team new generations of automotive radar sensors for advanced driver

assistance systems and autonomous driving. From 2020 to 2021 he was associate professor for satellite communication systems at the Julius Maximilian University of Würzburg. His main research interest includes radar and communication systems, antenna (array) design, and signal processing algorithms. His particular interest is space-time processing, such as e.g., beamforming and direction-of-arrival estimation, together with cognitive and adaptive systems. Markus Gardill is a member of the IEEE Microwave Theory and Techniques Society (IEEE MTT-S). He served as co-chair of the IEEE MTT-S Technical Committee Digital Signal Processing (MTT-9), regularly acts as a reviewer and TPRC member for several journals and conferences, currently serves as co-chair of the Technical Committee on Aerospace Systems (MTT-29) and will serve as its chair from 2024 on. He was associate editor of the Transactions on Microwave Theory and Techniques from 2020-2022 and is co-chair of the IEEE Future Direction Initiative Low-Earth Orbit Satellite Systems (LEO SatS). He was a Distinguished Microwave Lecturer (DML) for the DML term 2018-2020 with a presentation on signal processing and system aspects of automotive radar systems.



Title: Key Technologies, Equipment, and Applications of Spaceborne Wide Area

Reconnaissance and Surveillance Radar

Speaker: Prof. Jiaguo Lu

Time:16: 00-16: 30, December 5, 2023 Place: Liangjiang Grand Ballroom

Abstract: Wide-area reconnaissance and surveillance radar is a key means for sea, air and land target reconnaissance and surveillance, ecology and disasters monitoring in all day time and all-weather conditions. Due to the complexity of target (landform, vegetation and time sensitivity property), environment (electromagnetic/clutter environment, platform resources) and radar system (beam/waveform singleness, analog/RF link lengthy), wide-area reconnaissance and surveillance radars face the challenges of "high efficiency, multifunctional" reconnaissance and surveillance tasks for diverse targets (point, line, surface, volume, time sensitive and masking), as well as the problem of "high-precision, quantitative" information interpretation and inversion of geophysical quantities in the era of big data. This talk analyzes and studies key technologies of SAR/MTI simultaneous multitasking and efficient operation, high-efficiency broadband active phased array system, and high-precision geophysical quantity interpretation and inversion; On the basis of analyzing the development of commercial SAR satellites in China, this talk focuses on the system composition and engineering development of the first commercial SAR satellite in China, "HISEA-1"; In order to fulfill major application requirement, enhance emergency response capabilities and social governance levels, and derive the entire application ecosystem, this talk will analyze the SAR data processing and SAR data services situation.



Biography: Jiaguo Lu, Researcher, has been long engaged in the field of wide-area reconnaissance and surveillance radar and guidance radar. He has served as the deputy general commander of the "Remote Sensing 33" satellite and the deputy general designer of electronics information system in space. He has taken charge of and completed more than 10 equipment research projects and engineering development, including active phased array systems for "Gaofen 10" satellite and "Remote Sensing 33" satellite, three-side array radar in space. He has been focusing on the two major aspects of polarization and frequency, proposed the "three matching" theoretical model and design method for active array systems, revealed the scattering characteristics of target multipolarity/circular polarization, and led a team breaking through the bottleneck technology for the next

generation of wide-area reconnaissance and surveillance radar and guidance radar. The images from the developed civil remote sensing satellite such as "Haisi-1" have been widely used at home and abroad, serving the "the Belt and Road Initiative" and global emergency monitoring, and he made important contributions to promoting high-resolution, multipolar, efficient and wide area reconnaissance and surveillance in the aerospace field. He has been granted a Second Prize of National Science and Technology Progress Award (ranking 1), five First Prize of ministerial level awards (ranking 1, 1, 1, 2, 4); He has published three monographs in Chinese and in English, 41 authorized invention patents (including 3 international patents), and more than 110 academic papers.



Title:Levy-stable Distribution Based Models for Speckle on Remote Sensing Images

Speaker: Prof. Ercan Engin KURUOGLU Time: 16: 30-17: 00, December 5, 2023 Place: Liangjiang Grand Ballroom

Abstract: Synthetic aperture radar is a powerful remote-sensing technology widely adopted for airborne or spaceborne geo-sensing and surveillance applications due to its significant advantages of high azimuthal resolution and weather-independent operation. A significant problem effecting performance in segmentation and feature or target detection in SAR images is the presence of speckle noise due to the remote sensing image generation mechanism. Although various statistical models have been proposed for speckle, the accurate characterization of heterogeneous SAR image data such as urban scenes remains an obstinate problem that awaits attention. Amongst the versatile statistical models established for SAR images, generalizing stable distribution to the complex isotropic scenario attracts attention due to theoretical justification of these models motivated by wave propagation dynamics and Gnedenko and Kolmogorov's generalization of the central limit theorem under the removal of finite variance assumption. Yet the lack of analytical representation for the model restricted its further development. We provide a derivation and proof justifying the use of the complex-isotropic models belonging to the Levy-stable family. We describe the existing generalized Rayleigh model which is now one of the state of the art models and present two new distributions which take care of scenarios with dominant reflectors and asymmetric reflections. For the purposes of parameter estimation, we extend the method of moments to beyond power moments into algebraic moments and propose closed form solutions. We believe that the potentials of the proposed models and estimation methods go beyond SAR imaging to ultrasound imaging and multipath fading in communications.



Biography: Ercan E. Kuruoğlu received MPhil and PhD degrees in information engineering from the University of Cambridge, United Kingdom, in 1995 and 1998, respectively. In 1998, he joined Xerox Research Center Europe, Cambridge. He was an ERCIM fellow in 2000 with INRIA-Sophia Antipolis, France. In 2002, he joined ISTI-CNR, Pisa, Italy where he became a Chief Scientist in 2020. Currently, he is a Full Professor at Tsinghua-Berkeley Shenzhen Institute since March 2022. He served as an Associate Editor for the IEEE Transactions on Signal Processing and IEEE Transactions on Image Processing. He was the Editor in Chief of Digital Signal Processing: A Review Journal between 2011-2021. He is currently co-Editor-in-Chief of Journal of the Franklin Institute, Data Science and

Signal Processing Section. He acted as a Technical co-Chair for EUSIPCO 2006 and a Tutorials co-Chair of ICASSP 2014. He is a member of the IEEE Technical Committees (TC) on Machine Learning for Signal Processing, on Signal Processing Theory and Methods, and on Image, Video and Multidimensional Signal Processing and EURASIP TACs on Machine Learning for Signal and Data Analytics. He is also member of the IEEE Data Collections and Challenges Committee. He was a member of IEEE Ethics Committee in 2011. He was a plenary speaker at DAC 2007, ISSPA 2010, IEEE SIU 2017, Entropy 2018, MIIS 2020 and tutorial speaker at IEEE ICSPCC 2012. He was an Alexander von Humboldt Experienced Research Fellow in the Max Planck Institute for Molecular Genetics in 2013-2015. His research interests are in the areas of statistical signal and image processing, Bayesian machine learning and information theory with applications in remote sensing, environmental sciences, telecommunications and computational biology.



Title: The Role of Radar Technology for Disaster Mitigation

Speaker: Prof. Motoyuki Sato

Time: 17: 00-17: 30, December 5, 2023 Place: Liangjiang Grand Ballroom

Abstract: Natural disasters can be caused by earthquake, heavy rain, and other reasons. Most of them are very hard to prevent or predict, however, we can make the effort to mitigate the disaster. Radar technology is one of the most useful and reliable tools for this sake. We have used GB-SAR (Ground Based SAR) for monitoring of the surface displacement at land slide areas, and it will be useful for observation of activities of volcano. Recently MIMO radar technology has been introduced and it has a good possibility to extend the ability of GB-SAR. Very fast data acquisition made it possible to measure 2D vibration of target objects, and it can be used for social infra structure monitoring. In this keynote speech, I will introduce some examples of radar technology which has been used for disaster mitigation.



IGARSS2011 Sendai-Vancouver.

Biography: Motoyuki Sato received the B.E., M.E degrees, and Dr. Eng. degree in information engineering from Tohoku University, Sendai, Japan, in 1980, 1982 and 1985, respectively. Since 1997 he has been a professor at Tohoku University until his retirement in 2023. He was a distinguished professor of Tohoku University 2007-2011, the director of Center for Northeast Asian Studies, Tohoku University 2009-2013. His current interests include transient electromagnetics and antennas, radar polarimetry, ground penetrating radar (GPR), borehole radar, electromagnetic induction sensing, GB-SAR and MIMO radar systems. He developed GPR sensors ALIS for humanitarian demining, and they are used in mine affected countries including Cambodia and Ukraine. He served the technical chair of GPR1996 in Sendai and the general chair of



Title: Multi-scale Deformation Measurement by Radars for Geological Disaster Sensing

Speaker: Assoc. Prof. Yuanhao Li, Beijing Institute of Technology

Time: 17: 30-18: 00, December 5, 2023 Place: Liangjiang Grand Ballroom

Abstract: Geological hazards such as earthquakes, landslides, and ground subsidence pose a serious threat to the safety of people's lives and properties in China. Deformation measurement is an important approach to achieving monitoring and early warning for geological hazards, which can help reduce the occurrence of disasters. Radars are the only sensors capable of achieving daylight-independent, all-weather surface deformation measurement. This speech focuses on multi-scale deformation measurement for geological disaster sensing using joint observation from multistatic spaceborne Synthetic Aperture Radar (SAR), Unmanned Aerial Vehicle based SAR, GNSS-based SAR, and ground-based Multi-Input-Multi-Output (MIMO) radar. The latest key technique progress made by the Beijing Institute of Technology in these radars, including imaging, error correction, three-dimensional deformation retrieval, radar instrument developments, etc. are presented. In particular, various applications of these radar systems in safety monitoring and disaster reduction of landslides around mines/dams/railways/power lines slopes, are discussed.



Biography: Yuanhao Li received the Ph.D. degree in Information and Communication Engineering from Beijing Institute of Technology (BIT), Beijing, China, in 2018. From 2016 to 2017, he worked as a visiting researcher with the Dipartimento di Elettronica e Informazione, Politecnico di Milano (PoliMi), Italy. In 2018, he became a post-doctoral researcher of the Department of Geoscience and Remote Sensing, Delft University of Technology (TU Delft), Delft, The Netherlands, where he was involved in the European Space Agency (ESA) 10th Earth Explore mission (The Harmony mission) and the ESA Alticubes altimeter constellation project. In 2021, he joined the School of Information and Electronics, BIT, currently he is an associate professor. His research interests include distributed spaceborne Synthetic Aperture Radar (SAR) systems, interferometric SAR technique, and radar altimeter

constellations. Dr. Li was a recipient of the Chinese Institute of Electronics Youth Conference Excellent Paper Award in 2014.



Tutorials

Title: From LEO to GEO: Options for SAR Remote Sensing with Short Revisit

Speaker: Prof. Andrea Monti-Guarnieri Time: 19: 30-22: 00, December 4, 2023

Place: Meeting Room 1

Abstract: The achievement of a short – ideally sub-daily revisit is one of the major goal of the future, as this would exploit at its best the day-and-night, full weather capabilities of SAR remote sensing. Constellations of small SAR sensors, mainly based on X-band SAR, in LEO orbit, are already available, and their number is progressively increasing increasing with time. It is expected that this would meet the demand for very high resolution product with fast refresh. However, such constellation would not be suited for imaging at medium to coarse resolution with sub-daily revisit over huge areas, that is needed for monitoring smooth fields, fastly evolving with time, like water-vapor, soil moisture, ground motion or flooding. Backcsatter maps and interferometric SAR products could play a relevant role in monitoring, and forecasting hazards connected with the water cycles and made much more intense by the temperature increase and climate changing. In the proposed speech, we will shortly overview two different concepts aimed at short revisit, but serving very different applications, with very different performance, but providing a marked cost-effective approach. The first is an along-track formation of CubeSATs SAR, where multiple sensors, at least three, combines together to achieve a single high resolution image with reasonable large swath. The second is a SAR placed in a geostationary orbit, capable of imaging huge swath with very short revisit, even hourly. In both cases, we discuss the concepts, the intended applications, the strength and the weakdness, comparing them with competitive systems.



Biography: Andrea Virgilio Monti-Guarnieri, M.Sc. cum laude (1988) in electronic engineering, IEEE-member, full professor within "Dipartimento di Elettronica, Informazione e Bioingegneria". He is co-founder of POLIMI inter-departmental laboratory GEO-LAB. He has been chairing courses on digital and statistical signal processing, telecommunications, and RADAR.He coauthored over 250 scientific publications, of which 83 international peer-reviewed publications. H index (Google): 37, citations 7200, 4 conference awards, and applications for five patents. He has been in scientific-technical committees of international workshops and symposia on Radar and Earth Observation: Fringe workshop, Living Planet Symposium,

PolinSAR, EUSAR, IEEE-IGARSS, IEEE-Radar conference, CEOS-SAR. He is co-founder of Polimi spin-off Aresys (2003), targeting SAR, Radar, and geophysics applications. In 2014-2018 he had been one member of the "Technical-scientific Committee "of the Italian Space Agency (ASI), nominated by the president. In 2015-2018 he had been an Italian alternate delegate member of GEO (Group on Earth Observations). His experience is focused on proposing applications, designing innovative SAR systems and solutions, particularly in spaceborne Synthetic Aperture Radar. He cooperates with ESA with activities and contracts: he has participated in the commissioning phases of ERS, ENVISAT, Sentinel1A and B, he has been a member of the Quality Working Group. He is currently member of ESA working group ESSEO, European Scientists on Spectrum for Earth Observation.He had been member of ESA Mission Advisory Group for the Hydroterra, candidate EE-10, and he is currently president of ASI MAG for the geostationary SAR mission.His current interests focus on Radar-based concepts, MIMO LEO SAR formations, Ground-Based Radar, satellite Radar for environmental monitoring, security and civil applications, and SAR for automotive.



Title: EM Waves and GPR Method; Processing, Topographic Migration and 1D Modeling

Speaker: Prof. Maksim BANO

Time: 19: 30-22: 00, December 4, 2023

Place: Meeting Room 2

Abstract: According to Maxwell's equations, a time-varying electric field (E) generates a time-varying magnetic field (H) and vice versa. Therefore an EM wave corresponds to a simultaneous propagation of the electric and magnetic field. The magnetic and electric fields of an EM wave are perpendicular to each other and the vector product E x H indicates the direction of propagation of the wave or the direction of the wave number vector (k). Light, for example, is an EM wave that has a propagation velocity c = 300 000 km/s (or 0.3 m/ns). EM waves can travel in a vacuum (free space), air, and solid objects, making them very useful for many technologies. The ground penetrating radar (GPR) method is a geophysical method, based on the propagation, reflection/diffraction of high frequency EM waves within the Earth. The frequencies used are on the range between 10 MHz and 2.5 GHz (wave length 1 = 10 m and 4 cm, for a velocity of V = 0.1 m/ns). The GPR method works for medium with low electrical conductivity s < 1 mS/m.GPR data processing is carried out with Radlab software written in MATLAB and developed in our laboratory. The sequence of the processing is as follows: Time-zero correction, DC (or running average over time) filter, amplification (AGC or Envelope), flat reflection (or running average over x) filter. After the last filter, we can also apply a frequency band-pass filter and continue the velocity analysis and finally topographic migration. Topographic migration is based on the Kirchhoff migration method and is necessary when the variation in topography is comparable to the depth of investigation. When the topography is almost flat, a classic migration method without topography works well. We show some processed GPR profiles (from Ecuador and Chad) obtained with a 250/500 MHz antenna. The dielectric constant (k = e/e0) for moist soils increases with increasing water content and lies in the range 6 to 30. This is because the dielectric constant of water (kw = 81) is much larger than that of dry soils (between 3 and 5). This implies a decrease in the propagation speed of GPR waves as humidity increases. Thus, by performing GPR measurements at different periods at the same location, we show an example of soil moisture monitoring. Finally, the last example presented here is the modeling of GPR signals from data obtained with a 2.5 GHz antenna on a mural in Mexico. The objective is to study the cracks/fissures on the wall paint using the GPR method.



Biography: Maksim Bano received the Master Degree in Physics from Ecole Normale Supérieure of Tirana University (1980), the Master Degree in Geophysics (1985) and the PhD doctorate in Applied Geophysics (1989) from Louis Pasteur University of Strasbourg, France. In 2000, he received the state doctoral thesis diploma (Habilitation à Diriger des Recherches: HDR) from the Strasbourg University. The title of the latter was: 'Imaging the interior of the Earth using GPR waves'. Maksim Bano is a member of European Association of Geoscientists & Engineers (EAGE) since 1996, Society of Exploration Geophysicists (SEG) since 1998, and is Associated Editor of 'Geophysics' journal since 2004. He co-organized (with Professor Sato, Tohoku University, Japan) the Workshop on "GPR

measurements of active faults and tsunami sediments", Tokyo from 2nd to 8th October 2017. He is the main supervisor of six PhD's thesis, ten projects of Master degrees since 2002 and 60 engineer diplomas in geophysics since 1995. He is author of more than 60 papers in international journals with reading committee.



Title: Towards physical processing: radar polarimetry and polarimetric synthetic aperture

radar imaging modes

Speaker: Prof. Andrea Buono, Affiliation: Engineering Department, University of Naples

Parthenope, Naples, Italy.

Time: 19: 30-22: 00, December 4, 2023

Place: Meeting Room 5

Abstract: Nowadays, it is widely recognized that satellite radar remote sensing tools represent non-cooperative and cost-effective data sources to get continuous information at different temporal and spatial scales on a broad range of applications, including ocean surveillance, natural hazard monitoring and land use/cover mapping. The rapid development of engineering technologies observed during the last decades significantly boosted the implementation of advanced synthetic aperture radar (SAR) sensors characterized by high image quality, fine spatial resolution, wide area coverage and polarimetric imaging capabilities. Nonetheless, even though the scientific community agrees in considering SAR imagery a valuable information source for a plenty of applications, to fully explore the potential of polarimetric SAR measurements, tailored theoretical models are needed. Hence, during this tutorial, basic concepts of radar polarimetry will be first introduced to build-up a mathematical and electromagnetic formalism to deal with polarimetric SAR measurements. Then, an overview of spaceborne polarimetric SAR architectures will be provided to point out benefits and drawbacks of the different imaging modes in relationships with specific applications. Finally, the concept of physical processing will be covered as a methodology to generate Earth observation added-value products. In this context, the role played by polarimetric information in some important marine application will be showcased.



Biography: Andrea Buono received the B.Sc. and M.Sc. degrees in telecommunication engineering and the Ph.D. degree in information engineering from the Università di Napoli "Parthenope," Naples, Italy, in 2010, 2013 and 2017, respectively. Since 2018, he has been Assistant Professor with the Università di Napoli "Parthenope." and since 2021 he is qualified for the position of Associate Professor. He is IEEE Senior member (since 2022), Associate Editor for the IEEE Geoscience and Remote Sensing Letters (since 2022) and Guest Editor for the MDPI Remote Sensing Journal (since 2020). He was keynote speaker at the IEEE International Workshop on Metrology for the Sea (2023). His main research includes applied electromagnetics, including electromagnetic modeling, radar polarimetry, generation of

added-value products in the framework of ocean and coastal area domains.

Oral Sessions

Oral Session 1: Machine Learning and Optimization for Radar Signal Processing

Time:	13: 30 – 15: 30, December 4, 2023
Place:	Liangjiang Grand Ballroom 3

Chairs: Assoc. Prof. Cai Wen, Northwest University, China

Assoc. Prof. Yan Huang, Southeast University, China Assoc. Prof. Zhanve Chen, Chongging University, China

A0354 WEAK ENERGY INTERFERENCE SUPPRESSION IN INSAR IMAGE USING

13:30 SEMANTIC SEGMENTATION NETWORK

Jiawang Li 1 , Yanyun Gong 1* , Chuheng Tang 2 , Mingliang Tao 1 , Jia Su 1 Northwestern Polytechnical University, Xi'an 710072, China

²Shanghai Institute of Satellite Engineering, Shanghai 201109, China

SPARSE ARRAY PATTERN SYNTHESIS BY PHASE-ONLY CONTROL AND B0548

13:45 REGULARIZED ANTENNA SWITCHING Lanfeng Ren, Cai Wen*, Member, IEEE, Shu Wen

C0597 A TRPCA BASED MUTUAL INTERFERENCE MITIGATION METHOD FOR

14:00 FMCW MILLIMETRE-WAVE RADAR

Ken Chen ^{1,2}, Xinyu Guan ¹, Jiale Chen ¹, Kun Deng ¹, Hui Zhang ¹, Yan Huang ^{1*} ¹State Key Lab of Millimetre Wave, Southeast University, Nanjing 210096, China ²Sichuan Digital Transportation Technology Co., Ltd., Chengdu 610095, China

C0718 DETECTION AND RESOLUTION OF UAV SWARMS BASED ON KT AND ANM

Yu Zhou ^{1,2}, Liming Gou ^{1,2}, Jun Wan ^{3*}, Zhanye Chen ³ 14:15 ¹National Laboratory of Radar Signal Processing, Xidian University, Xi'an, China ²Hangzhou Institute of Technology, Xidian University, Hangzhou, China ³School of Microelectronics and Communication Engineering, Chongqing University,

APPLICATION OF COMPLEX DEEP NEURAL NETWORKS IN COMPLEX

C0720 DATA PROCESSING AND COMPARATIVE ANALYSIS OF ACTIVATION 14:30 **FUNCTIONS**

Junxiang Yang ¹, Ying Zhou ², Hui Ma ¹, Kun Lv ¹, Hongwei Liu ¹, Lin Liu ^{2*} ¹National Key Laboratory of Radar Signal Processing, Xidian University, Xi'an, China ²Beijing Institute of Remote-sensing Equipment Science and Technology on Millimeter-wave Laboratory, Beijing, China

C0745 MOVING AIRCRAFT RECOGNITION WITH TRANSFORMER BASED ON

RADAR TRAJECTORIES 14:45

Chongging

Xin Lin¹, Shaojie Ai¹, Changhong He², Jing He¹, Jing Liu^{3*}, Qing Lu¹, Xiangcheng Wan¹

¹Shanghai Institute of Satellite Engineering, Shanghai, China ²Nanjing Research Institute of Electronics Technology, China

³Tianjin University, Tianjin, China

34



D650 A NEW SAR TARGET IMAGE GENERATION METHOD BASED ON ANGLE

15:00 TRANSFORMATION

Zhiqiang Zeng $^{\rm 1}$, Xiaoheng Tan $^{\rm 1}$, Xin Zhang $^{\rm 1}$, Yan Huang $^{\rm 2}$, Jun Wan $^{\rm 1}$, Zhanye Chen $^{\rm 1*}$

¹School of Microelectronics and Communication Engineering, Chongqing University, Chongqing, China

²State Key Laboratory of Millimeter Waves, Southeast University, Nanjing, China

E0546 DRFM-BASED REPEATER JAMMING COGNITION METHOD BASED ON

15:15 RESNET WITH CHANNEL-ATTENTION MECHANISM

Zhengyan Zhang ¹, Bowen Han ¹, Fengrui Liu ¹, Xiaodong Qu ^{1*} and Xiaopeng Yang ^{1,2} ¹School of Information and Electronics, Beijing Institute of Technology, Beijing 100081, China

²Yangtze Delta Region Academy of Beijing Institute of Technology, Jiaxing 314001, China.

Oral Session 2: Microwave Remote Sensing of Marine Target Monitoring

Time: 13: 30 - 15: 30, December 4, 2023

Place: VIP Reception Room

Chairs: Assoc. Prof. Congan Xu, Naval Aviation University, China

Assoc. Prof. Nan Su, Harbin Engineering University, China Prof. Qingwang Wang, Kunming University of Technology, China

13:30 CHALLENGES OF SHIP DETECTION IN SAR IMAGES AND SOLUTIONS

Zongxu Pan

Aerospace Information Research Institute, Chinese Academy of Sciences

13:45 ROBUST BEAMFORMING BY INFINITY-NORM MINIMIZATION

Xue Jiang

Shanghai Jiao Tong University

14:00 ANALYSIS, REPRESENTATION AND APPLICATION OF TYPICAL POLARIMETRIC SCATTERING MECHANISM IN POLSAR

Lamei Zhang

Harbin Institute of Technology

C0989 SHIP DETECTION BASED ON FEATURE FUSION FOR DUAL-POL SAR

14:15 **IMAGES**

Jinyue Chen ^{1,2}, Youming Wu ¹, Congan Xu ^{3,4}, Xin Gao ¹, Xian Sun ^{1,2*}
¹Aerospace Information Research Institute, Chinese Academy of Sciences, Beijing 100190, China

²School of Electronic, Electrical and Communication Engineering, University of Chinese Academy of Sciences, Beijing 100190, China

³Information Fusion Institute, Naval Aviation University, Yantai, Shandong 264000, China

⁴Advanced Technology Research Institute, Beijing Institute of Technology, Jinan, Shandong 250300, China

C0990 A NOVEL AZIMUTH AMBIGUITY SUPPRESSION ALGORITHM FOR SHIP

14:30 **MONITORING**

Yuxi Suo $^{1,\,2}$, Xian Sun $^{1,\,2}$, Congan Xu $^{3,\,4}$, Tian Miao 1 , Wenchao Zhao 1 , Youming Wu 1*

¹Aerospace Information Research Institute, Chinese Academy of Sciences, Beijing 100190, China

²School of Electronic, Electrical and Communication Engineering, University of Chinese Academy of Sciences, Beijing 100190, China

³Information Fusion Institute, Naval Aviation University, Yantai, Shandong 264000, China

⁴Advanced Technology Research Institute, Beijing Institute of Technology, Jinan, Shandong 250300, China

E0503 A MULTI-AGENT JAMMING DECISION-MAKING METHOD BASED ON

14:45 **SP-HASAC**

Jingpeng Gao¹, Chen Shen^{1*}, Lu Gao², Zhiye Jiang³

¹College of Information and Communication Engineering, Harbin Engineering University, Harbin, China

²Beijing Institute of Electronic System Engineering, Beijing, China

³National Key Laboratory of Science and Technology on Test Physics and Numerical Mathematics, Beijing Institute of Space Long March Vehicle, Beijing, China

E0877 SCAN PERFORMANCE OF SMALL BOAT RCS ENHANCERS

15:00 Derek Gray ¹ and Julien Le Kernec ¹

¹James Watt School of Engineering, University of Glasgow, Glasgow, U.K..

F0268 GENERALIZED SPARSELY INDEX MODULATION OF DM FOR

15:15 INTEGRATED SENSING AND COMMUNICATION WAVEFORM DESIGN

Wenxing Zhou * , Ruoyu Zhang * , Jingqi Wang * , Chen Miao * , Zhenduo Wang † Wen $\,Wu^{\,*}$

* Key Laboratory of Near-Range RF Sensing ICs Microsystems (NJUST), Ministry of Education, School of Electronic and Optical Engineering, Nanjing University of Science and Technology, Nanjing 210094, China

[†]College of Information and Communication Engineering, Harbin Engineering University, Harbin 150001, China

Oral Session 3: Radar Target Detection and Recognition in the Era of AI

Time: 13: 30 - 15: 30, December 4, 2023

Place: Meeting Room 1

Chairs: Prof. Jing Tian, Beijing Institute of Technology, China

Assoc. Prof. Yanhua Wang, Beijing Institute of Technology, China

13:30 IMAGING RADAR POLARIMETRIC ROTATION DOMAIN

INTERPRETATION AND APPLICATIONS

SiWei Chen

National University of Defense Technology

36



13:45 HETEROGENEOUS UAVS DETECTION AREA ALLOCATION

Lei Zuo

Xi'dian University

C0092 AN ADAPTIVE CFAR DETECTOR BASED ON BINARY NEURAL NETWORK

14:00 AND ITS FPGA IMPLEMENTATION

Jiacheng He¹, Jun Wang², Bin Yang^{3*}

¹School of Electronic and Information Engineering, Beihang University, Beijing, China.

¹Beihang University, 100191, Beijing, China

C0107 HOLOGRAPHIC RADAR TRACKING ALGORITHM FOR

14:15 "LOW-SLOW-SMALL" MANEUVERING TARGETS

Guo Niu¹, Nannan Zhu^{2*}, Xueqing Fang³, Xueyue Lei², Yifan Wang⁴, Fuli Zhong² ¹Foshan University, Foshan, China

²Sun Yat-Sen Univiersity, Guangzhou, China

³Jinan University, Guangzhou, China

⁴Guangzhou Communications Technician Institute, Guangzhou, China

C0202 HIERARCHICAL CROSS ATTENTION MODEL FOR MULTI-MODAL HRRP

14:30 **RECOGNITION**

Zi jie Xing 1*, Guangfen Wei 1, Bo Dan 2, Wenjing Wu 3, Zhilin Zhu 1

¹Shandong Technology and Business University, 264005, Yantai, China

²Naval Aviation University, 264001, Yantai, China

³Yantai University, 264005, Yantai, China

C0251 SARVIT: VISION TRANSFORMER FOR SAR IMAGE INTERPRETATION

14:45 WITH EFFICIENT MODEL COMPRESSION FOR TIME-REAL PROCESSING

Jian Ma ¹, Hao Zhang ^{2*}, Zhengjue Wang ², Zhibing Wang ¹

¹Institute of Remote Sensing Satellite, China Academy of Space Technology, China Beijing, China

^{2*} School of Electronic Engineering, Xidian University, Xiaan, China

C0428 GESTURE RECOGNITION BASED ON FUSED BI-DIRECTIONAL RANGE

15:00 **DOPPLER INFORMATION WITH FMCW RADAR**

Shengkai Zhang ¹, Yixuan Song ¹, Qiaoye Hu ¹, K e Liu ¹, Yueli Li ^{1*}

¹College of Electronic Science and Technology, National University of Defense

Technology, Changsha, China

15:15 RADAR INTELLIGENT INFORMATION PROCESSING AND APPLICATION FOR WEAK MARITIME TARGET

Xiaolong Chen

Radar Maritime Target Detection Research Group, Naval Aviation University

Oral Session 4: Radar Imaging Jamming and Anti-Jamming Technology

Time: 13: 30 – 15: 30, December 4, 2023

Place: Meeting Room 2

Chairs: Prof. Yachao Li, Xidian University, China

Prof. Pingping Huang, Inner Mongolia University of Technology

Prof. Lei Zhang, Sun Yat-sen University, China

Prof. Piotr Samczynski, Warsaw University of Technology Institute of Electronic

Systems, Poland

13:30 RESEARCH PROGRESS ON RADAR RESISTANCE TO ACTIVE/PASSIVE INTERFERENCE

Jiadong Wang Xidian University

13:45 SIGNAL CLASSIFICATION FROM OUT-OF-DISTRIBUTION DATA

Shuyuan Yang Xidian University

14:00 SAR TARGET RECOGNITION BASED ON DEVELOPMENT OF A CIRCULAR SAR DATASET

Daiyin Zhu

Nanjing University of Aeronautics and Astronautics

14:15 IMAGING AND ANTI-JAMMING TECHNOLOGY FOR NAVIGATION RADAR

Yulin Huang

School of Information and Communication Engineering, University of Electronic Science and Technology of China (UESTC)

14:30 ANTI-INTERFERENCE IN THE PHASE SYNCHRONIZATION OF LUTAN-1 BISTATIC SAR

Pingping Lu

Aerospace Information Research Institute; Chinese Academy of Sciences Associate Research Scientist

C0477 AN INVALID DECEPTION-JAMMER AREA CALCULATION METHOD OF

14:45 **BISTATIC SAR**

Yaowei Kang¹, Bing Sun ^{1*}, Haochuan Wang ¹, Min Zhao ¹

¹School of Electronic and Information Engineering, Beihang University, Beijing, China

C0483 FORWARD-LOOKING HIGH-RESOLUTION IMAGING USING RANDOM

15:00 STEPPED-FREQUENCY WAVEFORM

Di Wu¹, Endi Zhu¹, Yachao Li^{1*}, Jiadong Wang²

¹National Key Laboratory of Radar Signal Processing, Xidian University, Xi'an, China ²Academy of Advanced Interdisciplinary Research, Xidian University, Xi'an, China

D0916 FOCUSED BISTATIC ISAR IMAGING DEMONSTRATION WITH

15:15 NONPARAMETRIC AUTOFOCUSING

Hongmeng Chen 1 , Jun Li $^{1\,*}$, Rui Zhou 1 , Yuming Hua 2 , Sheng Jin 2 , Dan Liu 1 , Yaobing Lu 1

¹Beijing Institute of Radio Measurement, Beijing, China, 100854

²Beijing Institute of Tracking and Telecommunication Technology, Beijing, China, 100094

38



Oral Session 5: Ground Penetrating Radar

Time: 13: 30 – 15: 30, December 4, 2023

Place: Meeting Room 3

Chairs: Prof. Hai Liu, Guangzhou University, China

Assistant Prof. Tian Lan, Beijing Institute of Technology, China

13:30 GPR MIGRATION AND FULL WAVEFORM INVERSION

Deshan Feng

Central South University

13:45 **DETECTION OF FRACTURES WITH FLUID FLOW**

USING FULL-POLARIMETRIC GPR

Feng Xuan Jilin University

C0353 A MULTI-FREQUENCY GPR DATA FUSION TECHNOLOGY BASED ON

14:00 END-TO-END DEEP NEURAL NETWORKS

Xi Luo¹, Xiaopeng Yang¹, Junbo Gong², Tian Lan^{1,2*}

¹School of Information and Electronics, Beijing Institute of Technology, 100081, Beijing,

China

²Chongqing Innovation Center, Beijing Institute of Technology, 401120, Chongqing,

China

C0385 SURFACE ACOUSTIC WAVE REFLECTIVE DELAY LINE AS PASSIVE

14:15 COOPERATIVE TARGET FOR WIRELESS SUB-SURFACE SENSING IN IOUID USING GROUND PENETRATING RADAR

Jean-Michel Friedt 1*, David Rabus 1,2, Lilia Arapan 1,3, Vincent Luzet 1,

Frédéric Chérioux 1

¹Université de Franche-Comté, FEMTO-ST, CNRS, 25000 Besançon, France

²Current affiliation Statice SAS, 25000 Besançon, France ³Current affiliation Silmach SA, 25000 Besançon, France

C0603 ENHANCING GPR FULL WAVEFORM INVERSION IMAGING ACCURACY

14:30 THROUGH DEEP LEARNING-BASED STOCHASTIC CLUTTER

SUPPRESSION

Xiangyu Wang 1, Junhong Chen 1, Hai Liu 1*

¹School of Civil Engineering, Guangzhou University, Guangzhou 510006, China

G195 DEEP ITERATIVE NETWORK-BASED PERMITTIVITY INVERSIONS FOR

14:45 GROUND PENETRATING RADAR DATA

Jiahao Li 1, Huilin Zhou 1*, Jianping Zhang 1

¹School of Information Engineering, Nanchang University, Nanchang 330031, China

G824 MAGNETIC RESONANCE EDDY PENETRATING IMAGING FOR

15:00 DETECTING REINFORCEMENT CORROSION IN CONCRETE

Haitao Chen 1, Leng Liao 1*

¹School of Materials Science and Engineering, Chongqing Jiaotong University,

Chongqing 400074, China

Oral Session 6: Automotive Radar

Time: 13: 30 – 15: 30, December 4, 2023

Place: Meeting Room 5

Chairs: Prof. Le Zheng, Beijing Institute of Technology, China

Prof. Yilong Lu, Nanyang Technological University, Singapore

13:30 AI POWERED DATA PROCESSING -A NEW HORIZON FOR LOW-COST

HIGH-PERFORMANCE AUTOMOTIVE RADAR

Yilong Lu

Nanyang Technological University

C0817 MULTI-FRAME TRACK-BEFORE-DETECT FOR ADJACENT EXTENDED

13:45 **TARGETS**

Miao Li ¹, Wujun Li ¹, Wei Zhang ¹, Qing Miao ¹, Pan Mou ¹, and Wei Yi ^{1*}
¹University of Electronic Science and Technology of China, Chengdu, China

A609 A SPARSE-BASED DOA ESTIMATION METHOD BASED ON

14:00 **DEEP LEARNING**

Tao Luo¹, Peng Chen ^{1,*}, Zhimin Chen ^{2,*}, Zhenxin Cao ¹

¹The State Key Laboratory of Millimeter Waves, Southeast University, Nanjing, China ²The School of Electronic and Information, Shanghai Dianji University, Shanghai, China

C0026 AUTOMOTIVE RADAR INTERFERENCE MITIGATION USING PRINCIPAL

14:15 SIGNAL COMPONENT ESTIMATION

Maxim Bulygin *, Anna Dzvonkovskaya **, Boya Qin *** Huawei Technologies Co., Ltd., Moscow, Russia

C0490 A DESIGN OF PHASE-COMPENSATED PERIODIC FMCW TOWARD

14:30 RANGE ESTIMATION WITH LIMITED BANDWIDTH

Kai Gao ¹ , Yujie Xian ¹ , Shang Ma ^{1*} , Bowen Li ¹ , Kaijiang Li ¹ National Key Laboratory of Wireless Communications

University of Electronic Science and Technology of China, Chengdu, China

C0598 A NOVEL POINT CLOUD EXTRACTION AND FEATURE DESIGN

14:45 APPROACH FOR RADAR-BASED OBJECT CLASSIFICATION

Yi Zhou, ^{1,2,3,5}, Miguel López-Benítez ⁵, Limin Yu ^{2*}, Yutao Yue ^{134*}
¹Institute of Deep Perception Technology, JITRI, Wuxi 214000, China

²School of Advanced Technology, Xi'an Jiaotong-Liverpool University, Suzhou 215123, China

³XJTLU-JITRI Academy of Industrial Technology, Xi'an Jiaotong-Liverpool University, Suzhou 215123, China

⁴Department of Mathematical Sciences, University of Liverpool, Liverpool L69 7ZX,

⁵Department of Electrical Engineering and Electronics, University of Liverpool, Liverpool L69 7ZX, UK



C0706 AN ENHANCED ITERATIVE ADAPTIVE APPROACH FOR AUTOMOTIVE

15:00 MIMO RADAR FORWARD-LOOKING IMAGING

Ruiyuan Li¹, Haiyou Qu², Chang Chen³ and Weidong Chen^{4*}

¹⁻⁴Department of Electronic Engineering and Information Science, University of Science and Technology of China, No.96, JinZhai Road Baohe District, Hefei, P.R.China

C0924 A VARIATIONAL BAYES BASED EXTENDED OBJECT TRACKING

15:15 METHOD FOR 4D RADAR

Haowen Zhou 1 , Qi Wang 1 , Xiaoyue Huang 1 , Majun Song 1 , Ping Li 1 , Jialong Jin 1 , Sha Li 1 , Jingzheng Li 1

¹Nanjing Chuhang Technology Co., Ltd, Nanjing, China

Oral Session 7: Clutter Suppression/Classification and Target Detection for Complex Scenarios

Time: 16: 30 – 18: 30, December 4, 2023 Place: Liangjiang Grand Ballroom 3

Chairs: Prof. Shuwen Xu, Xidian University, China

Assoc. Prof. Danilo Orlando, Università degli Studi "Niccolò Cusano", Italy Assoc. Prof. Jun Liu, University of Science and Technology of China, China Assoc. Prof. Jian Xue, Xi'an University of Posts & Telecommunications, China

16:30 RADAR TARGET DETECTION IN SEA CLUTTER AT HIGH GRAZING

ANGLES

Yong Yang

National University of Defense Technology

16:45 DATA MODEL JOINTLY DRIVEN CFAR TARGET DETECTION

Yongchan Gao Xidian University

17:00 MULTICHANNEL ADAPTIVE SIGNAL DETECTION: BASIC THEORY AND SOME APPLICATIONS

Weijian Liu

Wuhan Electronic Information Institute

17:15 INTELLIGENT SENSING OF MARITIME RADAR SCENE INFORMATION

Jian Xue

Xi'an University of Posts and Telecommunications

C0047 A DUAL-POLARIZED MAXIMUM EIGENVALUE BASED TARGET

17:30 DETECTION METHOD FOR SEA CLUTTER ENVIRONMENT

Xingyu Jiang ^{1*}, Ningbo Liu ¹, Hao Ding ¹ Yong Huang ¹, Jian Guan ¹, Tong Liu ² ¹Information Fusion Institute, Information Fusion Institute, Naval Aviation University, Yantai, China

²Shandong Communication & Media College, Jinan, China



C0070 ADAPTIVE TIME-SPACE-VARYING CLUTTER SUPPRESSION

17:45 ALGORITHM FOR HANDHELD IR-UWB RADAR

Song Wang 1, Wenguo Weng 1*, Rudong Wang 1, Ganning Wang 1

¹Institute of Public Safety Research, Department of Engineering Physics, Tsinghua

University, Beijing, P.R. China

C0294 AERIAL TARGET CLASSIFICATION METHOD BASED ON CLUTTER

18:00 SUPPRESSION AND FULLY CONNECTED NEURAL NETWORK

Meiyan Pan 1, Xingyu Cai 1, Jian Xue 2*

¹Xi'an Electronic Engineering Research Institute, Xi'an, China

²Xi'an University of Posts and Telecommunications, Xi'an, China

C0401 ROBUST LOW-RANK MATRIX COMPLETION UNDER GENERALIZED

18:15 GAUSSIAN MIXTURE MODEL WITH APPLICATION TO DOA ESTIMATION

Mengjiao Tang ¹, Zeqiong Zan ¹, Yao Rong ^{1*}, Sanfeng Hu ¹, and Fan Li ²

¹Yunnan Key Laboratory of Statistical Modeling and Data Analysis, Yunnan University, Kunming, China

²CAAC Key Laboratory of Flight Techniques and Flight Safety, Civil Aviation Flight University of China, Guanghan, China

Oral Session 8: Advances in Multi-temporal InSAR Algorithms and Applications for the Urban Environment

Time: 16: 30 – 18: 30, December 4, 2023

Place: VIP Reception Room

Chairs: Prof. Hanssen Ramon, Delft University of Technology, The Netherlands

Assoc. Prof. Fengming Hu, Fudan University, China Assoc. Prof. Mengshi Yang, Yunnan University, China

16:30 PRECISE POSITIONING OF POINT SCATTERS BY MULTIPLE SAR

IMAGES

Jicang Wu

College of Surveying and Geo-Informatics, Tongji University

16:45 DISTRIBUTED SCATTERERS INTERFEROMETRY AND DSIPRO

Mi Jiang

Sun Yat-sen University

17:00 DEMONSTRATING THE MULTI-TEMPORAL INTERFEROMETRY CAPABILITY OF THE CHINESE GAOFEN-3A/B/C CONSTELLATION

Yuxiao Oin

Northwestern Polytechincal University

A0601 A FAST VISULIZATION STRATEGY FOR LONG TIME SERIES SAR

17:15 IMAGR CHANGE DETECTION

Weisong Li¹, Fengming Hu^{2*}, Haipeng Wang³

^{1,2,3}Key Laboratory of Information Science of Electromagnetic Waves, Fudan University, Shanghai 200433, China

42



A0637 PHASE CALIBRATION FOR AIRBORNE ARRAY-INSAR TOMOGRAPHY

17:30 Yexian Ren ¹, Fengming Hu ^{2*}, Feng Xu ²

¹Nanjing University of Information Science and Technology, Nanjing, China

²Fudan University, Shanghai, China

A0960 THEORETICAL ANALYSIS OF LAYOVER UNMIXING BASED ON THE

17:45 ATTRIBUTED SCATTERING CENTER MODEL

Zhilong Yang 1*, Fengming Hu 1*, Feng Xu 1*

¹Fudan University, Shanghai, China

D0805 A DOPPLER SPECTRUM FOLDING REMOVAL METHOD FOR HIGH

18:00 RESOLUTION SOUINTED SAR

Yang Gao $^{1\,*},$ Tianshun Xiang 1 , Juanjuan Yang 1 , Hongxing Dang 1 , Suli Lei 1 ,

Xiaomin Tan¹

¹China Academy of Space Technology, Xi'an, China

D0847 SURFACE DEFORMATION PATTERN RECOGNITION IN THE URBAN

18:15 ENVIRONMENT USING MT-INSAR AND LSTM

Saiwei Li¹, Mengshi Yang ^{2*}

¹Institute of International Rivers and Eco-Security, Yunnan University, Kunming, China

²School of Earth Sciences, Yunnan University, Kunming, China

Oral Session 9: Electromagnetic Scattering Theory and Applications of

Polarimetric Radar Remote Sensing

Time: 16: 30 – 18: 30, December 4, 2023

Place: Meeting Room 1

Chairs: Dr. Yanlei Du, Aerospace Information Research Institute, CAS, China

Prof. Jian Yang, Tsinghua University, China

D0627 POLSAR SHIP DETECTION BASED ON NEIGHBORHOOD

16:30 **POLARIMETRIC TENSOR**

Dawei Ren¹, Songli Han¹, Junjun Yin², Jian Yang^{1*}

¹Department of Electronic Engineering, Tsinghua University, Beijing, China

²School of Computer and Communication Engineering, University of Science and

Technology Beijing, Beijing, China

D0773 MULTI-FREQUENCY POLSAR IMAGE CLASSIFICATION BASED ON

16:45 CROSS ATTENTION VIT

Hongmiao Wang ¹, Dawei Ren ¹, Junjun Yin ², Jian Yang ^{1*}

¹Departments of Electronic Engineering, Tsinghua University, Beijing, China

²School of Computer and Communication Engineering, University of Science and

Technology Beijing, Beijing, China

A0782 ANALYSIS OF SHIP WAKE DETECTION PERFORMANCE IN SIMULATED

17:00 POLARIMETRIC SAR IMAGERY

Yanni Jiang 1 , Ziyuan Yang 1 , Ning Wang 1 , Tao Liu 1*

¹School of electronic engineering, Naval University of Engineering, Wuhan, China

DUAL-POLARIZED ENTROPY EXTRACTION BASED ON NEW D0097 SCATTERING VECTOR AND ITS APPLICATION IN LANDSLIDE 17:15 DETECTION

Liting Liang 1*, Yunhua Zhang 1,2, Dong Li 1,2, Xiao Dong 1,2

¹CAS Key Laboratory of Microwave Remote Sensing, National Space Science Center, Chinese Academy of Sciences, Beijing, China

²University of Chinese Academy of Sciences, No.19(A) Yuquan Road, Shijingshan District, Beijing, China

D0523 STUDY ON THE THREE DIMENSION IMAGING METHODS OF

17:30 **FULLY-POLARISED ARRAY INSAR**

Shujie Song 1,2,3,4,5, Xiaolan Qiu 1,2 3,5*, Songtao Shangguan 2,3,5

¹Key Laboratory of Technology in Geo-spatial Information Processing and Application System, Chinese Academy of Sciences, Beijing, China

²Key Laboratory of Intelligent Aerospace Big Data Application Technology, Suzhou, China

³Suzhou Aerospace Information Research Institute, Suzhou, China

⁴School of Electronic, Electrical and Communication Engineering, University of Chinese Academy of Sciences, Beijing, China

⁵Aerospace Information Research Institute, Chinese Academy of Sciences, Beijing, China

D0535 VEGETATION DESCRIPTORS DERIVED FROM DUAL-POLARIZATION

17:45 SAR IMAGERY FOR MONITORING AGRICULTURAL CROP GROWTH

Xin Bao 1, Rui Zhang 1*, Age Shama 1, AnMengyun Liu 1, Yunjie Yang 1, Tianyu Wang 1

¹Faculty of Geosciences and Environmental Engineering, Southwest Jiaotong University, Chengdu, China

PARAMETERIZED RADAR TARGET RCS MODEL WITH SPHERICAL E0779

HARMONICS SERIES 18:00

Jiewen Cai ¹, Shenghua Zhou ^{1*}, Xiaoyu Xing ²

¹National Key Laboratory of Radar Signal Processing, Xidian University, Xi'an, P.R.

²National Key Laboratory of Scattering and Radiation, Beijing, P.R. China.

E0922 THE MONTE CARLO SIMULATION OF THE RADAR RECEIVED WAVE OF 18:15

THE HYPERSONIC VEHICLE WITH PLASMA SHEATH

Wei Liu 123*, Yanjun Hao 123, Feng Qiu 123, Weigi Zhou 123, Yuhao Yang 123 ¹Nanjing Research Institute of Electronics Technology, Nanjing 210039, China

²Key Laboratory of IntelliSense Technology, CETC, Nanjing 210039, China

³Jiangsu Provincial Key Laboratory of Detection and Perception Technology, Nanjing 210039, China



Oral Session 10: Passive Radar Technology

Time: 16: 30 – 18: 30, December 4, 2023

Place: **Meeting Room 2**

Chairs: Prof. Zhongyu Li, University of Electronic Science and Technology of China,

China

Assoc. Prof. Weike Feng. Air force Engineering University, China Assoc. Prof. Jean-Michel Friedt, University of Franche Comte, France

SIGNIFICANT WAVE HEIGHT ESTIMATION FROM SPACEBORNE 16:30

GNSS-REFLECTOMETRY

Shuanggen Jin

Henan Polytechnic University

16:45 SOFTWARE DEFINED RADIO (SDR) PASSIVE RADAR **IMPLEMENTATIONS**

Jean-Michel Friedt

University of Franche-Comté

17:00 MULTI-ILLUMINATOR-BASED PASSIVE RADAR TECHNOLOGY

XianRong Wan Wuhan University

17:15 RESEARCH ON CLUTTER SUPPRESSION FOR AIRBORNE PASSIVE

RADAR

Jun Wang

Xidian University

17:30 TARGET DETECTION BASED ON PASSIVE RADAR

Lu Sun

Dalian Maritime University

SUPER-RESOLUTION ANGLE MEASUREMENT TECHNOLOGY AND 17:45 APPLICATION OF PASSIVE RADAR

Jian Gong

China

Air Force Engineering University

A0812 LOW EARTH ORBIT SATELLITE-BASED PASSIVE RADAR TARGET

18:00 TRACKING VIA WINDOW SLIDING PROCESSING

Xingye Qiu, Chuan Huang, Zhongyu Li*, Junjie Wu, Jianyu Yang

School of Information and Electronic Science, University of Electronic Science and

Technology of China, Chengdu, China

AIRBORNE PULSE-DOPPLER RADAR MOVING TARGET DETECTION C0389

18:15 BASED ON GENERALIZED IMAGE FEATURE AND DEEP LEARNING

Weike Feng¹, Fuyu Lu¹, Tao Pu², Xixi Chen ^{1*}, Yiduo Guo¹, Xiaowei Hu¹, Bo Pang²

¹Early Warning and Detection Department, Air Force Engineering University, Xi'an,

²Graduate School, Air Force Engineering University, Xi'an, China

Oral Session 11: Weather Radar and its Application

Time: 16: 30 – 18: 30, December 4, 2023

Place: Meeting Room 3

Chairs: Assoc. Prof. Xichao Dong, Beijing Institute of Technology, China

Prof. Jianbing Li, National University of Defense Technology, China

16:30 DEVELOPMENT AND IMPLEMENTATION OF SIGNAL PROCESSING

TECHNIQUES FOR GROUND CLUTTER MITIGATION AND NOISE SUPPRESSION ON POLARIMETRIC DOPPLER WEATHER RADAR

Kun Zhao

Nanjing University

16:45 MARINE AEROSOL OPTICAL PROPERTIES, DUST TRANSPORT AND

WIND FIELDS OVER REMOTE OCEANS WITH USE OF SPACEBORNE

LIDAR OBSERVATIONS

Songhua Wu

Ocean University of China

17:00 NOVEL CLOUD DETECTION AND MICROPHYSICAL PROPERTIES

RETRIEVAL METHODS FOR MILLIMETER-WAVELENGTH CLOUD

RADAR

Jinming Ge

Lanzhou University

17:15 FEATURE SCREENING AND DATA PROCESSING OF GLOBAL TARGETS

FOR THE METEOROLOGICAL SATELLITE RADAR

Weidong Hu

Beijing Institute of Technology

17:30 RADAR CHARACTERISTICS AND SENSING TECHNOLOGIES OF

DISTRIBUTED SOFT TARGET

Jianbing Li

National University of Defense Technology

17:45 METEOROLOGICAL TARGET ECHO SIMULATION OF AIRBORNE DUAL

POLARIZATION WEATHER RADAR BASED ON WRF

Hai Li

Civil Aviation University of China

18:00 DEVELOPMENT OF COMPACT AIRSHIP-BORNE POLARIMETRIC

WEATHER RADAR FOR TYPHOON OBSERVATION

Xichao Dong

Beijing Institute of Technology

18:15 HIGH SPATIAL-TEMPORAL RESOLUTION WEATHER RADAR NETWORK

FOR TORNADO OBSERVATION

Qiangyu Zeng

Chengdu University of Information Technology

46



Oral Session 12: Planetary Radar

Time: 16: 30 – 18: 30, December 4, 2023

Place: Meeting Room 5

Chairs: Prof. Zegang Ding, Beijing Institute of Technology, China

Assistant Prof. Zehua Dong, Beijing Institute of Technology, China

16:30 UNVEILING THE INTERIOR OF THE MARTIAN POLAR CAPS WITH

RADAR

Roberto Orosei

National Institute for Astrophysics / University of Bologna

16:45 ADVANCES IN IMAGING PLANETARY SUBSURFACE STRUCTURES BY

RADAR

Jinhai Zhang

The Institute of Geology and Geophysics, Chinese Academy of Sciences (IGGCAS)

17:00 CHANG'E-5 ANTENNA ARRAY RADAR

Yan Su

National Astronomical Observatories, Chinese Academy of Sciences (NAOC)

17:15 THE FINE STRUCTURE AND DIELECTRIC PROPERTIES OF MARTIAN REGOLITH AT THE ZHURONG LANDING SITE

Yi Xu

Macau University of Science and Technology

17:30 ROVER-MOUNTED RADAR OBSERVATION OF DISCRETE LAYERS

WITHIN THE TOP 4 METERS OF REGOLITH AT THE CHANG'E-3

LANDING SITE, THE MOON

Chunyu Ding

Shenzhen University

C0977 FULLY POLARIZED GROUND PENETRATING RADAR IMAGING AND

17:45 SCATTERING INFORMATION EXTRACTION

Rui Chen ¹, Honkuan Wong ¹, Yi Xu ^{1*}, Ling Zhang ^{1,2}

¹Macau University of Science and Technology, Macau, China

²Sun Yat-sen University, No. 135, Xingang West Road, Haizhu District, Guangzhou,

China

G611 ASTEROID SHAPE RECONSTRUCTION METHOD BASED ON

18:00 CONVOLUTIONAL NEURAL NETWORK

Chen Yan ¹, Zehua Dong ^{1,2*}, Na Zhang ¹, Zegang Ding ^{1,2}

¹Radar Research Laboratory, School of Information and Electronics, Beijing Institute of

Technology, Beijing 100081, China

²Chongqing Innovation Center, Beijing Institute of Technology, Chongqing 401120, China

G772 STUDIES OF ICE LOBES AT THE EDGE OF MARTIAN SOUTH POLAR CAP

18:15 USING SHARAD

Xu Meng ¹, Yi Xu ^{2*}, Qi Jin ², Long Xiao ³, Diwen Duan ¹, Hai Liu ¹ ¹School of Civil Engineering, Guangzhou University, Guangzhou, China

²State Key Laboratory of Lunar and Planetary Sciences, Macau University of Science

and Technology, Macau, China

³Planetary Science Institute, School of Earth Sciences, China University of Geosciences, Wuhan, China

Oral Session 13: Advanced ISAR Signal Processing and Information Acquisition

Time: 8: 00 – 10: 00, December 5, 2023 Place: Liangjiang Grand Ballroom 3

Chairs: Prof. Yong Wang, Harbin Institute of Technology, China

Prof. Xueru Bai, Xidian University, China

Prof. Ying Luo, Air Force Engineering University, China

8:00 INVERSE SYNTHETIC APERTURE RADAR IMAGING OF TARGET WITH COMPLEX MOTIONS

Yong Wang

Harbin Institute of Technology

8:15 SPARSE BAYESIAN LEARNING AND ITS DEEP NETWORK IMPLEMENTATION

Xueru Bai

Xidian University

8:30 RADAR IMAGING AND FEATURE EXTRACTION OF SPACE TARGETS

Shuanghui Zhang

National University of Defense Technology

8:45 THREE-DIMENSIONAL GEOMETRY RECONSTRUCTION OF THE SPACE TARGET UTILIZING SEQUENTIAL ISAR IMAGES

Lei Liu

Xidian University

C0665 A SBL-BASED UNROLLED DEEP NETWORK FOR HIGH-RESOLUTION

9:00 ISAR IAMGING

Jingyi Zhang 1*, Yujie Zhang 1, Xueru Bai 1

¹National Key Laboratory of Radar Signal Processing, Xidian University, Xi'an, China

D0728 THREE-DIMENSIONAL IMAGING BASED ON L-SHAPED ANTENNA

9:15 ARRAY WITH VORTEX ELECTROMAGNETIC WAVE

Jia Liang 1*, Yu-Dong Liu², Yi-Jun Chen³, Zi-Sen Qi¹, Ying Luo¹

¹Institute of Information and Navigation, Air Force Engineering University, Xi'an, China

²Department of Research and Development, China Academy of Launch Vehicle Technology, Beijing, China

³National Lab of Radar Signal Processing, Xidian University, Xi'an, China



D0778 A NOVEL 3-D GEOMETRY RECONSTRUCTION METHOD OF SPACE 9:30 TARGET BASED ON JOINT OPTICAL-AND-ISAR OBSERVATION

Wanting Zhou¹, Lei Liu^{1*}, Rongzhen Du¹, Yang Yang¹, Feng Zhou¹

¹Key Laboratory of Electronic Information Countermeasure and Simulation Technology

of Ministry of Education, Xidian University, Xi'an, China

D906 A 3-D IMAGING METHOD BASED ON PHASE-DERIVED TECHNOLOGY

9:45 **UNDER SQUINT MODEL**

> Kaifu Hou 1,2, Lixiang Ren 1,2*, Huayu Fan 1,3, Jishan Yan 1,2, Erke Mao 1,2 ¹Radar Research Lab, School of Information and Electronics, Beijing Institute of Technology, Beijing 100081, China

²Key Laboratory of Electronic and Information Technology in Satellite Navigation (Beijing Institute of Technology), Ministry of Education, Beijing 100081, China

³Yangtze Delta Region Academy of Beijing Institute of Technology, Jiaxing 314033,

China

Oral Session 14: Exploiting Diversities in Array Radar Signal Processing

Time: 8: 00 – 10: 00, December 5, 2023

Place: Gaoke Junior Ballroom 1

Chairs: Assoc. Prof. Lan Lan, Xidian University, China

Prof. Zhiguo Shi, Zhejiang University, China

Prof. Ercan Engin KURUOGLU, Tsinghua-Berkeley Shenzhen Institute /

ISTI - CNR, Italy

Assoc. Prof. Junhui Qian, ChongqingUniversity, China

8:00 INTEGRATED SENSING AND COMMUNICATION:

KEY TECHNIQUES AND EMERGING APPLICATIONS

Lei Huang

Shenzhen University

8:15 MAINLOBE JAMMING SUPPRESSION FOR COGNITIVE RADAR

Guolong Cui

University of Electronic Science and Technology of China

MSE LOWER BOUND FOR MULTI-SOURCE DOA ESTIMATION: FROM 8:30 CRAMÉR-RAO TO ZIV-ZAKAI

Zhiguo Shi

College of Information Science and Electronic Engineering, Zhejiang University

8:45 BISTATIC MIMO DFRC SYSTEM WAVEFORM DESIGN VIA SYMBOL DISTANCE/DIRECTION DISCRIMINATION

Junli Liang

School of Electronics and Information, Northwestern Polytechnical University, China

9:00 MIMO MULTIFUNCTION RF SYSTEMS: FUNDAMENTAL LIMITS AND WAVEFORM DESIGN

Bo Tang

National University of Defense Technology

9:15 CONTROL AND UTILIZATION OF RANGE-DEPENDENT BEAMPATTERN WITH WAVEFORM DIVERSE ARRAY RADARS

Lan Lan

Xidian University

A0479 JOINT DESIGN OF THE TRANSMIT AND RECEIVE BEAMFORMING VIA

9:30 **ADMM FOR LPI RADAR**

Pengcheng Gong ^{1,2}, Zhuoyu Zhang ¹, Xu Cheng ¹, Yuntao Wu ¹, Yingxi Ding ² ¹School of Computer Science and Engineering, Wuhan Institute of Technology, Wuhan 430205, China

²School of Electrical and Electronic Engineering, Hubei University of Technology, Wuhan 430068, China

C0274 JOINT DESIGN OF THE TRANSMIT AND RECEIVE BEAMFORMING VIA

9:45 NON-ITERATIVE OPTIMIZATION FOR MIMO RADAR

Yujia Li 1 , Xiaolin Du 1* , Mengjiao Tang 2 , Guolong Cui 3 , Yao Rong 2 1 Computer and Control Engineering, Yantai University, Yantai, China

²Yunnan Key Laboratory of Statistical Modeling and Data Analysis, Yunnan University, Kunming, China

³Information and Communication Engineering, University of Electronic Science and Technology of China, Chengdu, China

Oral Session 15: Intelligent and Real-time Understanding and Processing for Earth-Observation Remote Sensing Tasks

Time: 8: 00 - 10: 00, December 5, 2023

Place: Meeting Room 1

Chairs: Prof. Lan Du, Xidian University, China

Assistant Prof. Hao Shi, Beijing Institute of Technology, China Assistant Prof. Yuqi Han, Beijing Institute of Technology, China

8:00 SIMULTANEOUS LOCALIZATION AND IMAGING WITH

MULTIROTOR-BORNE MINISAR

Feng Xu

School of Information Science and Technology, Fudan University

8:15 SCATTERING CHARACTERISTIC-AWARE FULLY POLARIZED SAR SHIP

DETECTION

Gui Gao

Southwest Jiaotong University

8:30 BRIDGING THE GAP: INTEGRATING SAR AND OPTICAL DATA FOR ROBUST CLASSIFICATION

Zenghui Zhang

Shanghai Jiao Tong University



SAR IMAGE PROCESSING BASED ON FEATURE LEARNING 8:45

Shuang Wang Xidian University

C0130 SIAMSTO: A NOVEL METHOD FOR OBJECT TRACKING WITH

SATELLITE VIDEOS 9:00

Li Bai¹, Yaowen Li¹, Yu Liu^{2*}, Zhizhuo Jiang¹

¹Tsinghua Shenzhen International Graduate School, Tsinghua University, Shenzhen,

²Department of Electronic Engineering, Tsinghua University, Beijing, China

C0361 RESEARCH ON SAR IMAGE MATCHING BASED ON SAR-HARRIS

9:15 DETECTOR AND ADAPTIVE LOCALLY-AFFINE MATCHING

Guanghui Wu 1,2,3, Hao shi 1,2,3, Fan Chen 1,2, Hongxin Pan 1,2,3, Liang Chen 1,2* ¹Radar Research Lab, School of Information and Electronics, Beijing Institute of Technology, Beijing, China

²Beijing Key Laboratory of Embedded Real-time Information Processing Technology, Beijing, China

³Beijing Institute of Technology Chongqing Innovation Center, Chongqing, China

OPTICAL KNOWLEDGE ASSISTED UNSUPERVISED CROSS-DOMAIN SAR C0448

9:30 TARGET DETECTION

Yu Shi ¹, Lan Du ^{1*}, Yuchen Guo ², Yuang Du ¹

¹National Key Laboratory of Radar Signal Processing, Xidian University, Xi'an, China ²Academy of Advanced Interdisciplinary Research, Xidian University, Xi'an, China

C0981 KD-NET: A NOVEL KNOWLEDGE- AND DATA-DRIVEN NETWORK FOR

9:45 SAR TARGET RECOGNITION WITH LIMITED DATA

Ruonan Wang 1, Zhaocheng Wang 1*, Guang Zhang 1, Hailong Kang 2,3, Feng Luo 2,3 ¹School of Electronics and Information Engineering, Hebei University of Technology, Tianjin 300401, China

²Hangzhou Institute of Technology, Xidian University, Hangzhou 311200, China

³National Key Laboratory of Radar Signal Processing, Xidian University, Xi'an 710071, China

Oral Session 16: MIMO Radars: Systems and Signal Processing

Time: 8: 00 – 10: 00, December 5, 2023

Place: **Meeting Room 2**

Chairs: Dr. Jianping Wang, Delft University of Technology, Netherlands

A CLOSED-FORM SOLUTION FOR TARGET LOCALIZATION AND CLOCK A0238

8:00 REFINEMENT IN DISTRIBUTED MIMO RADAR SYSTEMS UNDER

INACCURATE CLOCK SYNCHRONIZATION

Haibo Song*, Jie Wang, Fu Yuan, Guofu Wu, Caizhi Fan

College of Aerospace Science and Engineering,

National University of Defense Technology, Changsha, China

A0630 REFINED COHERENT PARAMETERS ESTIMATION BASED ON

ITERATIVECHIRP-Z TRANSFORM FOR DCAR ON MOVING PLATFORMS 8:10

Dingsen Zhou ¹, Minglei Yang ^{1*}, Hao Lian ¹, Teng Ma ¹, Jinyi Bao ¹, Zhou Ye ², and Guanghui Xu²

¹National Key Laboratory of Radar Signal Processing, Xidian University, Xi'an, China ²Shanghai Institute of Aerospace Electronic and Communication Equipment, Shanghai, China

RESEARCH AND VERIFICATION STUDY ON AIRBORNE DISTRIBUTED A0767

COHERENCE-SYNTHETIC APERTURE RADAR 8:30

Dongming Zhou ^{1,2}, Tianhang Wu ², Zhongwei Liu ^{2,3*}, Yaodong Zhang ²,

Xiaochuan Liu², Quanhua Liu¹, Hongwei Gao²

¹Radar Research Lab, School of Information and Electronics, Beijing Institute of Technology, Beijing 100081, China

²Beijing Institute of Radio Measurement, Beijing 100039, China

³School of Electronic and Information Engineering, Beihang University, Beijing, China

JOINT EGO-MOTION ESTIMATION AND 3D IMAGING FOR A0967

8:45 FORWARD-LOOKING REGION USING AUTOMOTIVE RADAR

Sen Yuan 1*, Francesco Fioranelli 1, Alexander Yarovoy 1

¹Department of Microelectronics, Delft University of Technology, Delft, The Netherlands

B0716 AN ARRAY CALIBRATION METHOD BASED ON ITERATIVE WEIGHTED LEAST SQUARES IN RADIO ASTRONOMY 9:00

Bowen Cai¹, Xinliang Chen ^{123*}, Yue Li ¹², Rui Zhu ¹, Quanhua Liu ¹³ ¹Key Laboratory of Electronic and Information Technology in Satellite

Navigation(Beijing Institute of Technology), Ministry of Education, Beijing 100081, China

²Yangtze Delta Region Academy of Beijing Institute of Technology, Jiaxing 314019,

³Chongqing Innovation Center, Beijing Institute of Technology, Chongqing 401135, China

AN EFFICIENT WAVEFORM DESIGN ALGORITHM FOR TRANSMIT C0612

ENERGY FOCUSING AND DOA ESTIMATION WITH COLOCATED MIMO 9:15 **RADAR**

Jiong Xiao¹, Wenjun Wu¹, Hai Wang¹, Bo Tang^{1*}

¹College of Electronic Engineering, National University of Defense Technology, Hefei, China

C0894 SUPER-RESOLUTION TARGET LOCALIZATION BY FUSING SIGNALS

9:30 FROM MULTIPLE MIMO FMCW AUTOMOTIVE RADARS

Jiadi Zhang, Jianping Wang, Alexander Yarovoy

Microwave Sensing, Signals and Systems (MS3)

Delft University of Technology (TU Delft), Delft, the Netherlands



Oral Session 17: Intelligent Optical Signal Processing

Time: 8: 00 - 10: 00, December 5, 2023

Place: **Meeting Room 3**

Chairs: Prof. Liheng Bian, Beijing Institute of Technology, China

Prof. Weifeng Zhang, Beijing Institute of Technology, China

Prof. Lawrence Chen, McGill University, Canada

8:00 MICROWAVE PHOTONIC DISCRETE-FREQUENCY PROCESSING

Yitang Dai

Beijing University of Posts and Telecommunications

PHOTONIC GENERATION OF WIDEBAND RADAR WAVEFORMS BASED 8:15

ON OPTOELECTRONIC OSCILLATOR

Bin Wang

Beijing Institute of Technology

C0228 SMSP INTERFERENCE SUPPRESSION METHOD BASED ON

8:30 TIME-DOMAIN INTERFERENCE MATCHING

Xiaoge WANG ¹, Hui CHEN ^{1*}, Yongzhe ZHU ¹, Mengyu NI ^{1,2}, Wei SHEN ¹, Yiheng ZHOU³, Ming HOU¹

¹Key Research Laboratory, Early Warning Academy, Wuhan, China

²Unit 93209 of the PLA, Beijing, China ³Unit 96943 of the PLA, Beijing, China

C0347 ISING FORMULATION AND RECURRENT ALGORITHM FOR BINARY

8:45

WEIGHT BEAMFORMING Shikang Li 1,2,3* , Rentuo Tao 1,2,3 , Xianzhe xu 1,2,3 , Yawei Chen 1,2,3 , Yuhao Yang 1,2,3

¹Nanjing Research Institute of Electronics Technology, Nanjing, China ²Key Laboratory of IntelliSense Technology, CETC, Nanjing, China

³Jiangsu Provincial Key Laboratory of Detection and Perception Technology, Nanjing,

China

C0914 SPACE TARGET IMAGE DEBLURRING VIA ADAPTIVE MOTION KERNEL

9:00 **LEARNING**

Zhou Zhixing, Yang Zhixiong, Jing-Yuan Xia*, and Shuanghui Zhang College of Electronic Science National University of Defense Technology,

109 Deya Road Kaifu District, Changsha, China

D0459 ACCURACY AND INFLUENCING FACTORS ANALYSIS OF TREE HEIGHT

9:15 EXTRACTION FOR DIFFERENT TREE SPECIES BASED ON UAV REMOTE **SENSING**

Yan Li¹, Lv Zhou ^{1,2*}, Bangding Wei¹

¹College of Geomatics and Geoinformation, Guilin University of Technology, Guilin, China

²Hubei LuoJia Laboratory, Wuhan, China

F0078 AN IMPROVED FMCW SYNTHETIC APERTURE LADAR IMAGING

9:30 **ALGORITHM**

Ruihua Shi 1,2, Gen Sun 3, Chong Song 1,2, Maosheng Xiang 1,2,

Yinshen Wang 1*, Bingnan Wang 1

¹Aerospace Information Research Institute, Chinese Academy of Sciences, Beijing 100094. China

²University of Chinese Academy of Sciences, Beijing 100049, China

³Shanghai Aerospace Electronic Technology Institute, Shanghai 201109, China

F0160 FREQUENCY-CONVERTED INJECTION-LOCKED OPTOELECTRONIC

9:45 OSCILLATOR BASED ON DELAY MATCHING

Zhihao Tang¹, Di Peng ^{1,2,3*}, Songnian Fu ^{1,2,3}, Yuwen Qin ^{1,2,3}

¹Institute of Advanced Photonics Technology, School of Information Engineering,

Guangdong University of Technology, Guangzhou, China

²Key Laboratory of Photonic Technology for Integrated Sensing and Communication, Ministry of Education of China, Guangdong University of Technology, Guangzhou, China

³Guangdong Provincial Key Laboratory of Information Photonics Technology, Guangdong University of Technology, Guangzhou, China

Oral Session 18: Advanced Radar Target Tracking and Recognition Algorithm

Time: 8: 00 - 10: 00, December 5, 2023

Place: Meeting Room 5

Chairs: Dr. Huayu Fan, Beijing Institute of Technology, China

Dr. Shaoqiang Chang, Beijing Institute of Technology, China

Prof. Yinghui Quan, Xidian University, China

8:00 MULTI-FRAME DETECTION AND TRACKING FOR RADAR LOW

OBSERVABLE TARGETS

Wei Yi

University of Electronic Science and Technology of China

8:15 RESEARCH ON RADAR DETECTION OF HYPERSONIC TARGET

Jibin Zheng

Xidian University

D0338 MULTI-VIEW SAR TARGET RECOGNITION BASED ON MODIFIED

8:30 CONVOLUTIONAL RANDOM VECTOR FUNCTIONAL LINK NETWORK

Qijun Dai¹, Weiyong Tong², Gong Zhang^{1*}, Biao Xue¹, Su Liu³

¹Key Laboratory of Radar Imaging and Microwave Photonics, Ministry of Education,

Nanjing University of Aeronautics and Astronautics, Nanjing, China

²Nanjing Marine Radar Institute, No. 30, Changqing Street, Nanjing, China

³School of Software Engineering, Chongging University of Posts and

Telecommunications

Chongqing, China.



C0384 DISTRIBUTED JOINT SENSOR REGISTRATION AND

8:45 RESOLVABLE-GROUP TARGET TRACKING BASED ON HYPERGRAPH MATCHING THEORY

Guchong Li 1, Gang Li 2*, You He 2,3

¹School of Automation, Northwestern Polytechnical University, Xi'an, China ²Department of Electronic Engineering, Tsinghua University, Beijing, China

³Institute of Information Fusion, Naval Aviation University, Yantai, China

C0440 DRP CLASSIFIER FOR MULTI-CLASS TARGET RECOGNITION

9:00 Guojian Yang, Han Lei*

School of Mechatronical Engineering, Beijing Institute of Technology, Beijing, China

C0599 IMPROVING PERFORMANCE WITH FEATURE ENHANCEMENT AND

9:15 RANKING CONSTRAINTS FOR RADAR-BASED HUMAN ACTIVITY RECOGNITION

Yi Zhou, ^{1,2,3,5}, Miguel López-Benítez ⁵, Limin Yu ^{2*}, Yutao Yue ^{134*}
¹Institute of Deep Perception Technology, JITRI, Wuxi 214000, China

²School of Advanced Technology, Xi'an Jiaotong-Liverpool University, Suzhou 215123, China

³XJTLU-JITRI Academy of Industrial Technology, Xi'an Jiaotong-Liverpool University, Suzhou 215123, China

⁴Department of Mathematical Sciences, University of Liverpool, Liverpool L69 7ZX, UK

⁵Department of Electrical Engineering and Electronics, University of Liverpool, Liverpool L69 7ZX, UK

C0729 COMBINED CORNER REFLECTOR ARRAY INTERFERENCE

9:30 RECOGNITION BASED ON IMPROVED TCN AND DGRU

Yunzhu Wang ^{1,2}, Xiaoying Deng ^{1,2}, Jian Dong ^{1,2,*},

Zhichun Zhao ^{1,2}, Yang Liu ³, Xiongjun Fu ^{1,2,**}
¹School of Integrated Circuits and Electronics, Beijing Institute of Technology,

100081, Beijing, China

²Tangshan Research Institute of BIT, 063015, Tangshan, Hebei, China

³Beijing Institute of Remote Sensing, 100854, Beijing, China

C0984 AN INTERFERENCE SUPPRESSION ALGORITHM BASED ON 9:45 TIME-FREQUENCY FEATURES

Lining Duan ^{1,2,3}, Yaojun Wu ^{1,2,3}, Ningjie Xiao ^{1,2,3}, Benwang Peng ^{1,2,3}, Yinghui Ouan ^{1,2,3*}

¹School of Electronic Engineering, Xidian University, Xi'an 710071, China;

²Xi'an Key Laboratory of Advanced Remote Sensing, Xi'an 710071, China;

³Key Laboratory of Collaborative Intelligence Systems, Ministry of Education, Xidian University, Xi'an 710071, China;

Oral Session 19: Spaceborne SAR System and Signal Processing

Time: 10: 15 – 12: 15, December 5, 2023 Place: Liangjiang Grand Ballroom 3

Chairs: Assoc. Prof. Carlos López-Martínez, Universitat Politècnica de Catalunya,

Spanish

Prof. Fan Zhang, Beijing University of Chemical Technology, China Assoc. Prof. Yan Wang, Beijing Institute of Technology, China

10:15 SPACEBORNE SAR IMAGING OF SHIP TARGET WITH COMPLEX

MOTIONS

Yong Wang

Harbin Institute of Technology

10:30 IMAGE QUALITY ENHANCEMENT FOR HIGH-RESOLUTION

SPACEBORNE SAR WITH AZIMUTHAL MULTIPLE ANGLE OBSERVATION

Jie Chen

Beihang University

10:45 SPACEBORNE SPARSE SAR MODE DESIGN AND PERFORMANCE

ANALYSIS

Hui Bi

Nanjing University of Aeronautics and Astronautics

11:00 RESEARCH ON KEY TECHNOLOGIES OF REFINED PROCESSING OF SAR SATELLITE OCEAN OBSERVATION DATA

Bing Han

Aerospace Information Research Institute, Chinese Academy of Sciences

11:15 SPACEBORNE SAR TERRAIN MATCHING CURVED IMAGING

Yan Wang

Beijing Institute of Technology

11:30 PHYSICAL SCATTERING MECHANISM BASED CLASSIFICATION FOR SPACE-BORNE SAR IMAGES

Junjun Yin

University of Science and Technology Beijing

11:45 NEW SPACEBORNE SYSTEM DETECTION TECHNOLOGY FOR

TWO-DIMENSIONAL OCEAN SURFACE VELOCITY VECTORS

MEASUREMENT

Lei Liu

Institute of Remote Sensing Satellites (IRSS) of the China Academy of Space Technology (CAST)

12:00 DEVELOPMENT AND REFLECTION ON SPACE-BASED INSAR

Aifang Liu

Nanjing Research Institute of Electronics Technology



Oral Session 20: Surface Deformation Monitoring Systems and Signal Processing

Time: 10: 15 – 12: 15, December 5, 2023

Place: VIP Reception Room

Chairs: Assoc. Prof. Feifeng Liu, Beijing Institute of Technology, China

Assoc. Prof. Ling Chang, University of Twente, The Netherlands

10:15 LONG-TIME COHERENT INTEGRATION AND MOTION PARAMETERS

ESTIMATION OF RADAR MANEUVERING WEAK TARGET

Qilei Zhang

National University of Defense Technology

D0212 INSAR PHASE UNWRAPPING METHOD BASED ON NEURAL NETWORK

10:30 AND NESTEROV ACCELERATED GRADIENT OPTIMIZATION

Yuejuan Chen 1,2 , Cong Ding 1,2 , Pingping Huang 1,2* , Siai Du 1,2 , Yaolong Qi 1,2 , Weixian Tan 1,2 , Wei Xu 1,2 , Bo Yin 2,3

¹College of Information Engineering, Inner Mongolia University of Technology, Hohhot 010080, China

²Inner Mongolia Key Laboratory of Radar Technology and Application, Hohhot 010051, China

³College of Resource and Environmental Engineering, Inner Mongolia University of Technology, Hohhot 010051, China

A802 HIERARCHICAL ADAPTIVE GATE ARRAY-BASED KALMAN FILTER

10:45 FOR MULTISENSOR INTEGRATED NAVIGATION SYSTEM

Zihuan Hao^{1,2}, Jian Li^{1,3*}, Ruiqi Cheng^{1,3}, Jieqiong Wu^{1,2}, Si Sun^{1,2}

¹Radar Research Lab, School of Information and Electronics, Beijing Institute of Technology, Beijing, China

²Key Laboratory of Electronic and Information Technology in Satellite Navigation (Beijing Institute of Technology), Ministry of Education, Beijing, China

³Advanced Technology Research Institute, Beijing Institute of Technology, Jinan, China

C0810 DESIGN AND IMPLEMENATION OF GNSS-INBSAR REAL-TIME

11:00 PREPROCESSING SYSTEM BASED ON SOC

Liang Chen 1,3 , Jian Li 1,2* , Xiaozhi Li 1,2 , Jieqiong Wu 1,2 , Dongqing Yang 1,3

¹Radar Research Lab, School of Information and Electronics, Beijing Institute of Technology, Beijing, China

²Key Laboratory of Electronic and Information Technology in Satellite

Navigation(Beijing Institute of Technology), Ministry of Education, Beijing, China ³Advanced Technology Research Institute, Beijing Institute of Technology, Jinan, China

D0257 EVALUATION OF THE DEFORMATION MEASUREMENT EFFICACY OF

11:15 GNSS-BASED INBSAR IN VEGETATED AREAS: TRIALS INITIATION

X i i yue Zeng ¹², Feifeng Liu ^{12*}, Di Yao ¹, Jiahao Gao ¹², Zhixiang Xu ¹² ¹School of Information and Electronics, Beijing Institute of Technology, Beijing, China ²Key Laboratory of Electronic and Information Technology in Satellite Navigation (Beijing Institute of Technology), Ministry of Education, Beijing 100081, China



D0398 AN AUTOFOCUS FRAMEWORK BASED ON COMBINATION OF

11:30 PARA-METRIC AND NONPARAMETRIC METHODS FOR STRIPMAP SAR

Fatong Zhang, Yaowen Fu * , Wei Yang, Wenpeng Zhang, Ruofeng Yu, Shangqu Yan College of Electronic Science and Technology, National University of Defense Technology , Changsha, China

F0838 A MAP CONSTRUCTION AND MAINTENANCE FRAMEWORK FOR

11:45 LONG-TERM NAVIGATION BASED ON LIDAR

Ruiqi Cheng 1,2 , Jian Li $^{1,2\,*}$, Fei Guo 1,2 , Zihuan Hao 1,2 ,

Jieqiong Wu 1,2, Dongqing Yang 3

¹Radar Research Lab, School of Information and Electronics, Beijing Institute of Technology, Beijing 100081, China

²Key Laboratory of Electronic and Information Technology in Satellite Navigation (Beijing Institute of Technology), Ministry of Education, Beijing 100081, China ³Advanced Technology Research Institute, Beijing Institute of Technology, Jinan 250300, China

D0252 PRELIMINARY RESULTS OF GNSS-INBSAR DEFORMATION

12:00 RETRIEVAL USING BEIDOU MEO REPEATED-ORBIT SEQUENCE

Chenghao Wang1,2, Feifeng Liu1,2*, Runze Shang1,2, Xiyue Zeng1,2, Cheng Hu1,2 1Radar Research Laboratory, School of Information and Electronics, Beijing Institute of Technology, 100081,Beijing, China

2Key Laboratory of Electronic and Information Technology in Satellite Navigation (Beijing Institute of Technology), Ministry of Education, 100081, Beijing, China

Oral Session 21: Advanced SAR Imaging and Target Recognition using Intelligent Technology

Time: 10: 15 – 12: 15, December 5, 2023

Place: Meeting Room 1

Chairs: Assoc. Prof. Gang Xu, Southeast University, China

Prof. Guangcai Sun, Xidian University, China

Dr. Linging Luo, Lawrence Berkeley National Laboratory, USA

10:15 HYBRID SPARSE SAR IMAGING ALGORITHM

Zhiqi Gao

Inner Mongolia University of Technology

10:30 EXPLORATION OF ADVANCED SAR IMAGING MODES

Wensheng Chang

Nanjing Research Institute of Electronics Technology

10:45 AN ACCURATE PROCESSING FRAMEWORK FOR AIRBORNE VERY-HIGH-RESOLUTION STRIPMAP SAR: MOTION COMPENSATION

AND ESTIMATION

Zhen Dong

National University of Defense Technology (NUDT)

58



11:00 REFOCUSING SPATIAL-VARIANT DEFOCUSED SAR IMAGES OF 3D SWING SHIPS

Xiangguang Leng

College of Electronic Science and Technology, National University of Defense

Technology

C0019 AN ADDITION NETWORK WITH RESNET FOR FINE-GRAINED VISUAL

11:15 CLASSIFICATION IN SAR IMAGES

Hongren Chen 1*, Daiyin Zhu 1, Di Wu 1, Jiawei Huang 1, Jiming lv 1

¹College of Electronic and Information Engineering, Nanjing University of Aeronautics

and Astronautics, Nanjing, China

C0108 A SELF-SUPERVISED CONTRASTIVE LEARNING METHOD FOR

11:30 OUT-OF-DISTRIBUTION DETECTION IN SAR IMAGES

Mingyao Chen ¹, Jingyuan Xia ¹, Tianpeng Liu ^{1*}, Yongxiang Liu ¹National University of Defense Technology College of Electronic Science

Changsha, Hunan, China

C0431 APPLICATION OF SWIN TRANSFORMER FOR SAR ATR UNDER LIMITED

11:45 TRAINING DATA

Siyi Luo, Chenwei Wang, Yulin Huang, Jifang Pei, Weibo Huo, Yin Zhang,

Haiguang Yang, and Jianyu Yang

School of Information and Communication Engineering

University of Electronic Science and Technology of China, Chengdu, China

D0644 DATA-DRIVEN SAR IMAGE RECONSTRUCTION METHOD USING ADMM

12:00 WITH DEEP PLUG-AND-PLAY PRIORS

Ziwen Wang 1*, Yangkai Wei 1, Zegang Ding 1,2, Xueting Shan 1, Yifan Wu 1

¹School of Information and Electronics, Beijing Institute of Technology, Beijing, China ²Beijing Key Laboratory of Embedded Real-Time Information Processing Technology, Beijing, China

Oral Session 22: LuTan-1: Processing and Applications

Time: 10: 15 – 12: 15, December 5, 2023

Place: Meeting Room 2

Chairs: Dr. Tao Li, Land Satellite Remote Sensing Application Center, Ministry of Natural

Resources, China

Prof. Yongsheng Li, National Institute of Natural Hazards, Ministry of Emergency

Management of China, China

Dr. Yanyang Liu, Shanghai institute of satellite engineering, China

G669 DEFORMATION FIELD PRODUCTS GENERATED USING LU TAN-1

10:15 **OVER CHINA**

Tao Li¹, Xinming Tang ^{1*}, Xiang Zhang ¹, Xuefei Zhang ¹,

Jing Lu¹, Tan Li^{2,1}, Xiaofeng Qiu^{2,1}

¹Land Satellite Remote Sensing Application Center, MNR, Beijing, China

²Beijing SatImage Information Technology Co., Ltd, Beijing, China

D0910 DYNAMIC MONITORING OF MINING SUBSIDENCE USING LT-1DINSAR

10:30 **DATA IN DATONG**

Liuru Hu 1,2,3, Xinming Tang 2, Roberto Tomás 1, Tao Li 2*, Jing Lu 2,

Xiang Zhang ², Xuefei Zhang ², Tan Li ², Dongxia Fu ³

¹Dpto. de Ingeniería Civil, Escuela Politécnica Superior de Alicante, Universidad de Alicante, Alicante, Spain.

²Land Satellite Remote Sensing Application Center (LASAC), Ministry of Natural Resources of P.R. China, Beijing, China.

³The First Topographic Surveying Brigade of the Ministry of Natural Resources of the People's Republic of China, Xi'an 710054, China.

THE FIRST DEMONSTRATION OF DEM GENERATION USING STEREO D0987

10:45 SAR TECHNIQUE WITH ASCENDING AND DESCENDING LUTAN-1 SAR **DATA**

Kui Liu¹, Changcheng Wang ^{1*}, Bei An¹, Huacan Hu¹, Jie Wan¹

¹the School of Geosciences and Info-Physics, Central South University, Changsha, China

A0657 FIRST STUDY OF LT-1 SAR SATELLITE FOR ROCK GLACIER

11:00 DEFORMATION MONITORING OVER TIBETAN PLATEAU PREGLACIAL **ENVIRONMENT**

Xuefei Zhang ¹, Tao Li ¹, Xiang Zhang ¹, Xiaoqing Zhou ¹,

Jing Lu ¹, Liuru Hu ¹, Xueguang Zhang ^{2*}

¹Land Satellite Remote Sensing Application Center, Ministry of Natural Resources, Beijing, China.

²Yunnan Construction Investment First Survey Design Co. Ltd., Kunming, China.

AZIMUTH AMBIGUITY SUPPRESSION FOR SINGLE LOOK COMPLEX C0878

11:15 IMAGE BASED ON BLOCK SPARSE REPRESENTATION

Jieshuang Li¹, Mingliang Tao^{*1}, Tao Li², Chuheng Tang³, Yanyang Liu³, Ling Wang 1

¹Northwestern Polytechnical University, Xi'an, China, 710072

²The Land Satellite Remote Sensing Application Center, Ministry of Natural Resources of P.R. China, Beijing, China, 100048

³Shanghai Satellite Engineering Institute, Shanghai, China, 201108

QUALITY VALIDATION OF L-BAND SAR IMAGERY BASED ON POINT D0829

11:30 AND DISTRIBUTED TARGETS

Huijuan Li, Heng Zhang *, Qi Chen, Yongpeng Gao, Xiaoyu Shi, Lifeng Zhang China Siwei Surveying and Mapping Technology Co., Ltd, Beijing, China

D0947 LANDSAR SOFTWARE TESTING METHOD FOR LU TAN-1 SAR

11:45 STANDARD PRODUCT GENERATION IN NATURAL

RESOURCE MONITORING

Jing Lu¹, Xiaoqing Zhou¹, Tao Li¹, Xiang Zhang¹, Xuefei Zhang¹,

Tan Li², Xiaofeng Qiu², Liuru Hu^{1,3}

¹Land Satellite Remote Sensing Application Center, MNR, China

²Beijing SatImage Information Technology Co.,Ltd., Beijing 100048, China

³Universidad de Alicante, Spain



G064 STUDY ON TIMELINESS EXTERNAL DEM FOR OPEN-PIT MINING AREA

12:00 **DEFORMATION MONITORING USING LUTAN-1 SAR DATA**

Xiang Zhang ^{1*}, Xinming Tang ¹, Tao Li ¹, Hui Zhao ², Xiaoqing Zhou ¹, Yaozong Xu ¹, Xuefei Zhang ¹

¹Land Satellite Remote Sensing Application Center, MNR, Beijing, China

²National Geomatics Center of China

Oral Session 23: Through the Medium Sensing and Applications

Time: 10: 15 – 12: 15, December 5, 2023

Place: **Meeting Room 3**

Chairs: Assistant Prof. Xiaolu Zeng, Beijing Institute of Technology, China

Prof. Guolong Cui, University of Electronic Science and Technology of China,

Prof. Youngwook Kim, Sogang University, Korean

10:15 LIFE SAFETY IS PROTECTED BY SCIENCE AND

TECHNOLOGY—MICRO-POWER ULTRA-WIDEBAND RADAR LIFE DETECTION TECHNOLOGY, EQUIPMENT AND ACHIEVEMENT

TRANSFORMATION

Buge Liang

School of Automation, Central South University

NLOS TARGETS DETECTION WITH RADAR 10:30

Guolong Cui

University of Electronic Science and Technology of China

SMART SENSING IN NLOS ENVIRONMENT 10:45

Xiaolu Zeng

Beijing Institute of Technology

DISTRIBUTED WIRELESS RADAR SYSTEM WITH APPLICATION TO A0103

THROUGH THE WALL RADAR 11:00

Yaxin Mu ^{1,2}, Xin Liu ^{3*}, Shengbo Ye ⁴, Haibin Zhu ^{1,2}

¹School of Information and Communication Engineering, Beijing Information Science and Technology University, Beijing 100101, China

²Key Laboratory of the Ministry of Education for Optoelectronic Measurement

Technology and Instrument, Beijing 100101, China

³State Key Laboratory of Space-Ground Integrated Information Technology, Beijing

Institute of Satellite Information Engineering, Beijing, 100095, China

⁴Key Laboratory of Electromagnetic Radiation and Detection Technology, Aerospace Information Research Institute, Chinese Academy of Sciences, Beijing 100190, China

C0498 REBAR CLUTTER SUPPRESSION METHOD BASED ON WEIGHTED

NUCLEAR NORM MINIMIZATION WITH RANDOM SVD 11:15

Ding Zhang 1,2,3, Yi Zhao 1, Haoyu Meng 1, Xiaodong Qu 1*, Xiaopeng Yang 1,2,3 ¹School of Information and Electronics, Beijing Institute of Technology, Beijing, China ²Key Laboratory of Electronic and Information Technology in Satellite Navigation (Beijing Institute of Technology), Ministry of Education, Beijing, China

³Yangtze Delta Region Academy of Beijing Institute of Technology, Jiaxing, China



HUMAN TARGET TRACKING METHOD BASED ON KERNELIZED C0664

CORRELATION FILTER AND INTERACTIVE MULTIPLE MODEL 11:30

Zeyu Ma 1,2, Ding Zhang 1,2, Shengshui Wang 3, Xiaodong Qu 1*, Xiaopeng Yang 1,2 ¹School of Information and Electronics, Beijing Institute of Technology, Beijing, China ²Yangtze Delta Region Academy of Beijing Institute of Technology, Jiaxing, China ³Novasky Technology Company Limited by Shares, Changsha, China

BUILDING STRUCTURE RECONSTRUCTION WITH UAV-BORNE G866

11:45 THROUGH-WALL RADAR

Xi Zhang 1,2, Shichao Zhong 1,2*, Xiaopeng Yang 1,2, Liangyong Tang 3 ¹School of Information and Electronics, Beijing Institute of Technology, Beijing, China ²Yangtze Delta Region Academy of Beijing Institute of Technology, Jiaxing, China ³Novasky Technology Company Limited by Shares, Changsha, China

G879 WALL CLUTTER SUPPRESSION FOR THROUGH-WALL RADAR ON

12:00 **HOVERING DRONE**

Yaru Shang 1,2, Shichao Zhong 1,2*, Xiaopeng Yang 1,2, Yugui He 3 ¹School of Information and Electronics, Beijing Institute of Technology, Beijing, China ²Yangtze Delta Region Academy of Beijing Institute of Technology, Jiaxing, China ³Novasky Technology Company Limited by Shares, Changsha, China

Oral Session 24: Integrated Sensing and Communication

Time: 10: 15 – 12: 15, December 5, 2023

Place: **Meeting Room 5**

Chairs: Prof. Le Zheng, Beijing Institute of Technology, China Prof. Zesong Fei, Beijing Institute of Technology, China

SPARSE SPECTRUM APERIODIC WAVEFORM DESIGN BASED ON C0158

10:15 RIEMANNIAN MANIFOLD OPTIMIZATION

Ruofeng Yu¹, Dan Li², Wei Yang¹, Yaowen Fu¹, Mengdi Bai¹

¹College of Electronic Science and Technology, National University of Defence

Technology, Changsha, China

²National Innovation Institute of Defence Technology; Academy of Military Science;

Beijing; China

C0375 WAVEFORM DESIGN FOR INTEGRATED SENSING AND

10:30 COMMUNICATION IN THE PRESENCE OF DRFM FORWARDING **INTERFERENCE**

Yu Zhou 1, Qiao Shi 2*, Zhengchun Zhou 2, Yang Yang 1

¹The School of Mathematics, Southwest Jiaotong University, Chengdu, China

²The School of Information Science and Technology, Southwest Jiaotong University,

Chengdu, China

F0190 JOINT DESIGN OF TRANSMIT WAVEFORM AND RECEIVE FILTER FOR

DUAL-FUNCTION RADAR-COMMUNICATION SYSTEMS 10:45

Congyue Jia¹, Hongtao Su¹*

¹National Key Laboratory of Radar Signal Processing, Xidian University, Xi'an, China



COOPERATIVE POWER ALLOCATION FOR RADAR AND F0288

COMMUNICATION BASED ON FIXED CONDITION OPTIMIZATION 11:00

Jie Tao¹, Zhenkai Zhang^{*1}, , Boon-Chong Seet ², Xiaoke Shang ¹

¹College of Ocean, Jiangsu University of Science and Technology, Zhenjiang, China ²Department of Electrical & Electronic Engineering, Auckland University of

Technology, Auckland, New Zealand

INTEGRATED SENSING AND COMMUNICATION SYSTEM BASED ON F0469

11:15 **BOK-SLFM SIGNAL**

Feifan Zhao ¹, Chen Miao ^{1*}, Wentao Zhang ¹, Yue Ma ¹, Wen Wu ¹

¹Key Laboratory of Near-Range RF Sensing ICs & Microsystems, Nanjing University of Science and Technology, Nanjing, China

PARAMETERS DECOUPLING AND ESTIMATION IN FRAC SYSTEM F0639

11:30 Mengjiang Sun ¹, Peng Chen ^{1*}, and Zhenxin Cao ¹

¹State Key Laboratory of Millimeter Waves, Southeast University, Nanjing 210096, China

F0913 JOINT LOCATION DESIGN AND RESOURCE ALLOCATION FOR

11:45 INTEGRATED SENSING AND SEMANTIC COMMUNICATION

Yuanhao Cui ¹, Weijie Yuan ¹, Sijie Ji ^{2*}, Hongming Zhang ³, Fan Liu ¹, Zhaohui Yang ⁴, and Zhouyi Wu ⁵

¹Southern University of Science and Technology, Shenzhen, China

²The University of Hong Kong, Hongkong, China

³Beijing University of Posts and Telecommunications, Beijing, China

⁴Zhejiang University, Hangzhou, China

⁵Zhejiang Lab, Hangzhou, China

Oral Session 25: Aerial Migration Observation Technologies and Applications

Time: 13: 00 – 15: 00, December 5, 2023

Place: **VIP Reception Room**

Chairs: Assoc. Prof. Rui Wang, Beijing Institute of Technology, China

Prof. Weiming Tian, Beijing Institute of Technology, China

C0081 A NEW FRAMEWORK FOR EXTRACTING AND USING POLARIZATION

INFORMATION FROM FULLY POLARIZED ENTOMOLOGICAL RADAR 13:00

Muyang Li 1,2, Sheng Liu 1,2,3, Rui wang 1,2,3*, Cheng Hu 1,2,3

¹The Radar Research Lab, School of Information and Electronics, Beijing Institute of Technology, Beijing 100081, China

²The Key Laboratory of Electronic and Information Technology in Satellite Navigation, Beijing Institute of Technology, Ministry of Education, Beijing 100081, China

³The Advanced Technology Research Institute, Beijing Institute of Technology, Jinan 250300, China



A TRACK ASSOCIATION ALGORITHM BASED ON MOTION DYNAMICS C0488 FEATURES IN ENTOMOLOGICAL RADAR 13:15

Biao Li 1,2,3, Hanzhe Liu 1,2,3, Tianran Zhang⁴, Jiong Cai 1,3 and Rui Wang 1,2,3*

¹The Radar Research Lab, School of Information and Electronics, Beijing Institute of Technology, Beijing 100081, China

²The Advanced Technology Research Institute, Beijing Institute of Technology, Jinan 250300, China

³Beijing Key Laboratory of Embedded Real-time Information Processing Technology, Beijing 100081, China

⁴Beijing Institute of Electronic System Engineering, Beijing 100854, China

IMPROVED CARDINALIZED PROBABILITY HYPOTHESIS DENSITY C0502

13:30 FILTER FOR MULTITARGET TRACKING USING FORMATION PRIORS Qi Jiang 1*, Jichuan Zhang 1, Na Ni 1, Rui Wang 123, Cheng Hu 123

¹Radar Research Lab, School of Information and Electronics, Beijing Institute of Technology, Beijing, China

²Advanced Technology Research Institute, Beijing Institute of Technology, Jinan, Shandong, China

³Beijing Key Laboratory of Real-time Information Processing Technology of Embedded, Beijing 100081, China

G066 A BIOLOGICAL ECHO IDENTIFICATION METHOD WITH SINGLE 13:45 POLARIZED WEATHER RADAR USING SUPER-PIXEL SEGMENTATION

Zujing Yan 1,2,4, Kai Cui 1,3,5, Jingmin Zhang 2, Rui Wang 1,4*, Cheng Hu 1,4, Jiaxing Liu², Duo Zhang², Zhuoran Sun^{1,4}, Huafeng Mao^{1,4}

¹Radar Research Laboratory, School of Information and Electronics, Beijing Institute of Technology, Beijing, China, 100081

²No. 208 Research Institute of China Ordnance Industries, Beijing, China, 100081

³Advanced Technology Research Institute, Beijing Institute of Technology, Jinan, China, 250300

⁴Beijing Key Laboratory of Embedded Real-time Information Processing Technology, Radar Research

Laboratory, School of Information and Electronic, Beijing Institute of Technology, Beijing, China, 100081

⁵School of Computer Sciences, Beijing Institute of Technology, Beijing, China, 100081

G229 EXPERIMENTAL VALIDATIONS OF INSECT SPECIES IDENTIFICATION 14:00 BASED ON FULLY-POLARIMETRIC RADAR MEASUREMENTS

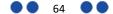
Fan Zhang 1,3 , Weidong Li 1,2,3* , Rui Wang 1,2,3 , Jiangtao Wang 1,3 , Zhibo Zhang 1,3 , Cheng Hu 1,2,3 , Wenhua Yu 4

¹Radar Research Lab, School of Information and Electronics, Beijing Institute of Technology, Beijing, China

²Advanced Technology Research Institute, Beijing Institute of Technology, Jinan, Shandong, China

³Key Laboratory of Real-Time Information Processing Technology of Embedded (Beijing Institute of Technology), Ministry of Education, Beijing, China

⁴Institute of Insect Sciences, College of Agriculture and Biotechnology, Zhejiang University, Hangzhou, China





G331 A DYNAMIC SHORT-RANGE ANIMAL MIGRATION FORECAST MODEL

14:15 BASED ON WEATHER RADAR NETWORK

Xuan Liu ^{1,3}, Kai Cui ^{1,2,4*}, Cheng Hu ^{1,3}, Rui Wang ^{1,3}, Huafeng Mao ^{1,3}, Dongli Wu ⁵ Radar Research Laboratory, School of Information and Electronics, Beijing Institute of Technology, Beijing, China, 100081

²Advanced Technology Research Institute, Beijing Institute of Technology, Jinan, China, 250300

³Beijing Key Laboratory of Embedded Real-time Information Processing Technology, Beijing, China, 100081

⁴School of Computer Sciences, Beijing Institute of Technology, Beijing, China, 100081 ⁵Meteorological Observation Centre of China, Meteorological Administration, Beijing, China, 100081

G360 EXPERIMENTAL VALIDATIONS OF INSECT 3D ORIENTATION

14:30 EXTRACTION BASED ON COOPERATIVE OBSERVATION FROM TWO VIEWS OF ENTOMOLOGICAL RADARS

Jiangtao Wang ¹, Weidong Li ^{1,2*}, Rui Wang ^{1,2}, Muyang Li ¹, Fan Zhang ¹, Cheng Hu ^{1,2} ¹Radar Research Lab, School of Information and Electronics, Beijing Institute of Technology, Beijing, People's Republic of China

²Advanced Technology Research Institute, Beijing Institute of Technology, Jinan, People's Republic of China

G495 ROBUST JOINT ASSOCIATION AND REGISTRATION UNDER LARGE

14:45 SENSOR BIAS

Na Ni ¹, Qi Jiang ^{1*}, Huafeng Mao ¹, Jichuan Zhang ¹, Rui Wang ¹²³, Cheng Hu ¹²³ ¹Radar Research Lab, School of Information and Electronics, Beijing Institute of Technology, Beijing, China

²Advanced Technology Research Institute , Beijing Institute of Technology, Jinan, Shandong, China

³Beijing Key Laboratory of Embedded Real-time Information Processing Technology, Beijing, China

Oral Session 26: Radar Imaging, Processing and Image Interpretation with Knowledge Guided Deep Learning Approaches

Time: 13: 00 – 15: 00, December 5, 2023

Place: Gaoke Junior Ballroom 1

Chairs: Prof. Mihai Dutcu, DLR, German

Assoc. Prof. Zhongling Huang, Northwestern Polytechnical University, China

Prof. Zhe Zhang, AIR, CAS, China

13:00 DOA ESTIMATION USING SPARSE ARRAYS: NONASYMPTOTIC THEORY AND ROBUST ALGORITHM

Zai Yang

Xi'an Jiaotong University

13:15 DEEP LEARNING BASED SAR SHIP DETECTION UNDER SEMI-SUPERVISION OR UNSUPERVISION

Lan Du

Xidian University

13:30 3D IMAGING PROCESSING TECHNOLOGY OF SMALL UAV ARRAY INSAR **BASED ON MICROWAVE VISION**

Xiaolan Oiu

Aerospace Information Research Institute, Chinese Academy of Sciences

INTELLIGENT SAR IMAGE INTERPRETATION IN COMPLEX SCENES: 13:45 KEY TECHNOLOGY AND APPLICATION METHODS

Xian Sun

Aerospace Information Research Institute, Chinese Academy of Sciences

14:00 RADAR SENSING IN ASSISTED LIVING: AN OVERVIEW

Julien Le Kernec University of Glasgow

C0456 GAUSSIAN DISTRIBUTION REPRESENTATION BASED KNOWLEDGE

14:15 DISTILLATION METHOD FOR ORIENTED SAR SHIP DETECTION

Fengyu Tong ¹, Jian Kang ^{1*}, Xi Chen ¹

¹School of Electronic and Information Engineering, Soochow University, 215006, Suzhou, China

E0690 SFDFNET: SINGLE-PATH FEATURE DEEP FUSION NETWORK FOR

14:30 FAST SEMANTIC SEGMENTATION OF SAR IMAGES IN BUILDING AREAS

Wenyi Zhang 1,2*, Xiangyu Dai 1,2,3, Oingwei Chu 1,2, Jiande Zhang 4,

Hao Ding 1,2, Guangzuo Li 1,2

¹Aerospace Information Research Institute, Chinese Academy of Sciences, Beijing, China

²Key Laboratory of Technology in Geo-Spatial Information Processing and Application System, Chinese Academy of Sciences, No. 9 Dengzhuang South Road, Beijing, China ³School of Electronic, Electrical and Communication Engineering, University of

Chinese Academy of Sciences, No. 19 Yuquan Road, Beijing, China

⁴QiLu Aerospace Information Research Institute, No. 44 Industry North Road, Jinan, China

SAR TARGET DISCRIMINATION BASED ON THE ENSEMBLE D0366

14:45 PROJECTION FEATURE

Dan Li $^{\rm 1}$, Yan Wang $^{\rm 2}$, Yong Li $^{\rm 1}$

¹ School of Electronics and Information, N orthwestern Polytechnical University, Xi'an, China

² AVIC Leihua Electronic Technology Research Institute, Wuxi, China

Oral Session 27: Bistatic/Multitatic Synthetic Aperture Radar

Time: 13: 00 – 15: 00, December 5, 2023

Place: **Meeting Room 1**

Prof. Junjie Wu, University of Electronic Science and Technology of China, China **Chairs:**

Dr. Zhichao Sun, University of Electronic Science and Technology of China, China



D151 TARGET SHADOW PROFILE RETRIEVAL FROM FSSR USING LEO

13:00 SATELLITES AS ILLUMINATORS OF OPPORTUNITY

Xi Shen, Defeng (David) Huang *

Department of Electrical, Electronic and Computer Engineering, The University of Western Australia, Perth, 6009, Australia

D0833 ANALYSIS OF SEA SURFACE VELOCITY VECTOR INVERSION ERROR

13:15 BASED ON MULTI-STATIC ATI-SAR

Huancheng Guo ¹, Zhibin Wang ², JiaHan Lou ¹, Lei Liu ², Fanyi Tang ¹, Xuemao Li ¹, Qi Zhang ¹, Zhenfang Li ^{1*}, Qingjun Zhang ²

¹National Key Laboratory of Radar Signal Processing, Xidian University, Xi 'an , China ²Country Institute of Remote Sensing Satellite, China Academy of Space Technology, Beijing, China;

A0290 A KNOWLEDGE-ASSISTED SPACE-TIME SPECTRUM COMPENSATION

13:30 METHOD FOR BISTATIC ARRAY RADAR CLUTTER

Chunyu Yu 1,2, Min Tian 1*, Guisheng Liao 1,2, Yu Li 3

¹Hangzhou Institute of Technology, Xidian University, Hangzhou, China

²National Key Laboratory of Radar Signal Processing, Xidian University, Xi'an, China

³Xi'an Institute of Space Radio Technology and National Key Laboratory of Science and Technology on Space Microwave, Xi'an, China

A0777 THE FUSION METHOD OF GB-MIMO RADAR IMAGES AND 3D POINT CLOUD

13:45 DATA BASED ON HIGH-PRECISION COORDINATE SYSTEM CONVERSION

Congrong Han ^{1*}, Yuhan Wen ¹, Zengshuo Zhang ¹, Weiming Tian ^{2,3} ¹Beijing Institute of Electronic System Engineering, Beijing, China

²Beijing Institute of Technology Chongqing Innovation Center, Chongqing 401120, China;

³Radar Research Lab, School of Information and Electronics, Beijing Institute of

Technology, Beijing 100081, China;

C0297 A HIGH-EFFICIENCY PARTITIONED INTEGRATION METHOD FOR

14:00 GNSS-BASED PASSIVE RADAR MOVING TARGET DETECTION

Tao Tang ¹, Pengbo Wang ^{1*}, Jie Chen ¹, Hongcheng Zeng ¹

¹School of Electronics and Information Engineering, Beihang University, Beijing, China

D0362 SAR TOMOGRAPHY IN URBAN AREAS: AN APPROACH BASED ON SPARSE

14:15 **SPECTRUM FITTING**

Jian Zhao ^{1,2}, Zhen Wang ^{1,2*}, Zegang Ding ^{1,2,3}, Tao Sun ^{1,2}, Zhizhou Chen ^{1,2}, Haolong Chen ^{1,2}, Tao Zeng ^{1,2,3}

¹Radar Research Lab, School of Information and Electronics, Beijing Institute of Technology, Beijing 100081, China

²Beijing Key Laboratory of Embedded Real-Time Information Processing Technology, Beijing Institute of Technology, Beijing 100081, China

³Chongqing Innovation Center, Beijing Institute of Technology, Chongqing 401331, China

D0421 DOPPLER STEERING METHOD BASED ON PITCH-YAW STEERING

14:30 **SEQUENCE**

Xinzhi Yao 1* Hongliang Lu 1 Jili Sun 1,2 Shuai Wang 1 Wen Sun 1

¹Qilu Aerospace Information Research Institute, Jinan 250000, China

²Aerospace Information Research Institute, Chinese Academy of Science, Beijing 100194, China



Oral Session 28: Advanced Radar Application: Geohazard Monitoring Technology

Time: 13: 00 – 15: 00, December 5, 2023

Place: Meeting Room 2

Chairs: Prof. Weiming Tian, Beijing Institute of Technology, China Prof. Rui Zhang, Southwest Jiaotong University, China

Prof. Weixian Tan, Inner Mongolia University of Technology, China

13:00 TECHNOLOGY AND APPLICATION OF CIRCULAR APERTURE

MICRO-DEFORMATION MONITORING RADAR

Weixian Tan

College of Information Engineering, Inner Mongolia University of Technology
TIME-SERIES INSAR MONITORING OF ENGINEERING GEOLOGICAL

HAZARDS IN SPECIAL SOIL SECTIONS OF RAILWAY CORRIDORS

Rui Zhang

13:15

Southwest Jiaotong University

13:30 A NOVEL PHASED ARRAY RADAR FOR GEOLOGICAL DISASTER MONITORING AND EARLY WARNING

Weiming Tian

School of information and electronics, Beijing Institute of Technology

A0372 ANALYSIS ON SPATIAL RESOLUTIONS OF LOW-FREQUENCY

13:45 ULTRAWIDEBAND WIDE BEAMWIDTH SAR

Xin Xie ^{1,4}, Jian Wang ², Yunkai Deng ^{3,4*}, Zhijun Yang ³, Weiming Tian ^{1,5} ¹Radar Research Lab, School of Information and Electronics, Beijing Institute of Technology, Beijing, China

² Beijing Building Research Institute Co., Ltd. of CSCEC, Beijing China

³Chongqing Innovation Center Beijing Institute of Technology, Chongqing, China

⁴Beijing Key Laboratory of Embedded Real-time Information Processing Technology, Beijing China;

⁵Advanced Technology Research Institute, Beijing Institute of Technology, Jinan 250300, China:

A0744 A MACHINE LEARNING BURNED AREA EXTRACTING METHOD BASED

14:00 ON DUAL-POLARIZATION SENTINEL-1 IMAGES

Age Shama 1 , Rui Zhang 1* Xin Bao 1 , and Jichao Lv 1

¹Faculty of Geosciences and Environmental Engineering, Southwest Jiaotong University, Chengdu, China

D0822 DEFORMATION INVERSION AND PREDICTION OF THE HONG

14:15 KONG-ZHUHAI-MACAO BRIDGE (HZMB) COMBINING INSAR AND ARIMA-PF MODEL

Xiaoqiong Qin ¹, Xiaotong Guo ¹*, Chisheng Wang ², Xuguo Shi ³, Linfu Xie ⁴ ¹School of Civil and Traffic Engineering & Underground Polis Academy, Shenzhen University, Shenzhen, China

²School of Architecture & Urban Planning, Shenzhen University, Shenzhen, China ³School of Geography and Information Engineering, China University of Geosciences, Wuhan, China

⁴Smart City Research Institute & School of Architecture and Urban Planning, Shenzhen University, China



G457 MONITORING AND ANALYSIS OF LANDSLIDE HAZARDS IN THE

14:30 MIAOWEI RESERVOIR AREA OF THE LANCANG RIVER BASED ON TIME SERIES INSAR TECHNOLOGY

Bangding Wei 1,2, Jianxiong Lao 1, Lv Zhou 1,2*, Yan Li 1

¹College of Geomatics and Geoinformation, Guilin University of Technology, Guilin, China

² Hubei LuoJia Laboratory, Wuhan, China

G480 AN IMPROVED METHOD FOR ROCKFALL DETECTION AND TRACKING

14:45 BASED ON VIDEO STREAM

Longyue Wang ¹, Songge Wang ¹, Xin Xie ¹, Yunkai Deng ^{1,2*}, Weiming Tian ^{3,4} ¹Radar Research Lab, School of Information and Electronics, Beijing Institute of Technology, Beijing, China

²Chongqing Innovation Center Beijing Institute of Technology, Chongqing, China ³Beijing Key Laboratory of Embedded Real-time Information Processing Technology, Beijing Institute of Technology, Beijing, China

⁴ Advanced Technology Research Institute, Beijing Institute of Technology, Jinan, China

Oral Session 29: From LEO SAR to GEO SAR: System and Application

Time: 13: 00 – 15: 00, December 5, 2023

Place: Meeting Room 3

Chairs: Prof. Andrea Monti-Guarnieri, Politecnico di Milano, Italy

Dr. Zhiyang Chen, Beijing Institute of Technology, China

F0021 A HEURISTIC DETECTOR FOR FORWARD SCATTER RADAR WITH

13:00 OPPORTUNISTIC SIGNALS FROM LEO SATELLITES

Defeng (David) Huang

Department of Electrical, Electronic and Computer Engineering

The University of Western Australia

35 Stirling Highway, Perth, WA 6009 Australia

A0804 FIRST VALIDATION OF OCEAN CURRENT MEASUREMENT BY

13:15 ALONG-TRACK INTERFEROMETRY MODE OF LUOJIA-2 SATELLITE

Weiya Kong $^{\rm 1}$, Maoqiang Jin $^{\rm 2}$, Dehua He $^{\rm 3}$, Feng Xiao $^{\rm 1}$, Yong Zhao $^{\rm 1}$, Shuhang Wang $^{\rm 1}$, Hanwei Sun $^{\rm 1*}$

¹Beijing Institute of Radio Measurement, Beijing 100039, China

²State Key Laboratory of information Engineering in Surveying, Mapping and Remote Sensing of Wuhan University, Wuhan, China

³Institute of Remote Sensing Satellites (IRSS) of the China Academy of Space

Technology (CAST), Beijing, China

D0925 SPACE-SURFACE BISTATIC SAR TOMOGRAPHY: A PROMISING

13:30 APPROACH FOR ACCURATE LOCAL 3D RECONSTRUCTION

Zhiyang Chen^{1,2*}, Yuanhao Li¹, Cheng Hu¹, Mihai Datcu³

¹School of Information and Electronics, Beijing Institute of Technology, Beijing, China

²Advanced Technology Research Institute, Beijing Institute of Technology, Jinan 250300, China

³CEOSpaceTech, University Politehnica of Bucharest, Bucharest 050663, Romania



C0005 A NOVEL RANGE AND AZIMUTH SCALING TRANSFORM FOR SQUINT

SPOTLIGHT SAR IMAGING WITH DECHIRP-ON-RECEIVE 13:45

Baomin Gu 1*, Daiyin Zhu 1, Cheng Chen 1, Fangning Li 1

¹Nanjing University of Aeronautics and Astronautics, Nanjing, China

D0207 A HIGH-PRECISION PLATFORM POSITIONING METHOD BASED ON

INSAR INTERFEROGRAM MATCHING 14:00

Lanyu Li 1,2 , Yachao Wang 1* , Bingnan Wang 1 , Maosheng Xiang 1

¹National Key Laboratory of Microwave Imaging Technology, Aerospace Information

Research Institute, Chinese Academy of Sciences, Beijing 100190, China

²School of Electronic, Electrical and Communication Engineering, University of

Chinese Academy of Sciences, Beijing 100049, China

D0696 REFOCUSING OF MOVING SHIPS BASED ON DEEP LEARNING

14:15 FOR HIGH ALTITUDE PLATFORM SAR

Jiacheng Yang ¹, Xichao Dong ², Chang Cui ^{2*}

¹Beijing Institute of Technology Chongqing Innovation Center, Chongqing, China ²School of Information and Electronics, Beijing Institute of Technology, Chongging, China

F797 GEOSYNCHRONOUS SAR 3-D TARGET RECONSTRUCTION BASED ON

14:30 MULTI-ANGLE OBSERVATION

Kaiwen Zhu ^{1,2*}, Tianyi Zhang ^{1,2}, Linghao Li ^{1,2}, Zegang Ding ^{1,2,3}

¹Radar Research Laboratory, School of Information and Electronics, Beijing Institute of Technology, Beijing, China

²Beijing Key Laboratory of Embedded Real-time Information Processing Technology, Beijing Institute of Technology, Beijing, China

³Beijing Institute of Technology Chongqing Innovation Center, Chongqing, China

Oral Session 30: Antenna and RF component

Time: 13: 00 – 15: 00, December 5, 2023

Meeting Room 5 Place:

Chairs: Assistant Prof. Rui Zhu, Beijing Institute of Technology, China

Prof. Yuandan Dong, University of Electronic Science and Technology of China,

China

B0935 WIDEBAND PATTERN RECONFIGURABLE DIELECTRIC RESONATOR

13:00 ANTENNA FOR WI-FI APPLICATIONS

Jiawen You 1, Yuandan Dong 1*

¹University of Electronic Science and Technology of China, Chengdu 611731, China

B0900 TRANSMISSION COEFFICIENTS ELIMINATION FOR

AMPLITUDE-ONLY REV METHOD IN PHASED ARRAY CALIBRATION Jiaohao Zhu 1,2 , Yinbo Zhao 1,2 , Zengdi Bao 1,2* , Yang Li 1 13:15

¹Radar Research Laboratory, School of Information and Electronics, Beijing Institute of Technology, Beijing, China

²Yangtze Delta Region Academy, Beijing Institute of Technology, Jiaxing, Zhejiang, China

70



B0110 DESIGN AND EXPERIMENTAL RESEARCH ON VIBRATION DAMPING

13:30 FOR MISSILE-BORNE RADAR ANTENNA SYSTEM

Kai Zhao ^{1*}, Peng K YU ¹, Lin Liu ¹, Liang Mao ¹ ¹No. 38 Research Institute of CETC, Hefei 230028, China

A0012 2D-DOA ESTIMATION WITH DIFFERENCE AND SUM COARRAY FOR

13:45 L-SHAPED DISTRIBUTED ARRAY

Yanping Liao¹, Linlin Hao², Yihong Lin³

^{1,2}Department of Information and Communication Engineering, Harbin Engineering University, Harbin, China

³Company Limited of Guangdong OPPO Mobile Telecommunications, OPPO, Guangdong, China

B0131 HIGH TRANSMITTER-RECEIVER ISOLATION DESIGN OF WIDE-BEAM

14:00 ARRAY ANTENNAS

Dandan Yan ¹, Qingfeng Sun ¹, Gan Wang ¹, Xin Huang ¹, Ruoqiao Zhang ² ¹Nanjing Glarun Defense System Co.,Ltd, Nanjing, China ²The 14 th Research Institute of China Electronics Technology Group Corporation, Nanjing, China

B0239 AN ULTRA-LOW PHASE-NOISE FREQUENCY SYNTHESIZER IN A

14:15 PACKAGE

Heng Zang*, Xi Xia, Yu Jiao, Pingyu Li NO.724 Research Institute of CSSC, Nanjing, China

B0370 A HIGH-INTEGRATED KA-BAND PHASED ARRAY ANTENNA FOR RADAR

14:30 **APPLICATION**

Yuxing Fan ¹, Lei Wang ¹, Yingqiang Chen ¹, Sijie Wang ¹, Tinghui Zhang ¹, Juan Liu ^{1*}

¹Beijing Institute of Remote Sensing Equipment, No.52, Yongding Road, Haidian District, Beijing, China

B0521 A SILICON-BASED FREQUENCY RECONFIGURABLE ANTENNA DESIGN

14:45 **BASED ON PINIP DIODES**

Meng Chunkao ¹, Yang Daixu ¹, Liu Shengying ¹ Beijing Institute of Remote Sensing Equipment, Beijing 100854, China

Poster Sessions

Poster Session 1: Radar Signal and Data Processing

Time: 15: 30 - 16: 30, December 4, 2023 Place: Liangjiang Grand Ballroom 1+2

Chair: Dr. Zhen Wang, Beijing Institute of Technology, China

Dr. Tianyi Zhang, Beijing Institute of Technology, China

Prof. Xiaolei Han, The Institute of Remote Sensing Satellites (IRSS) of the China

Academy of Space Technology (CAST), China

C0003 NON-CONTACT MONITORING OF HEARTBEATAND RESPIRATORY RATE USING FIFALGORITHM BASED ON IR-UWB RADAR

Lihong Qiao, Haiyue Zhang

¹Department of Computer Science and Technology, Chongqing University of Posts and Telecommunications Chongqing, China

C0018 SAR IMAGE CLASSIFICATION USING PSEUDOSIAMESE NETWORK AND SUPERVISEDCONTRASTIVE LOSS

Jiawei Huang*, Daiyin Zhu, Xudong Wang, Hongren Chen, Jiming Lv College of Electronic and Information Engineering, Nanjing University of Aeronautics and Astronautics, Nanjing, China

C0029 ESA-NET: A NETWORK FOR ENHANCING SMALL TARGET DETECTION PERFORMANCE IN SAR IMAGERY AIRCRAFT

Ping Han1*, Han Zhao1

¹Tianjin Key Lab for Advanced Signal Processing, Civil Aviation University of China, Tianjin, China

C0033 SPARSE SAR TARGET CLASSIFICATION BASED ON TRANSFER LEARNING

Zehao Liu^{1,2}, Jingjing Zhang^{1,2}, Jiarui Deng^{1,2}, Zhongyuan Ji^{1,2}, Hui Bi^{1,2*}
¹College of Electronic Engineering, Nanjing University of Aeronautics and Astronautics, Nanjing, China

²Key Laboratory of Radar Imaging and Microwave Photonics, Ministry of Education, Nanjing University of Aeronautics and Astronautics, Nanjing, China

C0036 RADAR TARGET RECOGNITION BASED ON DATA-LEVEL FUSIONOF RADAR MULTI-DIMENSIONAL INFORMATION

Chunxiao Wu^{123*}, Jingming Sun¹²³, Qiang Cheng¹²³, Yuhao Yang¹²³
¹Nanjing Research Institute of Electronics Technology, Nanjing 210039, China
²Key Laboratory of IntelliSense Technology, CETC, Nanjing 210039, China
³Jiangsu Provincial Key Laboratory of Detection and Perception Technology, Nanjing 210039, China



C0053 AN AUTONOMOUS FEATURE DETECTIONMETHOD FOR SLOW SMALL TARGETS ONSEA SURFACE BASED ON CONTEXTUALBANDIT APPROACH

Xijie Wu¹, Tianpeng Liu^{1*}, Yongxiang Liu¹, Li Liu¹, Jianfeng Xu², Jing Zhu³
¹National University of Defense Technology, 410005, Changsha, China
²Rocket Force University of Engineering, 710025, Xi'an, China
³Unit 92192 of the PLA

C0056 MULTIPLE-MODEL GENERALIZED LABELED MULTI-BERNOULLI FILTER BASED ON TRACK-BEFORE-DETECT OBSERVATION MODEL FOR TRACKING MANEUVERING TARGETS IN SEA CLUTTER

Chenghu Cao¹, Yongbo Zhao^{2*}, and Haisheng Huang¹
¹Xi'an University of Posts & Telecommunications, Xi'an 710071, China
²National Key Lab of Radar Signal Processing, Xidian University, Xi'an 710071, China

C0080 RESEARCH ON MODELLING MOTION ECHO ANDMOTION INTENTION RECOGNITION OFHELICOPTER

Ming Long¹, Yongjie Jia², Mingjiu Lv ^{1*}, Jun Yang¹, Saiqiang Xi¹, Ke Liu ¹, Zirui Chen ¹, Peng Zhuang ¹
¹Early Warning Academy, Wuhan, People's Republic of China
²No.93498 Unit of the PLA, Shijiazhuang, People's Republic of China

C0087 SAR DEFORMATION VEHICLE TARGETRECOGNITION BASED ON IMPROVEDTRANSFORMER NETWORK

Jiming Lv^{1*}, Daiyin Zhu¹, Hongren Chen¹, Jiawei Huang¹, Jiaqin Yang¹

¹Key Laboratory of Radar Imaging and Microwave Photonics, Ministry of Education, College of Electronic and Information Engineering, Nanjing University of Aeronautics and Astronautics, Nanjing, China

C0096 TRANSIENT OBSERVATION FOR MICRO-DOPPLER OF DRONES

Jiangkun Gong¹, Jun Yan^{1*}, Deyong Kong², Yandong Hu³, Deren Li¹

¹State Key Laboratory of Information Engineering in Surveying, Mapping and Remote Sense, Wuhan University, No. 129 Luoyu Road, Wuhan, China

²School of Information and Communication Engineering, Hubei University of Economics, Wuhan, China

³School of Intelligent Engineering, Zhengzhou University of Aeronautics, Zhengzhou, China

C0105 MONDRIAN CONFORMAL PREDICTIONENHANCED LSTM FOR BIRDS AND DRONESRECOGNITION

Nannan Zhu¹, Zepu Xi^{1*}, Hongbo Chen^{1*}, Shiyou Xu², Yifan Wang³, and Fuli Zhong¹ School of Systems Science and Engineering, Sun Yat-sen University, Guangzhou, China

²School of Electronics and Communication Engineering, Sun Yat-sen University, Shenzhen, China

³Department of Mechanical and Electrical Equipment Industry, Guangzhou Communications Technician Institute, Guangzhou, China



C0123 A FALSE POINTS ELIMINATINGMETHODOFBEARING-CROSSING LOCALIZATIONINPASSIVERADAR BASED ON HOUGHTRANSFORM

Wang Yanping, Liu Zhen, Jiang Wen*, Li Yang, Lin Yun, Shen Wenjie Laboratory of Radar Monitoring Technology, School of Information, North China University of Technology, Beijing 100144, China

C0134 EFFECTIVE DETECTION AND LOCALIZATION OF SMALL MANEUVERINGUAV SWARM VIA COHERENT FDA RADAR

Yu Lei¹, Zhang Qilei^{1*}, Yuan Tao¹, Wang Miao¹, Wang Shenjing¹
¹College of Electronics Science, National University of Defense Technology, Changsha, 410035, China

C0137 AN MULTILAYER FUSION STRATEGY BASED ONIMPROVED YOLOV5 FOR SHIP DETECTION IN SARIMAGES

Fan Chen^{1,4}, Hao Shi^{1,3,4}, Liangbo Zhao², Yongfei Mao², Hongxin Pan^{1,3,4} Liang Chen^{1,4} ¹Radar Research Lab, Beijing Institute of Technology, Beijing, China ²General Department of Remote Sensing Satellites, China Academy of Space Technology, China

³Beijing Institute of Technology Chongqing Innovation Center, Chongqing, China ⁴Beijing Key Laboratory of Embedded Real-time Information Processing Technology, Beijing, China

C0138 SAR-DARTS: A CONVOLUTIONAL NEURALARCHITECTURE SEARCH FOR SAR SCENECLASSIFICATION

Tian Zhou^{1,2}, Yinsheng Xu³, Qihai Li^{1,2}, Baogui Qi^{1,2*}, He Chen^{1,2}, Liang Chen^{1,2}
¹Beijing Key Laboratory of Embedded Real-time Information Processing Technology, Beijing Institute of Technology, Beijing 100081, China

²Yangtze Delta Region Academy of Beijing Institute of Technology, Jiaxing, Zhejiang 314019, China

³Shanghai Institute of Satellite Engineering, Shanghai 200240, China

C0139 REALIZATION OF REMOTE SENSING IMAGE CLASSIFICATIONALGORITHM BASED ON SOPC

Guijie Qi¹², Tingting Qiao¹², Yizhuang Xie^{12*}

¹Radar Research Lab, School of Information and Electronics, Beijing Institute of Technology, Beijing 100081, China;

²Beijing Key Laboratory of Embedded Real-time Information Processing Technology, Beijing 100081, China

C0140 A MODEL COMPRESSION METHOD BASED ONMULTI-TEACHER DISTILLATION FOR SAR SCENECLASSIFICATION

Qihai Li^{1,2}, Jiawei Zhang³, Tian Zhou^{1,2}, Baogui Qi^{1,2*}, He Chen^{1,2}, Liang Chen^{1,2}
¹Beijing Key Laboratory of Embedded Real-time Information Processing Technology, Beijing Institute of Technology, Beijing 100081, China

²Yangtze Delta Region Academy of Beijing Institute of Technology, Jiaxing, Zhejiang 314019, China

³Shanghai Institute of Satellite Engineering, Shanghai 200240, China



C0145 A HUMAN POSTURE RECOGNITION METHOD FORMILLIMETER WAVE RADAR SPARSE POINTCLOUD

Yucong Liu¹, Chao Zhou², Xingming Li², Shanqing Hu^{1,3*}

¹School of Information and Electronics, Beijing Institute of Technology, Beijing, China

²Beijing Racobit Electronic Information Technology Co.,Ltd, Beijing, China

³Beijing Institute of Technology Chongqing Innovation Center, Chongqing, China

C0146 A WAKE-SLEEP TIME EXTRACTION TECHNIQUEBASED ON RADAR POINT CLOUDS

Kaiyang Cai¹, Chao Zhou², Xingming Li², Shanqing Hu^{1,3*}

¹School of Information and Electronics, Beijing Institute of Technology, Beijing, China

²Beijing Racobit Electronic Information Technology Co.,Ltd., Beijing, China

³Beijing Institute of Technology Chongqing Innovation Center, Chongqing, China

C0147 A NETWORK COMPRESSION METHOD BASED ONNETWORK ARCHITECTURE SEARCH FOR SARTARGET DETECTION

Penghe Zhao^{1,2}, Zhengjie Jiang¹, Baogui Qi^{1,2*}, He Chen^{1,2}, Liang Chen^{1,2}

¹Beijing Key Laboratory of Embedded Real-time Information Processing Technology, Beijing Institute of Technology, Beijing 100081, China

²Yangtze Delta Region Academy of Beijing Institute of Technology, Jiaxing, Zhejiang 314019, China

C0163 A ROCKFALL MOTION PARAMETER ESTIMATIONMETHOD BASED ON TDM-MIMO RADAR WITHCOMBINED DOUBLE/MULTI-PULSE CHANNELS

Xiaoyu Ren^{1,2}, Jingshuang Qi^{1,3}, Yunkai Deng^{1,3}, Ruiqi Lin¹, Youwang Chen^{1,2}, WeimingTian^{1,4*}

¹Radar Research Lab, School of Information and Electronics, Beijing Institute of Technology, Beijing 100081, China

²Beijing Key Laboratory of Embedded Real-time Information Processing Technology, Beijing Institute of Technology, Beijing 100081, China

³Chongqing Innovation Center, Beijing Institute of Technology, Chongqing 401120,

⁴Advanced Technology Research Institute, Beijing Institute of Technology, Jinan 250300, China

C0166 DA-SSD: DOMAIN ADAPTATION FOR 3D SINGLE STAGE OBJECT DETECTOR

Jiaxun Tong¹, Kaiqi Liu^{1*}, Xia Bai¹, Wei Li¹

¹School of Information and Electronics, Beijing Institute of Technology, Beijing, China

C0167 A NOVEL METHOD FOR MICRO-MOTION TARGETDETECTION AND GHOST TRACKSUPPRESSIONINAUTOMOTIVE RADAR

Jun Zhang, Chuying Fang, Qiaozhen Zheng, Ziqiang Tong* Freetech Intelligent System Co., Ltd., Shanghai, China



C0172 RESEARCH ON α - β FILTERING ALGORITHM ONTRACKING HIGH-SPEED AMMO

Lei Liu1*, Tongliang Li^{1,2}, Wei Zhou¹

¹The 38th Research Institute of China Electronics Technology Group Corporation, Hefei, China

²University of Electronic Science and Technology of China, Chengdu, China

C0191 A POLARIZATION HRRP TARGETCLASSIFICATION METHOD BASED ON ONEDIMENSIONAL CONVOLUTIONAL ATTENTIONNEURAL NETWORK

Lu Li^{1*}, Ke Ren², Ziqiao Yuan¹, Chao Feng¹

¹Xi'an Electronic Engineering Research Institute, Xi'an, China

²China Academy of Space Technology (Xi'an), Xi'an, China

C0196 GESTURE RECOGNITION FOR MILLIMETER WAVERADAR BASED ON LOCALPYT

Shuo Zhao $^{\rm l},$ Zhaocheng Wang $^{\rm l*},$ Hailong Kang $^{\rm 2,3},$ Ruonan Wang $^{\rm l},$

Guangxuan Hu¹,Guang Zhang¹

¹School of Electronics and Information Engineering, Hebei University of Technology, Tianjin 300401, China

²Hangzhou Institute of Technology, Xidian University, Hangzhou 311200, China

³National Key Laboratory of Radar Signal Processing, Xidian University, Xi'an 710071, China

C0197 CONTRASTIVE LEARNING-BASEDPROTOTYPE CALIBRATION METHOD FORFEW-SHOT HRRP RECOGNITION

Mei Liu^{1*}, Zhiwei Zhang¹, Xunzhang Gao¹

¹College of Electronic Science, National University of Defense Technology, Changsha, China

C0208 PMBM FILTER WITH TREE TRAJECTORY MODELFOR SPAWNING EXTENDED TARGET TRACKING

Ruhua Cai¹, Yingzhuang Yang², Sunyong Wu^{3*}, Qiutiao Xue⁴,Jinxin Liu⁵
^{1,2,3,4,5}School of Mathematics and Computing Science, Guilin University of Electronic Technology, Guilin, China

C0209 A SHIP DETECTION METHOD BASED ON YOLOV7IN RANGE-COMPRESSED SAR DATA

Xiangdong Tan¹, Xiangguang Leng^{1*}, Jin Wang1, Kefeng Ji¹

¹State Key Laboratory of Complex Electromagnetic Environment Effects on Electronics and Information System, College of Electronic Science and Technology, National University of Defense Technology, Changsha, China

C0210 A NOVEL ILLUMINATION NORMALIZATION BASED ON 2D RECURSIVE CONVEX OPTIMIZATION

Yaqiong Yan¹, Ji Shi^{2*}, Maoxin Cai³, Jiafei Zhao⁴

1,2,3,4Beijing Institute of Remote Sensing Device, Beijing, China



C0211 HRRP TARGET IDENTIFICATION METHOD BASED ONJOINT FEATUREEXTRACTION AND STACKING MODEL CLASSIFICATION

Yuanzheng Ji, Jiaqi Wang, Aijun Liu*

School of Information Science and Engineering, Harbin Institute of Technology (Weihai), Weihai 264200, China

C0219 AN IMPROVED TWO-DIMENSIONAL CFAR DETECTOR FOR MOVING TARGET DETECTION IN COMPLEX GROUND CLUTTER SCENARIOS

Ruiqi Lin¹, Xiaoyu Ren^{1,2}, Youwang Chen¹, Yunkai Deng^{1,3}, Weiming Tian^{1,4*}

¹Radar Research Lab School of Information and Electronics Reijing Institut

¹Radar Research Lab, School of Information and Electronics, Beijing Institute of Technology, Beijing 100081, China

²Key Laboratory of Electronic and Information Technology in Satellite Navigation (Beijing Institute of Technology), Ministry of Education, Beijing 100081, China ³Chongqing Innovation Center, Beijing Institute of Technology, Chongqing 401120, China

⁴Advanced Technology Research Institute, Beijing Institute of Technology, Jinan 250300, China

C0224 A TRACK INITIATION METHOD BASED ON THECOMBINATION OF KALMAN FILTERING AND THETRANSFORMER MODEL

Donghong Yang¹, Guoqiang Zhao^{1*}, Da Li¹, Shiyong Li¹

¹School of Integrated Circuits and Electronics, Beijing Institute of Technology, Beijing, China

C0225 A NOVEL ACCELERATION COMPENSATED ALPHA-BETA FILTER

Jianchao Mu*, Zhonghan SuBeijing

Institute of Radio Measurement, Beijing, China

C0236 HIGH-SPEED MANEUVERING TARGET DETECTOR BASED ON DEEPRESIDUAL NETWORK

Wenqi Jiang¹, Bo Jiu^{1*}, Yu Zhao¹, Hongwei Liu¹, Yu Zhang¹, Chunlei Wang²

¹National Key Laboratory of Radar Signal Processing, Xidian University, Xi'an, China

²Nanjing Research Institute of Electronics Technology, Nanjing, China

C0246 SINGLE PULSE TARGET DETECTION METHODBASED ON A TWO-STAGE CONVOLUTIONALNEURAL NETWORK

Mingjie Qiu^{1,2*}, Jianming Wang¹, Guangxin Wu¹, Peng Zhang¹

¹Nanjing Research Institute of Electronics Technology, No. 8 Guorui Road Yuhuatai District, Nanjing, China

²China Academy of Electronics and Information Technology, No. 11 Shuangyuan Rd Shijingshan District, Beijing, China

C0254 OPEN SET TARGET RECOGNITION BASED ON MULTI-TASKCOMPRESSED SENSING USING MULTI-VIEW HIGH RANGERESOLUTION PROFILES

Huiqiang Zhang¹, Shengqi Liu^{1*}, Shuhua Teng², Shuang Qu¹, Jie Deng¹, Zhenlin Yu¹ ¹National Key Laboratory of Automatic Target Recognition, National University of Defense Technology, Changsha, China

²College of Electronic Information, Hunan First Normal University, Changsha 410205, China



C0255 TARGET DETECTION BASED ON GIP FOR FOLIAGE PENETRATION INSIGNAL DOMAIN

Haoxuan Teng¹, Xiangfei Nie¹, Zhijun Yang^{2*}, Xin Xie³, Zhiqiang Zhang¹
¹School of Electronic and Information Engineer, Chongqing Three Gorges University, Chongqing, China

²Chongqing Innovation Center, Beijing Institute of Technology, Chongqing, China ³School of Information of Electronics, Beijing Institute of Technology, Beijing, China

C0265 RESEARCH ON RADAR RECOGNITION TECHNOLOGY FOR UAV TARGET IN MIGRATORY BIRDS BACKGROUND

Haibo Liu^{1,2*}, Xingkai Wu^{1,2}, Guangmao Chen^{1,2}

¹School of Information and Electronics, Beijing Institute of Technology, Beijing, China ²Electromagnetic Sensing Research Center of CEMEE State Key Laboratory, School of Information and Electronics, Beijing Institute of Technology, Beijing, China

C0271 INSHORE SHIP DETECTION USING HIGHRESOLUTION SAR IMAGES BASED ON MULTIFEATURE FUSION

Shujie Wu^{1,2}, Wei Wang^{2*}, Feng Ruan¹, Huiqiang Zhang², Jie Deng², Pengcheng Guo¹, Hongqi Fan²
¹Xi'an Electronic Engineering Research Institute, Xi'an, China

At an electronic Engineering Research Institute, At an, China

²National Key Laboratory of Science and Technology on Automatic Target Recognition, National University of Defense Technology, Changsha, China

C0272 AN ACCUMULATION DETECTION METHOD BASEDON ENERGY DISPERSION OF TARGET ECHO INWIDEBAND RADAR

Yan Dai, Dan Liu*, Yao Wei, Mao Jian Beijing Institute of Radio Measurement, Beijing 100854, China

C0277 A SIMPLIFIED PROCESSING METHOD FOR ANGLEMEASUREMENT OF BROADBAND PHASED ARRAY

Yu Zhang Qingyang Sun Le Liu Wenjun Han ZhiYong Lei Department of information processing, Nanjing Research Institute of Electronics Technology Nanjing, China

C0282 RESEARCH ON HIGH-PRECISION POSITIONING TECHNOLOGY OF UAVUSING MULTI-BASE STATION 4G SIGNALS

Guo Liu¹, Zhaozhao Gao², Jie Gu³, Bo Qi⁴, Lingjie Yan⁵

1,2,3,4,5 Science and Technology on Electric Information Control Laboratory, Chengdu 610036, China

C0300 FAST AND EFFICIENT K-D FREQUENCY ESTIMATION FOR MULTIPLECOMPLEX SINUSOIDS

Geng Chen¹, Chunyang Wang¹, Jian Gong^{1*} and Ming Tan²
¹School of Air Defense and AntiMissile, Air Force Engineering University, Xi'an, 710051, China

²College of Information and Communication, National University of Defense Technology, Wuhan, 430010, China

78



C0309 A NOVEL TARGET RECOGNITION METHOD WITHPOLARIMETRIC CORRELATIONPHASE FOR SAR IMAGES

Huiping Lin*, Haipeng Wang

Key Laboratory for Information Science of Electromagnetic Waves (MoE),Fudan University, Shanghai, China

C0318 RESEARCH ON GROUND CLUTTER POLARIZATION SUPPRESSIONALGORITHM BASED ON PRIOR INFORMATION

Sheng Liu¹²³, Jiong Cai¹³, Jichuan Zhang¹³, Rui Wang^{123*}, Cheng Hu¹²³

¹The Radar Research Lab, School of Information and Electronics, Beijing Institute of Technology, Beijing 100081, China

²The Advanced Technology Research Institute, Beijing Institute of Technology, Jinan 250300, China

³Beijing Key Laboratory of Embedded Real-time Information Processing Technology, Beijing 100081, China;

C0319 SAR SHIP TARGET RECOGNITION COMBINEDWITH GLOBAL SCATTERING ASSOCIATION FEATURES

Xianghui Zhang¹, Sijia Feng², Chenxi Zhao¹, Siqian Zhang^{1*}, Kefeng Ji¹

¹College of Electronic Science and Technology, National University of Defense Technology, Changsha, China

²College of Meteorology and Oceanography, National University of Defense Technology, Changsha, China

C0323 A MODIFIED STRONG TRACKING ALGORITHMBASED ON SRCKF FOR TARGET TRACKING

Congchong Cao¹, Ting Cheng^{1*}, Yumeng Wang¹, Mengmeng Han²

¹School of Information and Communication Engineering, University of Electronic Science and Technology of China, Chengdu, China

²The Beijing Electro-Mechanical Engineering Institute, Beijing, China

C0327 PARALLEL FPGA-BASED PROCESSING FORIMPROVED INFRARED TARGET DETECTIONUSING VMD AND SPWVD

Zhe Wang, Mi Tian, Yu Hai, Liang Gui, Zhongyu Li*

School of Information and Communication Engineering, University of Electronic Science and Technology of China, Chengdu, China

C0337 DEFECT RECOGNITION METHOD OF DIGITAL TWINPOWERLINEIMAGE BASED ON IMPROVED TRIDENTNET

Fan $XU^{1,2*}$, Yuanyuan LIU^1 , Fan YANG³, Wenpu LI^1 , Xiaomeng DI^4 , Xiaodong DU^5 , Xingtao WANG¹

¹State Grid Information & Telecommunication Group CO, LTD, Beijing, China

²Beijing Insititute of technology, Beijing, China

³Aostar Information Technologies Co.,Ltd, Address, Chengdu, China

⁴China Electric Power Research Institute, Beijing, China

⁵Hebei Electric Power Research Institute of State Grid, Shijiazhuang, China

C0342 CLASSIFICATION OF DRONES AND BIRDS BASEDON INTEGRATION OF LOCAL AND GLOBALFEATURES

Xianjun Xie^{1*}, Zhou Ye¹, Lei Zhou², Kun Qin¹, Tianjiao Zhang¹

¹Shanghai Aerospace Electronic Technology Institute, Shanghai, China

²Shanghai Academy of Spaceflight Technology, Shanghai, China

C0346 CLOSELY SPACED NETWORK-GROUP TARGETTRACKING USING THE DIRICHLET GGIW-PHD FILTER

Ximeng Zhang¹, Weidong Hu¹, Qingping Wang^{1*}, Hongyu Zhu¹, Naichang Yuan¹ School of Electronic Science and Engineering, National University of Defense Technology, Changsha, China

C0368 AN IMPROVED BISTATIC RADAR POSITIONINGMETHOD BASED ON PCPF

Yu Gong¹, Yicheng Jiang^{1*}, Zitao Liu¹

¹Research Institute of Electronic Engineering Technology, Harbin Institute of Technology, Harbin, China

C0369 GPCNN: GROUPED POOLING CONVOLUTIONAL NEURAL NETWORKFOR RADAR TARGET DETECTION

Dan Li¹, Jingsheng Luo², Yong Li¹

¹School of Electronics and Information, Northwestern Polytechnical University, Xi'an 710072, China

²AVIC Leihua Electronic Technology Research Institute, Wuxi 214063, China

C0371 ADAPTIVE DETECTORS WITH ENHANCEDSELECTIVITY PROPERTIES IN THE COMPOUNDGAUSSAIN CLUTTER WITH GERNERALIZEDINVERSE GAUSSIAN TEXTURE

Zeyu Wang^{1*}, Zhirui Wang², Xiaona Sun²

¹State Key Laboratory of Networking and Switching Technology, School of Information and Communication Engineering, Beijing University of Posts and Telecommunications, Beijing, China

²Beijing Institute of Radio Measurement, Beijing, China

C0376 A LIGHTWEIGHT SAR SHIP DETECTION METHOD BASED ONIMPROVED YOLOV8

Yuo Guo¹, Ronghui Zhan^{1*}, Shiqi Chen², Luzhuo Li³, Jun Zhang¹

¹National Key Laboratory of Automatic Target Recognition, National University of Defense Technology, Changsha, China

²College of Information and Communication, National University of Defense Technology, Wuhan, China

³Beijing University of Technology, Beijing, China

C0382 CHARACTERIZATION OF CORNER REFLECTORARRAY IN JOINT SPACE-TIME-POLARIZATIONDOMAIN

Hao-Liang Li, Xing-Chao Cui, Ming-Dian Li, Si-Wei Chen*
College of Electronic Science and Technology, National University of Defense Technology, Changsha, China



C0392 THRESHOLD-FREE ADAPTIVE OPEN-SETCLASSIFIER FOR SAR TARGET RECOGNITION

Yue Li¹, Haohao Ren^{1*}, Xuelian Yu¹, Chengfa Zhang², Lin Zou¹, Yun Zhou¹
¹University of Electronic Science and Technology of China, Chengdu 611731, China
²Chengdu Lingjie Technology Corporation, Chengdu 8092, China

C0396 EFFECTIVE HRRP DATA AUGMENTATION BYCONTRASTIVE ADVERSARIAL TRAINING

Ying Xu¹, Liangchao Shi¹, Chuyang Lin¹, Yue Huang^{1*}, Xinghao Ding¹ School of Informatics, Xiamen University, Xiamen, China

C0405 CRAMÉR-RAO BOUND ASSESSMENT FORMANNED-UNMANNED BISTATIC AIRBORNERADAR

Jinjun, He¹, Haihong, Wang², Keqing, Duan^{3*}
¹School of Electronics and Communication Engineering, Sun Yat-Sen University, Shenzhen, China

C0426 MULTI-TARGET HIGH-RESOLUTION DOA ESTIMATION BASED ONSPARSE RECONSTRUCTION FOR FREQUENCY AGILITY RADAR

Ruofan Liu¹, Danlei Xu², Bo Jiu¹, Youlin Fan¹, Yu Zhang¹, Hongwei Liu¹
¹National Key Laboratory of Radar Signal Processing Xidian University, Xi'an, 710071, China

²Institute of Information Sensing Xidian University, Xi'an, 710071, China

C0429 SAR SHIP RECOGNITION VIA VISION TRANSFORMER

Siyi Luo, Chenwei Wang, Yulin Huang, Jifang Pei, Weibo Huo School of Information and Communication Engineering University of Electronic Science and Technology of China, Chengdu, China

C0433 RADAR HIGH RESOLUTION RANGE PROFILE OPEN SET RECOGNITION OF UAV TARGET

Mingfei Mei¹, Shifei Tao^{1*}, Shumin Zhang¹
¹School of Electronic and Optical Engineering, Nanjing University of Science and Technology, Nanjing, China

C0451 A SELF-ATTENTION ARMED LIGHTWEIGHTOPTRONIC CONVOLUTIONAL NEURAL NETWORKFOR SAR TARGET RECOGNITION

Zicheng Huang¹, Mengyang Shi¹, Yanru Chen¹, Yesheng Gao^{1*}
¹State Key Laboratory of Advanced Optical Communication Systems and Networks, Shanghai Jiao Tong University, China

C0452 SPECKLE-BASED OPTRONIC CONVOLUTIONALNEURAL NETWORK FOR SAR TARGETRECOGNITION IN LIGHT SCATTERING IMAGING

Zicheng Huang¹, Yanru Chen¹, Mengyang Shi¹, Ziyu Gu¹, Yesheng Gao^{1*}

¹State Key Laboratory of Advanced Optical Communication Systems and Networks, Shanghai Jiao Tong University, China

C0458 SUPERVISED LEARNING-BASED GENERATIVEADVERSARIAL NETWORK FOR TARGET SIGNATURESEGMENTATION IN GPR B-SCAN IMAGE

Feifei Hou^{1*}, Boxuan Qiao¹

¹School of Automation, Central South University, Changsha, China

C0464 SAR-PC2AC: INTEGRATED PHASECONGRUENCYAND CNN FOR AIRCRAFT CLASSIFICATIONINSARIMAGERY

Ru Luo¹, Lingjun Zhao^{1*}, Yuting Yang¹, Zheng Zhou¹, Kefeng Ji¹ College of Electronic Science and Technology, National University of Defense Technology, Changsha 410073, China

C0466 SEQUENTIAL SAR IMAGES TARGETDETECTIONBASED ON SSD AND 3D CONVOLUTIONALLSTM

Mingjie Su¹, Peishuag Ni¹, Hao Pei¹, Xiuli Kou², Gang Xu^{*1}

¹State Key Laboratory of Millimeter Waves, Southeast University, Nanjing210094, China

²School of Electronics and Information Engineering, Beihang University, Beijing100191, China

²Beijing Institute of Radio Measurement, Beijing100854, China

C0467 FEATURE SELECTION AND TARGET CLASSIFICATIONTECHNIQUES IN IMBALANCED SAMPLES

Ting Song*, Rui Liu, Xiao Bo Deng

AVIC Leihua Electronic Technology Research Institute, Wuxi, China

C0500 AN ADAPTIVE OS-CFAR DETECTOR FOR DYNAMIC GROUP TARGETS

Mengxin Shi¹, Longxiang Jiao¹, Qi Jiang^{1*}, Rui Wang¹²³, Cheng Hu¹²³

¹Radar Research Lab, School of Information and Electronics, Beijing Institute of Technology, Beijing, China

²Advanced Technology Research Institute, Beijing Institute of Technology, Jinan, Shandong, China

³Beijing Key Laboratory of Embedded Real-time Information Processing Technology, Beijing, China

C0509 PERFORMANCE ANALYSIS OF SUB-OBJECT PARTITION METHOD FORLINEAR FORMATION TARGETS

Li'ang Xu¹, Qi Jiang^{1*}, Jichuan Zhang¹, Rui Wang¹²³, Cheng Hu¹²³

¹Radar Research Lab, School of Information and Electronics, Beijing Institute of Technology, Beijing, China

²Advanced Technology Research Institute, Beijing Institute of Technology, Jinan, Shandong, China

³Beijing Key Laboratory of Embedded Real-time Information Processing Technology, Beijing, China



C0510 GENERALIZED LIKELIHOOD RATIO TEST MATCHED TO FLUCTUATIONCHARACTERISTICS

Yifu Hu^{1,2}, Jianxiong Zhou², Weidong Hu², Yajun Wang¹, Yuhao Hu², Hui Jiang², Xiaoyong Du^{2*}

¹Xi'an Electronic Engineering Research Institute, Xi'an, China

²College of Electronic Science and Technology, National University of Defense Technology, Changsha, China

C0524 ANALYSIS OF FORMATION UAV TARGETS' ANGULAR GLINT CHARACTERISTICS USING PHASE GRADIENT METHOD

Libin Dou¹, Qi Jiang^{1*}, Wenyuan Zhang¹, Rui Wang¹²³, Cheng Hu¹²³

¹Radar Research Lab, School of Information and Electronics, Beijing Institute of Technology, Beijing, China

²Advanced Technology Research Institute, Beijing Institute of Technology, Jinan, Shandong, China

³Beijing Key Laboratory of Embedded Real-time Information Processing Technology, Beijing, China

C0525 DIRECTION OF ARRIVAL ESTIMATION BASED ONDNCNN IN LOW SNR

Mingxuan Liu^{1,2,3}, Can Liang^{2,3}, Shaohua Chen^{1,2,3}, Chuanhao Zhao^{1,2,3}, Ling Ding^{1,2,3}, Xueyao Hu^{1,2,3*}

¹Beijing Institute of Technology Chongqing Innovation Center, Chongqing, China

²Radar Research Lab, School of Information and Electronics, Beijing Institute of Technology, Beijing, China

³Electromagnetic Sensing Research Center of CEMEE State Key Laberatery, Beijing Institute of Technology, Beijing, China

C0528 EXPLORING THE DEEP INCREMENTAL LEARNINGFOR RADAR TARGET RECOGNITION

Dekui Xing^{1,2}, Jiewen Zhao², Kang Zhang², Yaxian Ji², Ke Wang², Fuchun Sun^{1*} ¹Tsinghua University, Beijing, China

²Beijing Institute of Radio Measurement, Beijing, China

C0534 GRADIENT TEST FOR DOUBLE SUBSPACE SIGNAL DETECTION

Weijian Liu¹, Can Huang², Daipeng Xiao¹, Jun Liu³, Binbin Li¹, Hui Chen¹ Wuhan Electronic Information Institute, Wuhan, China

²School of Electronic Information, Wuhan University, Wuhan, China

³Department of Electronic Engineering and Information Science, University of Science and Technology of China, Hefei, China

C0540 UNSUPERVISED DOMAIN ADAPTIVE SAR SHIPDETECTION BASED ON CROSS-DOMAIN FEATUREINTERACTION AND DATA CONTRIBUTION BALANCE

Yang Yanrui^{1,2}, Chen Jie^{1,2*}, Sun Long¹, Zhou Zheng³, Huang Zhixiang¹, Wu Bocai² ¹Key Laboratory of Intelligent Computing and Signal Processing of Ministry of Education, School of Electronics and Information Engineering of Anhui University, Hefei, China

²38th Research Institute of China Electronics Technology Group Corporation, Hefei, China

³Key Laboratory of Complex Electromagnetic Environment Effects on Electronics and Information System, College of Electronic Science and Technology, National University of Defense Technology (NUDT), Changsha, China

C0542 COMPLEX-VALUED CROSS-DOMAIN FEW-SHOT LEARNING NETWORK FOR POLSARIMAGECLASSIFICATION

Yice Cao¹, Dayi Zhu¹, Zhenhua Wu^{12*}, Jie Chen¹², Zhixiang Huang¹, Lixia Yang¹ ¹Key Laboratory of Intelligent Computing and Signal Processing, Ministry of Education, School of Electronics and Information Engineering, Anhui University, Hefei 230601, China

²38th Research Institute, China Electronics Technology Group Corporation, Hefei 230088, China

C0544 DEFORMABLE CONVOLUTION AND GLOBAL ATTENTION IMPROVESMALL SHIP TARGET DETECTION IN SAR IMAGES

Wei Hou¹, Di Wu^{1*}, Haomeng Wu¹

¹Harbin Space Star Data System Technology Co., Ltd, Harbin, China

C0551 GPR TARGET RECOGNITION FRAMEWORKBASEDON LOW-RANK SPARSE DECOMPOSITIONANDHYPERBOLIC SCANNING

HongChang Chen¹, XiaoPeng Yang², JunBo Gong¹, Tian Lan^{1*}

¹Chongqing Innovation Center, Beijing Institute of Technology, 401120, Chongqing, China

²School of Information and Electronics Beijing Institute of Technology, 100081, Beijing, China

C0555 UNSUPERVISED FEATURE REPRESENTATION FOROCEAN-GOING SHIP DETECTION

Haoyan Li¹, Zhuowei Wang¹, Zekai Zhang¹, Shichao Zhou^{1*}

¹Beijing Information Science & Technology University, School of Information and Communication Engineering, Beijing, China

C0561 GRU-CNN-BASED EXTENDED KALMAN TRACKING METHOD FORSMALL BIRD TARGETS ON LIDAR

Hongchang Wang, Bing Han*, Zhigang Su, Jingtang Hao and Xinyi Zhao The Civil Aviation University of China, Tianjin, China



C0563 CONVOLUTIONAL NEURAL NETWORK-BASED OBJECTCLASSIFICATION FOR UNMANNED AERIAL VEHICLES USING MICRODOPPLER FEATURES

Tiezhen Jiang¹, Qingzhu Li¹, Long Zhuang^{1*}
¹School of Integrated Circuits, Anhui University, Hefei, China

C0569 END-TO-END GLOBAL SEGMENTATION OFPOLSAR IMAGES WITH DATA AUGMENTATION

Zehua Wang^{1,2,3}, Zezhong Wang^{1,2}, Xiaolan Qiu^{1,2,3}, Zhe Zhang^{1,2,3*}

¹Key Laboratory of Intelligent Aerospace Big Data Application Technology, Suzhou, China

²Suzhou Aerospace Information Research Institute, Suzhou, China

³School of Electronic, Electrical and Communication, Engineering, University of Chinese Academy of Sciences, Beijing, China

C0583 A CLASSIFICATION METHOD FOR GROUP TARGETS AND EXTENDEDTARGETS BASED ON SSA

Chen Jinyu¹, Chen Shuailin^{1*}, Li Jinping¹, Dang Yuanjie¹, Cao Chuanshuo¹ ¹Xi'an Modern Control Technology Research Institute, Xi'an 710000, China

C0587 ORIENTED SHIP DETECTION BASED ON SOFTTHRESHOLDING IN SAR IMAGES OF COMPLEXSCENES

Chuan Zhang^{1*}, Gui Gao¹, Linlin Zhang¹

¹the Faculty of Geosciences and Environmental Engineering, Southwest Jiaotong University, Chengdu 611756, China

C0594 AN IMPROVED CLEAN ALGORITHM FOR MULTI-TARGETDETECTION IN LFM PULSE RADAR

Xingyu Chen¹, Chen Yao¹, Guoqiang Zhao^{1*}, Hao Liu¹

¹Beijing Key Laboratory of Millimeter Wave and Terahertz Technique, School of Integrated Circuits and Electronic Beijing Institute of Technology, Beijing, China

C0595 ENHANCED RADAR TARGET DETECTION WITH LOCAL MINIMUMENTROPY CLEAN

Hao Liu¹, Chen Yao¹, Guoqiang Zhao^{1*}, Xingyu Chen¹

¹Beijing Key Laboratory of Millimeter Wave and Terahertz Technique, School of Integrated Circuits and Electronic Beijing Institute of Technology, Beijing, China

C0600 MICRO-DOPPLER-BASED METHOD FOR ROTORPARAMETER ESTIMATION UNDER SHORT DWELLTIME CONDITIONS

Xianjun Xie*, Zhou Ye, Kun Qin, Peiyi Fan Shanghai Aerospace Electronic Technology Institute, Shanghai, China

C0614 END-TO-END RADAR SIGNAL SORTING BASED ONSEMANTIC SEGMENTATION

Tao Chen¹, Jiashuai Li¹, Limin Guo^{1*}, Yu Lei¹

¹College of Information and Communication Engineering, Harbin Engineering University, Harbin, China



C0617 TIME REVERSAL MIMO DETECTOR IN CLUTTERENVIRONMENTS

Hao Lian¹, Minglei Yang^{2*}

¹National Key Laboratory of Radar Signal Processing, Xidian University, Xi'an, China

C0628 PARAMETER ESTIMATION USING COMPRESSED DISTRIBUTED POLARIZED SENSITIVE ARRAY

Rui Liu*, Xiaoxiao Wei

Key Laboratory of Advanced Marine Communication and Information Technology, Ministry of Industry and Information Technology,

AVIC United Technology Center for Electromagnetic Spectrum Collaborative Detection and Intelligent cognition,

College of Information and Communication Engineering, Harbin Engineering University, No. 145 Nantong St., Harbin, China

C0636 INCORPORATING DOPPLER VELOCITYMEASUREMENTS IN ORIENTATION-BASEDEXTENDED OBJECT TRACKING

Zheng Wen¹, Le Zheng¹

¹Radar Research Laboratory, School of Information and Electronics, Beijing Institute of Technology, Beijing100081, China

C0649 EFFICIENT BEAMFORMING METHOD IN IRS-ASSISTED SPARSEUAV SWARMS

Hao Yang¹, Peng Chen^{1*}, Xinfan Zhu¹

¹State Key Laboratory of Millimetre Waves, Southeast University, China

C0651 ENHANCING MILLIMETER-WAVE RADAR OBJECT DETECTION WITHA 3D TRANSFORMER MODULE ON RANGE-AZIMUTH TENSORS

Han Wu¹, Yinan Zhao^{1*}, Mingqi Song², Tianhao Han³, Xiang Feng³

¹School of Communication Engineering, Hangzhou Dianzi University, Hangzhou, China

²School of Electronics and Information Engineering, Harbin Institute of Technology, Harbin, China

³School of Information Science and Engineering, Harbin Institute of Technology, Weihai, China

C0658 CAP-NET: A CROSS-ATTENTION PROTOTYPE NETWORK FORROBUST FEW-SHOT ISAR TARGET CLASSIFICATION

Minjia Yang^{1*}, Bowen Chen¹, Jinqi Wang¹, Xueru Bai¹

¹National Key Laboratory of Radar Signal Processing, Xi'an, China

C0659 MSTC-NET: MULTI-SCENES SAR TARGET CLASSIFICATIONNETWORK FOR CLASS INCREMENTAL LEARNING

Kai Jiang^{1*}, Xueru Bai¹

¹National Key Laboratory of Radar Signal Processing, Xi'an, China



C0662 FEW-SHOT SAR TARGET CLASSIFICATION WITH CLPN: A PROTOTYPICAL NETWORK COMBINING UNSUPERVISED CONTRASTIVE LEARNING

Bowen Chen^{1*}, Minjia Yang¹, Xueru Bai¹
¹National Key Laboratory of Radar Signal Processing, Xi'an, China

C0671 CLASS-INCREMENTAL SAR AUTOMATIC TARGET RECOGNITIONUSING SIMULATED DATA

Yanjie Xu¹, Hao Sun^{1*}, Siqian Zhang¹, Kefeng Ji¹, Gangyao Kuang¹ National University of Defense Technology, Changsha, China

C0688 DUAL BAND HRRP SCATTERING CENTERESTIMATION VIA ATOMIC NORM MINIMIZATION

Na Zhou^{1,2,3,4}, Yu-ang Zhang^{1,2,3}, Yanhua Wang^{1,2,3,4,5}, Liang Zhang^{1,2,3*}
¹School of Information and Electronics, Beijing Institute of Technology, Beijing 100081, China

²The Electromagnetic Sensing Research Center of CEMEE State Key Laboratory, Beijing Institute of Technology, Beijing 100081, China

³Beijing Key Laboratory of Embedded Real-time Information Processing Technology, Beijing 100081, China

⁴Beijing Institute of Technology Chongqing Innovation Center, Chongqing 401120, China

⁵Advanced Technology Research Institute, Beijing Institute of Technology, Shandong 250300, China

C0689 DST-NET: AN ALGORITHM BASED ON MULTISCALE FEATURE FOR SHIP TARGET DETECTIONIN SAR IMAGES

Nan Su¹, Shiyu Fu¹, Jiayue He¹, Guangjun He^{2*}, Pengming Feng², Yiming Yan¹, ShouFeng¹, Chunhui Zhao¹

¹College of Information and Communications Engineering, Harbin Engineering University, Harbin, China

²State Key Laboratory of Space-Ground Integrated Information Technology, Space Star Technology Corporation limited, Beijing, China

C0719 REGIONALIZED ENERGY FUNCTION SEGMENTATION METHODBASED ON GMTRJ ALGORITHM

Zishan Lu¹, Yu Wang¹, Xue Shi^{1*}

¹College of Geomatics and Geoinformation, Guilin University of Technology, Guilin, 541004, China

C0725 NEURAL NETWORK AIDED FAST COHERENTDETECTION METHOD FOR HIGH-SPEEDMANEUVERING TARGET

Haonan Zhang¹, Zhi Sun^{1*}, Xiao Li¹, Jiangyun Deng¹, Chen Cheng¹, Xingtao Jiang¹, Guolong Cui¹

¹School of Information and Communication Engineering, University of Electronic Science and Technology of China, Chengdu, the People's Republic of China

C0733 A NOVEL SIGNAL PRESENCE DETECTION STRATEGY INBEAMFORMING SPECTRA FOR WEAK SIGNAL DETECTION

Kehao Zhang¹, Silong Tang², Ning Liu³, Kai Chang³, Yipeng Liu¹, Qun Wan^{1,4*}
¹University of Electronic Science and Technology of China Chengdu, China
²TongFang Industrial Co., Ltd

³Northern Institute of Electronic Equipment Beijing, China

⁴Precision Measurement Radar System Technology Key Laboratory of Sichuan Province

C0735 AUTOMATIC MODULATION RECOGNITION BASEDON SST AND DEEP LEARNING MODEL

Jianbing Xiang^{1,2*}, Xiaolei Lv^{1,2}, Bing Han^{1,2}, Lihua Zhong^{1,2}, Linlin Fang^{1,2}
¹Aerospace Information Research Institute, Chinese Academy of Sciences, Beijing, China

²Key Laboratory of Technology in GeoSpatial Information Processing and Application System, Aerospace Information Research Institute, Chinese Academy of Sciences, Beijing, China

C0736 A NOVEL INSECT WINGBEAT FREQUENCY EXTRACTIONALGORITHM BASED ON AMBIGUITY FUNCTION

Ye Zihan^{1,3}, Li Weidong^{1,2,3*}, Wang Rui^{1,2,3}, Zhang Fan^{1,3},

Wang Jiangtao^{1,3}, HuCheng^{1,2,3}

¹Radar Research Lab, School of Information and Electronics, Beijing Institute of Technology, Beijing 100081, China;

²Advanced Technology Research Institute, Beijing Institute of Technology, Jinan, Shandong 250300, China;

³Beijing Key Laboratory of Real-Time Information Processing Technology of Embedded, Beijing 100081, China;

C0737 STRUCTURAL PRUNING FOR LIDAR 3D DETECTION NETWORK BY DEPENDENCY GRAPH

Hongfei Xu¹, Yaowen Li¹, Yu Liu^{2*}, Zhizhuo Jiang¹

¹Tsinghua Shenzhen International Graduate School, Tsinghua University, Shenzhen, China

²Department of Electronic Engineering, Tsinghua University, Beijing, China

C0754 DESIGN AND IMPLEMENTATION OF A MULTICORE PARALLEL LOW ILLUMINATIONENHANCED TARGET DETECTION SYSTEM

Fang Han¹, Meini Tang², Xi Wei², Xiyan Dong², Quanwen Qi¹, Shidong Lv², Zicheng Liu³, Xinghua Wang^{2,4}, Xiaoran Li^{2,4*}

¹Yangtze Delta Region Academy of Beijing Institute of Technology, Jiaxing, Zhejiang, China.

²School of Integrated Circuits and Electronics, Beijing Institute of Technology, Beijing, China

³BIT Chongqing Institute of Microelectronics and Microsystems, Chongqing, China.

⁴Advanced Technology Research Institute, Beijing Institute of Technology, Jinan, Shandong, China.



C0756 FREQUENCY ANALYSIS METHOD FOR SAR TARGET CLASSIFICATIONUSING CONVOLUTIONAL NEURAL NETWORKS

Kangwei Li, Di Wang, Daoxiang An

¹National University of Defense Technology, Changsha, China

C0765 RADAR TARGET HRRP SEGMENTATIONUSING DIFFUSION MODEL

Jiaqi Liu^{1,2,3,4}, Mingchen Yuan^{1,2,3}, Liang Zhang^{1,2,3*}, Yanhua Wang^{1,2,3,4,5}
¹School of Information and Electronics, Beijing Institute of Technology, Beijing 100081, China

²The Electromagnetic Sensing Research Center of CEMEE State Key Laboratory, Beijing Institute of Technology, Beijing 100081, China

³Beijing Key Laboratory of Embedded Real-time Information Processing Technology, Beijing 100081, China

⁴Beijing Institute of Technology Chongqing Innovation Center, Chongqing 401120, China

⁵Advanced Technology Research Institute, Beijing Institute of Technology, Shandong 250300, China

C0770 ENVIRONMENTAL INFORMATION PERCEPTIONOF LIDAR FOR AUTONOMOUS VEHICLENAVIGATION PLANNING

Xiaozhi Li^{1,3}, Jian Li^{1,2*}, Fei Guo¹, Zihuan Hao^{1,2}, Liang Chen^{1,3}

¹Radar Research Lab, School of Information and Electronics, Beijing Institute of Technology, Beijing, China

²Key Laboratory of Electronic and Information Technology in Satellite Navigation (Beijing Institute of Technology), Ministry of Education, Beijing, China ³Innovative Equipment Research Institute of Beijing Institute of Technology in Sichuan

Tianfu New Area, Chengdu, China

C0774 WEAK TARGET DETECTION VIA TEXTUREINFORMATION ON TIME-FREQUENCYMANIFOLDS

Xixi Chen^{1*}, Weike Feng^{1*}, Qun Zhang², Yifan Guo³

¹Early Warning and Detection Department, Air Force Engineering University, Xi'an, China

²Information and Navigation College, Air Force Engineering University, Xi'an, China ³School of Marine Science and Technology, Northwestern Polytechnical University, Xi'an, China

C0780 METHOD AND IMPLEMENTATION OF REGION PROPOSALSEXTRACTION FOR COMPLEX SCENES

Pang Kaiyu¹, Jing Donglin¹, Han Yuqi¹, Deng Chenwei^{1*}
¹Beijing Institute of Technology, Beijing, China

C0781 SCALE-AWARE MEMORY-AUGMENTEDAUTOENCODER FOR HYPERSPECTRAL SUB-PIXELANOMALY DETECTION

Yi Liu¹, Xingshi Luo¹, Wenzheng Wang^{1*}

¹School of Information and Electronics, Beijing Institute of Technology, Beijing, China



C0784 RESEARCH ON OIL SPILL DETECTION ALGORITHM FOR MARINE RADARECHO IMAGE

Haoran Shen^{1,2}, Jian Li^{1,2*}, Liang Chen^{1,3}, Xiaozhi Li^{1,2}

¹Radar Research Lab, School of Information and Electronics, Beijing Institute of Technology, Beijing, China

²Key Laboratory of Electronic and Information Technology in Satellite

Navigation(Beijing Institute of Techonolgy), Ministry of Education, Beijing, China

³Advanced Technology Research Institute, Beijing Institute of Technology, Jinan, China

C0791 ASC-SMCNN: SAR TARGET CLASSIFICATION METHOD GUIDEDBY ATTRIBUTE SCATTERING CENTER AND SEPARABILITY MEASURES

Zhang Yifan^{1,2}, Gao Xunzhang¹, Zhang Shuanghui^{1*}, Li Xiang¹

¹College of Electronic Science, National University of Defence Technology, Changsha,

¹College of Information Communication, National University of Defence Technology, Wuhan, China

C0818 IDENTIFICATION AND POSITIONING OF UAV INSHELTERED AREAS OF BUILDINGS BASED ONFMCW RADAR

Wanyu Zhang^{1,2}, Xiaolu Zeng^{*1,2}, Xiaopeng Yang^{1,2}, Luying Chen^{1,2}, Shichao Zhong^{1,2} ¹Beijing Institute of Technology, Beijing, 10081, China

²Yangtze Delta Region Academy of Beijing Institute of Technology, Jiaxing, ³14001, China

C0834 A LIGHTWEIGHT METHOD FOR INFRARED SMALLTARGET DETECTION

Yingrui Zhao¹, Wei Song^{2*}

¹School of Information and Communication Engineering, Beijing Information Science and Technology University, Beijing, China

²School of New Media, Beijing Institute of Graphic Communication, Beijing, China

C0841 A TWO-CHANNEL MULTI-STAGE FEATUREFUSION MEHOD FOR SAR SYNTHETIC APERTURERADAR CLASSIFICATION

Yun Liu, Ye Li , Huai-Zhang Liao, Jing-Yuan Xia*, Xun-Zhang Gao College of Electronic science National University of Defensive Technology Changsha China

C0843 MOVING TARGET DETECTION BASED ON A REDUCED-DIMENSIONALMODEL IN FDA-MIMO RADAR

Changshan He^{1,2*}, Bang Huang³, Mingming Xu², Xiaorui Li²,

Xiang Lu², RunningZhang²

¹School of Information and Electronics, Beijing Institute of Technology, Beijing, China ²Institute of Remote Sensing Satellite, China Academy of Space Technology, Beijing, China

³School of Information and Communication Engineering, University of Electronic Science and Technology of China, Chengdu, China



C0848 IMPROVED YOLOV5 FOR CONCEALED OBJECTDETECTION IN HUMAN BODY MILLIMETER WAVEIMAGES

Yuqi Li^{1,2}, Weixian Tan^{*1,2}, Pingping Huang^{1,2}, Yun Su^{1,2}, Yifan Dong^{1,2}, Yanmin Chen³, Jianxin Zhang³, Yuxin He^{1,2}

¹Inner Mongolia University of Technology, Hohhot 010051, China

²Inner Mongolia Key Laboratory of Radar Technology and Application, Hohhot 010051, China

³OBE Terahertz Science and Technology (Beijing) Co., Ltd, Beijing 100023, China

C0856 BEHAVIOR STATE RECOGNITION OF COMPLEX WINGBEATPATTERNS TARGETS BASED ON BI-LSTM

Lianjun Wang^{1,2,3}, TianRan Zhang⁴, Weidong Li^{1,2,3*}, Rui Wang^{1,2,3}, Cheng Hu^{1,2,3} ¹Radar Research Lab, School of Information and Electronics, Beijing Institute of Technology, Beijing 100081,China

²Advanced Technology Research Institute, Beijing Institute of Technology, Jinan, Shandong 250300, China

³Beijing Key Laboratory of Embedded Real-time Information Processing Technology (Beijing Institute ofTechnology), Ministry of Education, Beijing 100081, China ⁴Beijing Institute of Electronic System Engineering, Beijing 100854, China

C0864 A NOVEL ALGORITHM FOR MANEUVERING TARGET COHERENT INTEGRATION BASED ON SECOND-ORDER KEYSTONE ANDRADON FOURIER TRANSFORM

Jiefang Yang^{1,2*}, Yunhua Zhang^{1,2}, Yunpeng Mi^{1,2}, Ao Xiong^{1,2}

¹CAS Key Laboratory of Microwave Remote Sensing, National Space Science Center, Chinese Academy of Sciences, Beijing, China

²The University of Chinese Academy of Sciences, Beijing, China

C0867 IMPROVED YOLOV7 FOR SMALL OBJECTDETECTION IN HUMAN BODY MILLIMETER WAVEIMAGES

Yuxin He^{1,2}, Weixian Tan^{1,2*}, Pingping Huang^{1,2}, Yun Su^{1,2}, Yifan Dong^{1,2}, Yanmin Chen³, Yuqi Li^{1,2}

¹Inner Mongolia University of Technology, Hohhot 010051, China

²Inner Mongolia Key Laboratory of Radar Technology and Application, Hohhot 010051, China

³OBE Terahertz Science and Technology (Beijing) Co., Ltd, Beijing 100023, China

C0870 IMPROVED YOLOV5 FOR SHIP ROTATINGFRAMETARGET DETECTION IN SARIMAGES

Shihao Tian, Pingping Huang*, Weixian Tan, Yun Su, Yaolong Qi, Wei Xu, YifanDong Inner Mongolia University of Technology, Hohhot 010051, China Inner Mongolia Key Laboratory of Radar Technology and Application, Hohhot 010051, China

C0875 SCENE-ADAPTIVE INFRARED SMALL TARGET DETECTION METHOD

Zhuokai Li¹, Zipeng Zhang¹, Wenzheng Wang^{1*}
¹Beijing Institute of Technology, Beijing. China



C0911 IDENTIFICATION OF LINEAR STRUCTURES INSYNTHETIC APERTURE RADAR IMAGING

Yuhan Wen^{1*}, Congrong Han¹, Zihang Wang², Hongguang Lan¹

¹Beijing Institute of Electronic System Engineering, 52 Yongding Road, Haidian District, Beijing, China

²China Agricultural University, 17 Qinghua East Road, Haidian District, Beijing, China

C0915 THE UAV REMOTE SENSING VEHICLE TRACKINGBASED ON IMPROVED FAIRMOT

Hao Fang¹, Jiapeng Wu¹, Linbo Tang^{1*}

¹School of Information and Electronics, Beijing Institude of Technology, Beijing, China

C0921 IMPROVED AXIS ROTATION INFORMATIONGEOMETRY ALGORITHM FOR HIGH-SPEED TIMEVARYING TARGET DETECTION

Yanjun Hao^{123*}, Wei Liu¹²³

¹Nanjing Research Institute of Electronics Technology, Nanjing 210039, China

²Key Laboratory of IntelliSense Technology, CETC, Nanjing 210039, China

³Jiangsu Provincial Key Laboratory of Detection and Perception Technology, Nanjing 210039, China

C0954 RADAR HRRP CLUTTER SUPPRESSION METHODBASED ON CASCADE OF ANOMALY DETECTIONAND BINARY ACCUMULATION

Zheng Wei, Yong Du, Yilin Li, Hui Liu, Pengcheng Guo, Minggang Zhang Xi'an Electronic Engineering Research Institute, Xi'an, China

C0962 MICRO-DOPPLER FEATURE EXTRACTIONTHROUGH HELICOPTER ROTOR MODULATION

Xiaochen Zhao^{1*}, Hang Yuan¹, Zhihao Wang¹, Xiaonan Dai¹

¹Information and Navigation College, Air Force Engineering University, Xi'an, China

C0980 INTELLIGENT IDENTIFICATION METHOD OFMIGRATORY ANIMALS BASED ON WEATHERRADAR

Zimo Yang¹, Kai Cui^{1,3,4*}, Cheng Hu^{1,2}, Rui Wang^{1,2}, Xiaogang Zhang¹, Ping Zhang¹ ¹Radar Research Laboratory, School of Information and Electronics, Beijing Institute of Technology, Beijing, China, 100081

 ²Key Laboratory of Electronic and Information Technology in Satellite Navigation, BeijingInstitute of Technology, Ministry of Education, Beijing, China, 100081
 ³School of Computer Sciences, Beijing Institute of Technology, Beijing, China, 100081
 ⁴Advanced Technology Research Institute, Beijing Institute of Technology, Jinan, China, 250300

C0993 MODEL-BASED RAO AND WALD DETECTORS FORRANGE-SPREAD TARGETS IN HETEROGENEOUSCLUTTER ENVIRONMENT

Ju Wang¹, Song Duan¹, Wenjing He^{1*}, Yi Zhong¹

¹School of Information and Electronics Beijing Institute of Technology, Beijing, China



Poster Session 2: SAR and ISAR

Time: 15: 30 - 16: 30, December 4, 2023 Place: Liangjiang Grand Ballroom 1+2

Chair: Dr. Yangkai Wei, Beijing Institute of Technology, China

Dr. Linghao Li, Beijing Institute of Technology, China

Dr. Pingping Lu, Aerospace Information Research Institute, Chinese Academy of

Sciences, China

D0009 REGULARIZED ORTHOGONAL MATCHING PURSUIT BASED AIRBORNE TOMOGRAPHIC SAR INVERSION

Weihao Xu^{1,2}, Shuang Jin^{1,2}, Jing Feng^{1,2}, Jin Xu^{1,2}, Jingjing Zhang^{1,2}, Hui Bi^{1,2*}
¹College of Electronic Engineering, Nanjing University of Aeronautics and Astronautics, Nanjing, China

²Key Laboratory of Radar Imaging and Microwave Photonics, Ministry of Education, Nanjing University of Aeronautics and Astronautics, Nanjing, China

D0011 A SCIL-BASED TRANSFORMER FOR POLSAR IMAGE CLASSIFICATION

Xinyue Xin¹, Ming Li^{1*}, Yan Wu², Peng Zhang¹, Dazhi Xu¹, Jia Zheng¹

¹the National Laboratory of Radar Signal Processing, School of Electronic Engineering, Xidian University, Xi'an, China

²the Remote Sensing Image Processing and Fusion Group, School of Electronic Engineering, Xidian University, Xi'an, China

D0013 A FAST SAR IMAGE TEMPLATE MATCHING BASED ON TIME-FREQUENCY ANALYSIS

Yikun Zhao¹, Xuanmin Zhang¹, Lei Guo¹, Gang Chen¹, XingdaoWang^{2*}
¹China Academy of Space Technology, Xi'an Branch, Xi'an, China
²Suzhou Changfeng Avionics CO., LTD, Suzhou, China

D0037 3-D RECONSTRUCTION OF SPACE TARGET BASED ON ISAR IMAGE SEQUENCES

Chunxiao Wu^{1,2,3*}, Yingni Hou^{1,2,3}, Qiang Cheng^{1,2,3}, Yuhao Yang^{1,2,3}
¹Nanjing Research Institute of Electronics Technology, Nanjing 210039, China

²Key Laboratory of IntelliSense Technology, CETC, Nanjing 210039, China ³Jiangsu Provincial Key Laboratory of Detection and Perception Technology, Nanjing

210039, China

D0055 POLARIMETRIC HOLOGRAPHIC SAR 3-D IMAGING BASED ON L21-NORM REGULARIZATION: INITIAL RESULT

Jing Feng^{1,2}, Shuang Jin^{1,2}, Weihao Xu^{1,2}, Jin Xu1,2, Hui Bi^{1,2*}

¹College of Electronic and Information Engineering, Nanjing University of Aeronautics and Astronautics, Nanjing, China

²Key Laboratory of Radar Imaging and Microwave Photonics, Ministry of Education, Nanjing University of Aeronautics and Astronautics, Nanjing, China



D0091 THREE-DIMENSIONAL IMAGING OF SPATIAL SPINNING GROUP TARGETS BASED ONEXTENDED KALMAN FILTER AND INVERSE RADON TRANSFORM

Junting Yang¹, Yong Wang^{2*}

¹School of Electronics and Information Engineering, Harbin Institute of Technology, Harbin, China

²School of Electronics and Information Engineering, Harbin Institute of Technology, Harbin, China

D0094 FOUNDATION PIT DEFORMATION MEASUREMENT TECHNIQUE BASED ON GROUND-BASED INTERFEROMETRIC RADAR

Changjun Wang¹, Hanpu Zhou², Jian Wang¹, Jiake Gao³,

Yunkai Deng^{4*}, Weiming Tian⁵

¹Beijing Building Research Institute Co., Ltd. of CSCEC, Beijing China, 100076

²Radar Research Lab, School of Information and Electronics, Bejing Institute of Technology, Bejing, People's Republic of China

³Beijing Key Laboratory of Embedded Real-time Information Processing Technology, Beijing Institute of Technology, Beijing, China

⁴Chongqing Innovation Center, Beijing Institute of Technology, China

⁵Advanced Technology Research Institute, Beijing Institute of Technology, Jinan 250300, China

D0109 A NOVEL APPROACH TO PHASE ERROR ESTIMATION IN MULTI-CHANNEL SCAN SAR

Yini Lv^{1,2,3}, Lihua Zhong^{1,2*}, Mingyang Shang¹, Xiaolan Qiu¹, Chibiao Ding^{1,3}
¹Aerospace Information Research Institute, Chinese Academic of Sciences, Beijing, China

²Key Laboratory of Technology in Geo-Spatial Information Processing and Application Systems, Chinese Academy of Sciences, Beijing, China

³School of Electronic, Electrical and Communication Engineering, University of Chinese Academy of Sciences, Beijing, China

D0122 YOLO-MSSD: MULTI-SCALE SHIP DETECTION IN SAR IMAGES BASED ON SPATIAL AND CHANNEL ATTENTION

Bilang Chen¹, Zhizhuo Jiang¹, Yu Liu^{2*}, You He²

¹Shenzhen International Graduate School, Tsinghua University, Shenzhen 518055, China

² Department of Electronic Engineering, Tsinghua University, Beijing 100084, China

D014 SUPPRESSION OF DEFOCUS ALONG AZIMUTH DIMENSION FOR THZ SAR IMAGING BASED ON ADMM FRAMEWORK

Siyu Chen¹, Yong Wang^{2*}, Bin Zhao³

¹School of Electronics and Information Engineering, Harbin Institute of Technology, Harbin, China

²School of Electronics and Information Engineering, Harbin Institute of Technology, Harbin, China

³School of Electronics and Information Engineering, Harbin Institute of Technology, Harbin, China



D0142 DESIGN OF SAR IMAGING SYSTEM BASED ON MPSOC + FPGA WITH OPTIMIZATION STRATEGIES FOR CHIRP SCALING FACTOR COMPUTATION

ZhiHui Zhong^{1,2}, TingTing Qiao^{1,2}, YiZhuang Xie^{1,2*}, HuShan Lv^{1,2}

¹Radar Research Lab, Schoolof Information and Electronics, Beijing Institute of Technology, Beijing 100081, China

²Beijing Key Laboratory of Embedded Real-time Information Processing Technology, Beijing 100081, China

D0143 THE ADAPTIVE IMAGING OF OCEAN SCENE BASED ON HIGH RESOLUTION SAR SUB-LOOK ANALYSIS

Yan Jin^{1,2*}, Xiaolan Qiu^{1,2,3}, Zezhong Wang^{1,2}

¹Suzhou Key Laboratory of Microwave Imaging, Processing and Application Technology, Suzhou, China;

²Suzhou Aerospace Information Research Institute, Suzhou, China3Aerospace I nformation Research Institute (AIR), Chinese Academy of Sciences (CAS), Beijing, China

D0150 SPARSE APERTURE ISAR IMAGING METHOD BASED ON DA-ISTA NETWORK

Zhiliang Pan*, Panhe Hu, Xiaolong Su, Zhen Liu College of Electronic Science and Technology, National University of Defense Technology, Changsha, China.

D0156 LOW-OVERSAMPLED STAGGERED SAR IMAGING IN PRESENT OF ARANDOM PRI VARIATION STRATEGY

Wenjiao Chen¹, Jiwen Geng², Fanjie Meng¹, Weigang Zhu¹

¹Space Engineering University, Beijing, China

²Southeast University, Nanjing, China

D0165 AN EFFICIENT RANGE MIGRATION ALGORITHM FOR HIGH RESOLUTION MEO SAR IN HIGHLY SQUINTED CONDITION

XiaoBei Wang, Lin Liu, Yabo Liu, Yunhua Luo, Yao Zhao, Hao Sun,

Shuai Jiang*, Zhongjun Yu

The Department of Microwave Microsystems, Aerospace Information Research Institute, Chinese Academy of Sciences, Beijing, 100094, China

D0199 MONOPULSE

FORWARD-LOOKING3DIMAGINGALGORITHMBASED ONSTFT

Yufeng Liu¹, Yong Wang²

¹School of Electronics and Information Engineering, Harbin Institute of Technology, Harbin, China

²School of Electronics and Information Engineering, Harbin Institute of Technology, Harbin, China



D020 OBJECTS DETECTION UTILIZING MINIMUM ENTROPY METHOD FOR CHANNEL ERROR CALIBRATION

Zheng Haitao¹, Han Huipeng¹,Xiao Xin¹, Houjun Sun², Yin Weizhen^{1*}
¹China China Academy of Space Technology, Beijing, China

²Beijing Institute of Technology, Beijing, China

D0218 THE VIDEO SAR SIMULATION ALGORITHM BASED ON THE DEM AND SBR

Yongqiang Zhang^{1,2}, Zhiyong Song^{2v}, Gang Lei¹

¹XI'AN Electronic Engineering Research Institute, XI'AN, China;

²National Key Laboratory of Science and Technology on Automatic Target Recognition, College of Electronic Science, National University of Defense Technology, Changsha, China;

D0249 3D SPARSE SAR IMAGING BASED ON COMPLEX NONCONVEX PENALTY FUNCTION

Yangyang Wang^{1*}, Jing Gao¹, Jinjie Yao¹, Xu Zhan², Jiansheng Bai¹, Kun Li¹ School of Information and Communication Engineering, North University of China, Taiyuan, China

²School of Information and Communication Engineering, University of Electronic Science and Technology of China, Chengdu, China

D025 ISAR IMAGING METHOD FOR SPACE MANEUVERING TARGET BASED ON PARAMETER ESTIMATION

Chengxiang Zhang^{1,2},Yin Xiang^{1,2*},Tianyi Zhang³,Yu Liu^{1,2},Shining Li^{1,2}, Zhiming Wu^{1,2}

¹Beijing Institute of Technology Chongging Innovation Center, Chongging, China

²Chongging Key Laboratory of Novel Civilian Radar, Chongging, China

³School of Information and Electronics, Beijing Institute of Technology, China

D0266 SAR AIRCRAFT DETECTION IN LOW SCNR ENVIRONMENT USING AN IMPROVED FASTER RCNN WITH COHERENT SCATTERING ENHANCEMENT

Xinzheng Zhang^{1*}, Dong Hu¹, Yuqing Luo¹, Jinlin Li¹, Hui Zhu¹, Mengke Yan¹
¹School of Microelectronics and Communication Engineering, Chongqing University, Chongqing, China

D0305 AN AIRBORNE P-BAND POLARIMETRIC SYNTHETIC APERTURE RADAR TOMOGRAPHY CAMPAIGN IN HILLY AREAS

Xuelian Zhong^{1*}, Xi Chen¹

¹Key Laboratory of Aperture Array and Space Application, No.38 Research Institute, China Electronics Technology Group Corporation, HeFei, China



D0311 EDGE DETECTION IN POLSAR IMAGES BASED ON POLARIMETRIC NONSUBSAMPLED CONTOURLET TRANSFORM

Huiping Lin^{1*}, Junjun Yin², Hongmiao Wang³, Jian Yang³

¹Key Laboratory for Information Science of Electromagnetic Waves (MoE), Fudan University, Shanghai, China

²School of Computer and Communication Engineering, University of Science and Technology Beijing, China

³Department of Electronic Engineering, Tsinghua University, Beijing, China

D0313 A NEW DUAL-FREQUENCY POLARIMETRIC SAR ON HELICOPTER

Qi Li, Jinwei Li, Dong You, Jiao Liu, Sheng Zhang, Shengyuan Li, Caipin Li and Chongdi Duan

Xi'an Institute of Space Radio Technology, Shaanxi, Xi'an 710100, China

D0314 A DERAMP DOPPLER PARAMETER ESTIMATION METHOD FOR SPACEBORNE SLIDING SPOTLIGHT SAR

Min Chen^{1,2,3,4,5}, Mingyang Shang^{1,3}, Xiaolan Qiu^{1,3,4*}, Xuejiao Wen^{1,3}

¹Suzhou Key Laboratory of Microwave Imaging, Processing and Application Technology, Suzhou 215123, China

²Key Laboratory of Technology in Geo-spatial Information Processing and Application Systems, Chinese Academy of Sciences, Beijing 100190, China

³Suzhou Aerospace Information Research Institute, Suzhou 215123, China

⁴Aerospace Information Research Institute, Chinese Academy of Sciences, Beijing 100094, China

⁵School of Electronic, Electrical and Communication Engineering, University of Chinese Academy of Sciences, Beijing 100049, China

D0315 A SIGNAL RECONSTRUCTION ALGORITHM FOR DISTRIBUTED MULTICHANNEL SQUINT MISSLE-BORNE SAR

Weijin Hu¹, Ning Li^{2*}, Mengdao Xing^{1,2}

¹National Key Laboratory of Radar Signal Processing, Xidian University, Xi'an, China ²Academy of Advanced Interdisciplinary Research, Xidian University, Xi'an, China

D0324 THREE DIMENSIONAL MILLIMETER WAVE MIMO SYNTHETIC APERTURE RADAR IMAGING

Xinyuan He¹, Penghui Chen^{1*}, Jun Wang², Yujing Bai¹

¹School of Electronic and Information Engineering, Beihang University, Beijing, China ²Hangzhou Innovation Institute, Beihang University, Hangzhou, China

D0325 CHARACTERIZATION AND MITIGATION OF RFI ARTIFACTS IN OPERATIONALLY PROCESSED LUTAN-1 IMAGERY

Yifei Liu¹, Mingliang Tao^{1*}, Tao Li², Yanyang Liu³, Junli Chen⁴

¹Northwestern Polytechnical University, Xi'an, China

²Land Satellite Remote Sensing Application Center, Ministry of Natural Resources of P.R. China, Beijing, China

³Shanghai Institute of Satellite Engineering, Shanghai, China.

⁴Shanghai Academy of Spaceflight Technology, Shanghai, China

D0326 FAST MULTISCALE SAR IMAGES STITCHING BASED ON IMPROVED APAP AND OTSU ALGORITHMS

Chenyu Zhu, Xiaoyu Cong*, Yubing Han, Weixing Sheng School of Electronic and Optical Engineering, Nanjing University of Science and Technology, Nanjing, China

D0341 HIGH-RESOLUTION SLIDING-SPOTLIGHT SPACEBORNE SAR IMAGING ALGORITHM FOR KA-BAND

Feng Xiao¹, Maoqiang Jing^{2*}, Dehua He³, Guo Zhang², JiaGuo Zu³, SongBai Yu³, HanWeiSun¹, XinMin Wang¹

¹Beijing Institute of Radio Measurement, Beijing, China

²State Key Laboratory of information Engineering in Surveying, Mapping and Remote Sensing of Wuhan University, Wuhan, China

³Institute of Remote Sensing Satellites (IRSS) of the China Academy of Space Technology (CAST), Beijing, China

D0352 ANALYSIS OF UNCONTROLLED GEOMETRIC POSITIONING ACCURACY FOR L-BAND DIFFERENTIAL INTERFEROMETRIC SAR SATELLITE

Xiaoyu Shi¹, Heng Zhang^{1*}, Qi Chen¹, Huijuan Li¹, Lifeng Zhang¹, Yaqiu Yin²

¹China Siwei Surveying and Mapping Technology Co.Ltd, Beijing, China

²Land Consolidation and Rehabilitation Center, Ministry of Natural Resource, Beijing, China

D0393 EQUIVALENT CENTROID-BASED METHOD FOR VELOCITY AND POSITION ESTIMATION OF WEAK DEFOCUSED MARITIME TARGET

Siyu Xu¹, Bing Sun^{1*}, Yuming Jiang¹, Haochuan Wang¹, Yaowei Kang¹ School of Electronic and Information Engineering, Beihang University, Beijing, China

D0397 DISCUSSION ON THE UNIFIED FEATURE PARAMETER EXTRACTION FRAMEWORK FOR MULTI-POLARIMETRIC SAR

Wentao Hou¹, Zheng Lu^{1*}, Yashi Zhou¹, Dehua He¹, Xiaolei Han¹
¹Institute of Remote Sensing Satellite, China Academy of Space Technology, Beijing, China

D0400 ISAR SPARSE IMAGING EXPLOITING THE IMPROVED FULLY CONVOLUTIONAL NEURAL NETWORK

Huang Yuling¹, Pan Liangyu¹, Wang Zeyu¹, Dong Yuchen¹, Hu Changyu^{1,2*}
¹College of Electronic Information Engineering, Wuxi University, Wuxi 214000, China;
²Key Laboratory of Radar Imaging and Microwave Photonics Technology of the Ministry of Education, Nanjing University of Aeronautics and Astronautics, Nanjing 210016, China)



D0406 FOCUSING SPACEBORNE-MISSILE BISTATIC FORWARD-LOOKINGSAR USING MODIFIED AZIMUTH NONLINEAR CHIRP SCALING

Yuzhou Liu¹, Yachao Li^{1*}, Xuan Song¹, Xuanqi Wang¹, Peiyun An¹, Pei Ye²

¹National Key Laboratory of Radar Signal Processing, Xidian University, Xi'an 710071, China

²Academy of Advanced Interdisciplinary Research, Xidian University, Xi'an 710071, China

D0411 RESEARCH ON REAL-TIME IMAGING METHOD OF SPACEBORNE SAR BASED ON EMBEDDED GPU

Shuai Wang^{1*}, Hongliang Lu¹, Jili Sun^{1,2}, Xinzhi Yao¹, Wen Sun¹

¹Qilu Aerospace Information Research Institute, 250000 Jinan, China

²Aerospace Information Research Institute, Chinese Academy of Sciences, 100194 Beijing, China

D0423 PARAMETER ESTIMATION OF SATELLITE PARABOLIC ANTENNA USING ISAR IMAGES

Xing-Chao Cui, Yao-Wen Fu, Si-Wei Chen*,

College of Electronic Science and Technology, National University of Defense Technology, Changsha, China

D043 SAR IMAGING WITH TRAVELING WAVE ARRAY ANTENNA

Wenshuai Zhai^{1,2*}, Yunhua Zhang^{1,2}

¹National Space Science Center, Chinese Academy of Sciences, Beijing, China ²CAS Key Laboratory of Microwave Remote Sensing, Beijing, China

D0430 CULTIVATED LAND EXTRACTION USING SHORT TIME SERIES LT-1 SAR IMAGES

Ji Cheng^{1,2*}, Jie Ge^{1,2}, Yu Lei^{1,2}, Chen Li^{1,2}, Jiajia Yang^{1,2},

¹Sichuan Academy of Land Science and Technology (Sichuan Satellite Application Technology Center), Chengdu, China

²Key Laboratory of Investigation and Monitoring Protection and Utilization for Cultivated Land Resources, Ministry of Natural Resources, Chengdu, China

D0441 HIGH FREQUENCY DATA ACQUISITION DESIGN ALGORITHM BASED ON HIERARCHICAL OPTIMIZATION OF GNSS-INBSAR

Jiahao Gao¹², Feifeng Liu^{12*}, Ruihong Lv¹²

¹School of Information and Electronics, Beijing Institute of Technology, Beijing, China ²Key Laboratory of Electronic and Information Technology in Satellite Navigation (Beijing Institute of Technology), Ministry of Education, Beijing 100081, China

D0449 AN IMPROVED FUSION OF SAR AND VISIBLE IMAGES

Beile Niu¹, Liangqi Duan², Lanyu Li^{3*}

¹Nanjing Institute of Electronic Technology, Nanjing, China

²Nanjing Institute of Electronic Technology, No.8 Guorui Road, Nanjing Yuhua Economic Development Zone, Nanjing, China

³Nanjing Institute of Electronic Technology, No.8 Guorui Road, Nanjing Yuhua Economic Development Zone, Nanjing, China



D0453 AN EFFICIENT FAST FACTORIZED BACK-PROJECTED ALGORITHM FOR BISTATIC FORWARD-LOOKING SAR IMAGING

Lei Ran¹, Zeyuan Dong¹, Jiani Wang¹, Zheng Liu¹ and Rong Xie¹
¹National Key Laboratory of Radar Signal Processing, Xidian University, 710071, Xi'an, China

D0455 SEMANTIC ENHANCED IMAGE BLENDING FOR SPACEBORNE SAR AIRPORT TARGETS

Yi Kuang¹, Yingbing Liu¹, Wei Hu^{1*}, Xiaoming Xie¹, Fan Zhang¹
¹College of Information Science and Technology, Beijing University of Chemical Technology, Beijing, China

D0460 SAR ATR BASED ON A DEEP FEATURE FUSION NETWORK WITH LIMITED MEASURED DATA

Xiaokun Sun¹, Yang Chen¹, Yifei Wang¹, Deliang Xiang^{2,3}, Yanjiao Yang⁴, Canbin Hu^{1*}
¹College of Information Science and Technology, Beijing University of Chemical Technology, Beijing, China

²Beijing Advanced Innovation Center for Soft Matter Science and Engineering, Beijing University of ChemicalTechnology, Beijing, China

³Interdisciplinary Research Center for Artificial Intelligence, Beijing University of Chemical Technology, Beijing, China

⁴Beijing Electro-Mechanical Engineering Institute, Beijing, China

D0461 RAPID THREE-DIMENSIONAL RECONSTRUCTION FOR MICRO-MOTION TARGET BASED ON THE LOW-RANK STATE-SPACE

Mingming Jin¹, Jun Wang¹, Chi Zhang³, Shaoming Wei^{1*},Peijie Hao⁴, Xiang Zhang⁴, Yuge Han⁵

¹School of Electronic Information Engineering, Beihang University, Beijing, China

²Hangzhou Innovation Institute of Beihang University, Hangzhou, China

³School of Aerospace Engineering, Tsinghua University, Beijing, China

⁴State Grid Yulin Electric Power Supply Company, Shaanxi, China

⁵Xian BV Smart Connectivity Technology Company, Shaanxi, China

D0491 OPTICAL AND SAR IMAGE REGISTRATION BASED ON THE INTERSECTION OF SHALLOW AND DEEP SCALE FEATURE POINTS

Canbin Hu¹, Runze Zhu¹, Xiaokun Sun^{1*}, Xinwei Li¹, Deliang Xiang¹, Yanjiao Yang² ¹College of Information Science and Technology, Beijing University of Chemical Technology, Beijing, China

²Beijing Electro-Mechanical Engineering Institute, China

D0496 AN EFFICIENT COHERENCE-GUIDED CONVOLUTIONAL SPARSE CODING METHOD FOR INTERFEROMETRIC PHASE RESTORATION

Zhange Shi¹, Xiang Ding¹, Jian Kang^{1*}, Jialiang Cao², Yusong Bai¹, Anping Zhang¹ School of Electronic and Information Engineering, Soochow University, 215006, Suzhou, China

²School of Mathematics and Computer Science, Hebei Normal University for Nationalities, 067000, ChengDe, China



D0504 AUTOMATIC FUSION METHOD OF SAR IMAGE AND ELECTRONIC ROAD MAP BASED ON ROAD NETWORK EXTRACTION

Ziqiang Meng*, Chengjun Lu, Guanglei Zhang AVIC Leihua Electronic Technology Institute, Wuxi 214063, China

D0507 A DEEP SIMILARITY-BASED NETWORK WITH COMPOUND REGULARIZATION FOR UNSUPERVISED POLSAR IMAGE CLASSIFICATION

Yixin Zuo^{12*}, Guangzuo Li¹², Wenjuan Ren¹²

¹Research Department of Cyber-electromagnetic Space Information Technology, Chinese Academy of Sciences, Beijing 100094, China

²Aerospace Information Research Institute, Chinese Academy of Sciences, Beijing 100094, China

D0508 AN EFFICIENT AZIMUTH SAMPLING DESIGN NETWORK FOR SPARSE SAR IMAGING

Yuwei Wu $^{1,2,3,4,5},$ Zhe Zhang 2,3,4,5* , Xiaolan Qiu $^{2,3,4,5},$ Yao Zhao 6, Weidong Yu $^{1,2,5},$ RuizhenSong 1,2,5

¹Department of Space Microwave Remote Sensing System, Beijing, 100090, China.

²Aerospace Information Research Institute, Chinese Academy of Sciences, Beijing 100094, China

³Key Laboratory of Intelligent Aerospace Big Data Application Technology, Suzhou 215123, China

⁴Suzhou Aerospace Information Research Institute, Suzhou 215123, China

⁵School of Electronic, Electrical and Communication Engineering, University of Chinese Academy of Sciences, Beijing 100049, China

⁶Guangdong University of Technology, Guangzhou, Guangdong, China.

D0537 SAR IMAGE SUPER-RESOLUTION AND TARGET DETECTION CLOSED-LOOP NETWORK WITH EDGE ENHANCEMENT AND FEATURE FEEDBACK

Jia Yujia, Zhang Siqian*, Tang Tao, Kuang Gangyao College of Electronic Science and Technology, National University of Defense Technology, Changsha, China

D0567 CSAR-NET:A COMPLEX-VALUEDCONVOLUTIONALNEURAL NETWORK WITH CVMAXPOOL FOR SAR TARGET RECOGNITION

Dandan Zhao^{1,3}, Zhe Zhang^{1,2*}, Xiaolan Qiu^{1,2}, Jian Kang⁴, Yirong Wu^{1,2}
¹Suzhou Key Laboratory of Microwave Imaging, Processing and Application
Technology, and Suzhou Aerospace Information Research Institute, Suzhou, China
²Aerospace Information Research Institute, Chinese Academy of Sciences, Beijing, China.

³School of Information and Communication Engineering, Hainan University, Haikou 570228, China

⁴Soochow University, Suzhou, China



D0568 MARITIME MOVING TARGET LOCALIZATION METHOD BASED ON MULTI-STATION GNSS-S RADAR SAR IMAGES

Xin Liu¹, Zongqiang Liu^{1*}, Chuang Zhang¹, Zhenghuan Xia¹

¹State Key Laboratory of Space-Ground Integrated Information Technology, Beijing Institute of Satellite Information Engineering, Beijing, 100095, China

D0570 POL-ISAR SPACE TARGET COMPONENT SALIENCE CHARACTERISTIC WITH POLARIMETRIC ROLL-INVARIANT FEATURES

Ming-Dian Li¹, Shun-Ping Xiao¹, Si-Wei Chen^{1*}

¹College of Electronic Science and Technology, National University of Defense Technology, Changsha, China,

D0571 A FAST METHOD FOR FOCUSING AZIMUTH CYCLICALLY INTERRUPTED SAR ECHO VIA DECONVOLUTION

Yulei Qian^{1*}, Pengfei Leng¹, Zhenyu Jia¹, Xingchen Zhu¹, Huaxing Kuang¹, Yuanpeng Liu¹, Yimian Dai²

¹Nanjing Marine Radar Institute, Nanjing, China

²Cellege of Computer Science and Engineering, Nanjing University of Science and Technology, Nanjing, China

D0582 SPACEBORNE SAR RESOLUTION ANALYSIS AND PARAMETER DESIGN METHOD BASED ON WAVENUMBER SPECTRUM

Quan Chen^{1*}, Shangtan Tu¹, Xin Lin^{1*}, Likang Xing², Chuheng Tang¹, Xingvi Su¹, YanJiang¹,

¹Shanghai Institute of Satellite Engineering, Shanghai, China,

²The 54th Research Institute of China Electronics Technology Group Corporation, Shijiazhuang, China

D0585 ADAPTIVE THRESHOLDING FOR MULTI-TEMPORAL SAR INTERFEROMETRY

Siyu Cheng¹, Fengming Hu^{1*}

¹the Key Laboratory for Information Science of Electromagnetic Waves (MoE),Fudan University, Shanghai 200433, China

D0588 AN AUTOFOCUS NETWORK FOR MULTI-CHANNEL PHASE ERRORS WITH APPLICATION TO TOMOSAR IMAGING

Muhan Wang^{1,2,3,4,5}, Silin Gao^{1,4,5}, Zhe Zhang^{2,3*}, Xiaolan Qiu^{2,3,4}

¹Key Laboratory of Technology in Geo-spatial Information Processing and Application System, Chinese Academyof Sciences, Beijing 100190, China

²Key Laboratory of Intelligent Aerospace Big Data Application Technology, Suzhou 215123, China

³Suzhou Aerospace Information Research Institute, Suzhou 215123, China

⁴Aerospace Information Research Institute, Chinese Academy of Sciences, Beijing 100094. China

⁵School of Electronic, Electrical and Communication Engineering, University of Chinese Academy of Sciences, Beijing 100049, China



D0590 ISAR IMAGING OF MANEUVERING TARGETS USING SYNCHRONOUS EXTRACTION TRANSFORMATION UNDER LOW SNR

Min Bao¹, Zhenhao Jia¹, Xin Du², Zhiyu Wang¹, Chengzeng Chen³

¹School of Electronic Engineering, Xidian University, 710071, Xi'an, China

²Beijing Institute of Radio Measurement, 100854, Beijing, China

³Laboratory of Pinghu, Beijing Institute of Radio Measurement, 314200, Pinghu, China

D0593 LARGE-RANGE AND HIGH-RESOLUTION 3-D AND 4-D SAR IMAGING-THE CASE STUDY OF SHANGHAI

XueAo Bai¹, Hong Li¹, Xiao Wang^{1*}

¹College of Computer and Information Engineering, Nanjing Tech University, Nanjing, 211816, China

D0626 RESEARCH ON IMAGING COORDINATE SYSTEM OF TIME-DOMAIN ALGORITHM IN BI-SAR SYSTEM

Peiyun An¹, Tianyi Cai², Yachao Li^{1*}, Qin Zhong³, Xuanqi Wang¹, Yuzhou Liu¹

¹National Key Laboratory of Radar Signal Processing, Xidian University, Xi'an, China

²Beijing Institute of Remote-Sensing Equipment, Beijing, China

³Academy of Advanced Interdisciplinary Research, Xidian University, Xi'an, China

D0634 DEMONSTRATION OF P BAND UAV BISTATIC SAR EXPERIMENT AND IMAGING PROCESSING

Xinnong Ma¹, Linghao Li^{1*}, Zegang Ding^{1,2}

¹School of Information and Electronics, Beijing Institute of Technology, Beijing, China ²Beijing Key Laboratory of Embedded Real-Time Information Processing Technology, Beijing, China

D0640 CLUSTERING-BASED TIME-FREQUENCY DOMAIN ADAPTIVE SAR INTERFERENCE SUPPRESSION

Xi Cen¹, Tong Gu², Yachao Li^{1*}, Sizhe Zhao³, Dongning Fu⁴, Jiarui Yang¹

¹The National Key Laboratory of Radar Signal Processing, Xidian University, Xi'an, China

²Hangzhou Institute of Technology, Xidian University, Hangzhou, China

³The 39th Research Institute of China Electronics Technology Group Corporation, Xi'an, China

⁴HWA-NCUT Radar RF Simulation Laboratory, Beijing, China

D0643 AN AUTOFOCUS ALGORITHM FOR MOVING TARGET WITH MICRO-MOTIONIN HIGH-RESOLUTION SAR IMAGE

Boyu Jia^{1,2*}, Xiao Dong¹, Yunhua Zhang^{1,2}

¹CAS Key Laboratory of Microwave Remote Sensing, National Space Science Center, Chinese Academy of Sciences, Beijing, China

²University of Chinese Academy of Sciences, Beijing, China



D0648 CHARACTERISTIC ANALYSIS OF HIGH-ORBIT SAR ECHO BASED ON SPHERICAL EARTH'S SURFACE

Shuting Guo¹, Heli Gao², Lei Liu², Qianyu Deng¹, Jiping Wang¹, Xinhua Mao^{1*}

¹Key Laboratory of Radar Imaging and Microwave Photonics, Ministry of Education, Nanjing University of Aeronautics and Astronautics, Nanjing, China ²Institute of Remote Sensing Satellite, China Aerospace Science and Technology Corporation, Beijing, China

D0668 TENSOR COMPLETION-BASED ISAR IMAGING WITH SPARSE SAMPLING

Biqin Tan¹, Bangjie Zhang², Chengye Wu, Mengjie Jiang, Lizhong Jiang, Gang Xu^{3*}

¹The State Key Laboratory of Millimeter Waves, Southeast University, 210096,
Nanjing, China

²Shanghai Radio Equipment Research Institute Shanghai, China

D0674 HRRP SCATTERING CENTER ESTIMATION BASED ON MODELLEDNEURAL NETWORK

Yu-ang Zhang^{1,2,3}, Na Zhou^{1,2,3,4}, Yanhua Wang^{1,2,3,4,5}, Liang Zhang^{1,2,3*}
¹School of Information and Electronics, Beijing Institute of Technology, Beijing 100081, China

²The Electromagnetic Sensing Research Center of CEMEE State Key Laboratory,Beijing Institute of Technology. Beijing 100081, China ³Beijing Key Laboratory of Embedded Real-time Information Processing Technology, Beijing 100081, China

⁴Beijing Institute of Technology Chongqing Innovation Center, Chongqing 401120, China

⁵Advanced Technology Research Institute, Beijing Institute of Technology, Shandong 250300, China

D0680 UNSUPERVISED POLARIZATION FEATURES SELECTION NETWORK FOR POLSAR IMAGECHANGE DETECTION BASED ON ATTENTION MECHANISM

Xueting Shan¹, Han Li^{1*}, Ziwen Wang¹, Zegang Ding^{1,2}

¹School of Information and Electronics, Beijing Institute of Technology, Beijing, China ²Chongqing Innovation Center, Beijing Institute of Technology, Chongqing, China

D0691 MULTI-FALSE-TARGET DECEPTIVE JAMMING BASED ON FDA FOR SAR REAL TARGET CANCELLATION

Yamin Gao^{1*}, Jinghong Xue¹

¹School of Information Science and Engineering, Harbin Institute of Technology (Weihai), Weihai, China



D0693 RESEARCHES ON POLARIMETRIC DECOMPOSITION AND 3DCNN FOR ARCTIC SEA ICE CLASSIFICATION USING GAOFEN-3 FULLY POLARIMETRIC SAR DATA

Wenyi Zhang $^{\rm l}$, Jiande Zhang $^{\rm 2*}$, Qingwei Chu $^{\rm l}$, Xiangyu Dai $^{\rm l,3}$, Hao Ding $^{\rm l}$, Guangzuo Li $^{\rm l}$

¹Aerospace Information Research Institute, Chinese Academy of Sciences, No. 9 Dengzhuang South Road,Beijing, China

²QiLu Aerospace Information Research Institute, No. 44 Industry North Road, Jinan, China

³University of Chinese Academic of Sciences, No. 19 Yuquan Road, Beijing, China

D0708 ONLINE TRAJECTORY PLANNING OF BISTATIC SAR BASED ON REGULARISED EXTREME LEARNING MACHINE

Zhifeng Luo^{1*}, Zhichao Sun¹, Huarui Sun¹, Junjie Wu¹, Jianyu Yang¹
¹University of Electronic Science and Technology of China, Chengdu, China

D0709 ASSESSMENT OF THERMAL NOISE IMPACT ON SEA ICE CLASSIFICATION USING SENTINEL-1 IMAGES AND U-NET

Yan Huang¹, Yibin Ren², Yanlei Du¹, Xiaofeng Yang^{1*}

¹State Key Laboratory of Remote Sensing Science, Aerospace Information Research Institute, Chinese Academyof Sciences, 100101, Beijing, China

²CAS Key Laboratory of Ocean Circulation and Waves, Institute of Oceanology, Chinese Academy of Sciences,266071, Qingdao, China

D0711 A FAST ERROR PHASE CORRECTION ALGORITHM FOR IMAGING RADAR BASED ON DOMINANT SCATTERERS

Bo Pang^{1,2}, Dahai Dai^{1,2*}, Shiqi Xing^{1,2}, Yongzhen Li^{1,2}

¹State Key Laboratory of Complex Electromagnetic Environment Effects on Electronics and Information System, National University of Defense Technology, Deya Road No.109, Changsha, China

²College of Electronic Science and Technology, National University of Defense Technology, Deya Road No.109, Changsha, China

D0717 A NOVEL METHOD FOR REFOCUSING SWING SHIPS ON SAR IMAGES UNDER LONG SYNTHETIC APERTURE TIME

Jin Wang¹, Xiangguang Leng^{1*}, Zhongzhen Sun¹, Kefeng Ji¹ College of Electronic Science and Technology, National University of Defense Technology, Changsha 410073

D0721 EVALUATION ON EXTRACTION METHODS OF TROPICAL CYCLONE WIND DIRECTION USING SAR IMAGERY

Chao Fang^{1,2}, Yanlei Du^{1*}, Xiaofeng Yang¹

¹State Key Laboratory of Remote Sensing Science, Aerospace Information Research Institute, Chinese Academy of Sciences, Beijing, China

²University of Chinese Academy of Sciences, Beijing, China



D0727 INTELLIGENT ASSOCIATION ALGORITHM FOR MULTI-ANGLE SAR IMAGES BASED ON MULTI-FEATURE FUSION

Shichen Shan, Xiaoyu Cong*, Yubing Han, Weixing Sheng School of Electronic and Optical Engineering, Nanjing University of Science and Technology, Nanjing, China

D0731 A HIGH-PRECISION SLIDING SPOTLIGHT ANDTOPS SAR GEO-LOCATION METHOD

Yang Juanjuan*, Lei Suli, Gao Yang, Dang Hongxing ¹China Academy of Space Technology, Xi'an, China

D0732 WATER EXTRACTION USING SPACEBORNE KA-BAND SAR IMAGES

Jialei Wang¹, Jinglin Zhang³, Guo Zhang^{1*}, Yanjun Zhang³, Hanwei Sun², MaoqiangJing¹, Hongzhan Li¹

¹The State Key Laboratory of Information Engineering in Surveying, Mapping and Remote Sensing(LIESMARS), Wuhan University, China

²Beijing Institute of Radio Measurement, Beijing, China

³State Key Laboratory of Water Resources Engineering and Management of Wuhan University, Wuhan, China

D0734 PARAMETERIZED AND STRUCTURED 2-D CONTROLLABLE SAR JAMMING: NEW INSIGHTS AND FRAMEWORK

Yu Wang, Guodong Jin*, Daiyin Zhu

Key Laboratory of Radar Imaging and Microwave Photonics, Ministry of Education Nanjing University of Aeronautics and Astronautics, Nanjing, China

D0739 A SHIP IMAGING METHOD WITH ROTATIONAL MOTION BASED ON EMPIRICAL MODAL DECOMPOSITION

Nuorun Chen^{1,3}, Chang Cui^{2,3,*}, Jiacheng Yang^{2,3}, Xichao Dong^{2,3}

¹School of Electronic and Information Engineering, Chongqing Three Gorges University, Chongqing, China

²School of Information and Electronics, Beijing Institute of Technology, Beijing, China ³Beijing Institute of Technology Chongqing Innovation Center, Chongqing, China

D0740 A HIGH-RESOLUTION SAR IMAGING METHOD WITH MULTIFREQUENCY PULSE DIVERSITY MODE

Zhiwei Li¹, Mengdi Zhang^{1*}, Shiyin Li¹, Hongyi Lu¹

¹School of Information and Control Engineering, China University of Mining and Technology, Jiangsu, China

D0748 SUPPRESSION OF AZIMUTH AMBIGUITY IN SAR IMAGES BASED ON MULTIPLE PRF CYCLING ANDCOMPLEX IMAGE DECONVOLUTION

Boyuan Dong¹, Zongbo He¹, Jin Cao¹, Yuan Wen¹, Bo Meng¹, Qiang Zhang^{1*}
¹Institute of Spacecraft System Engineering, China Academy of Space Technology, Aerospace City, Haidian District, Beijing, China



D0760 ELIMINATION OF IONOSPHERIC PHASE IN SAR INTERFEROMETRY WITH DEEP CONVOLUTIONAL NEURAL NETWORK

Zhilong Lin^{1,2*}, Gen Li¹, Yangkai Wei^{1,3}, Zegang Ding^{1,2,3}

¹Radar Research Lab, School of Information and Electronics, Beijing Institute of Technology, Beijing, China

²Yangtze Delta Region Academy of Beijing Institute of Technology, Jiaxing, Zhejiang, China

³Beijing Institute of Technology Chongqing Innovation Center, Chongqing, China

D0763 EVALUATION AND REFINEMENT OF INTERFEROMETRIC BASELINE OF LT-1 SAR DURING THE IN-ORBIT TESTING PHASE

Xinyou Song¹, Lei Zhang^{1*}, Tao Li², Baocheng Lei¹

¹College of Surveying and Geo-Informatics, Tongji University, Shanghai, China ²Land Satellite Remote Sensing Application Center, Ministry of Natural Resources of P.R., Beijing, China

D0769 A DOMAIN ADAPTATION DETECTOR FOR HETEROGENOUS SAR IMAGE OBJECT DETECTION

Xin Zhang^{1*}, Siyuan Zhao²

¹China Aeroapace System Simulation Technology (Beijing) Co, Ltd., Beijing, China ²Institute of Information and Navigation, Air Force Engineering University, Xi'an, China

D0775 A NOVEL IMAGE FUSION METHOD FOR JOINT ISAR-AND-OPTICAL OBSERVATION COMBING NSCT AND PADCPCNN

Ze Wang¹, Lei Liu^{1*}, Feng Zhou¹

¹Key Laboratory of Electronic Information Countermeasure and Simulation Technology of Ministry of Education, Xidian University, Xi'an, China

D0789 COHERENCE FEATURE MODELLING FOR SINGLE-BASELINE POL-INSAR

Xiaofan Sun^{1*}, Shuai Jiang¹, Chong Song²

¹Beijing Institute of Spacecraft System Engineering, China Academy of Space Technology, Beijing 100094, China

²National Key Laboratory of Microwave Imaging Technology, Aerospace Information Research Institute, Chinese Academy of Sciences, Beijing 100190, China

D0790 A DEEP NEURAL NETWORK FULL-FLOW IMAGING METHOD FOR SAR MOVING TARGETS

Jie Li¹, Yaquan Han¹, Jiarui Wang¹, Jia Deng¹, Haifeng Huang^{1*}
¹School of Electronics and Communication Engineering, Sun Yat-sen University, Shenzhen, China

D0803 AN IMPROVED MOTION COMPENSATION APPROACH FOR AIRBORNE SAR WITH EXTREMELY SMALL INCIDENT ANGLE

Xintian Zhang¹, Shiyang Tang¹, Linrang Zhang¹

¹National Key Laboratory of Radar Signal Processing, Xidian University, Xi'an 710071, China



D0806 A BASELINE DISTRIBUTION SCHEME FOR SWARM UAVS MULTISTATIC SAR TOMOGRAPHIC IMAGING

Yulin Ao, Dong Feng, Daoxiang An

College of Electronic Science and Technology, National University of Defense Technology, Changsha, China

D0808 THE APPLICATION OF THE ALTERNATE DESCENT CONDITIONAL GRADIENT METHOD IN TOMOGRAPHIC SAR OFF-GRID IMAGING

Mingxiao Shao^{1,3,4}, Cikang Su^{1,3,4*}, Zhe Zhang^{2,3,4*}, Bingchen Zhang^{1,3,4}

¹the Key Laboratory of Technology in Geo-spatial Information Processing and Application System, Chinese Academy of Sciences, Beijing, China.

²Suzhou Key Laboratory of Microwave Imaging, Processing and Application

Technology, and Suzhou Aerospace Information Research Institute, Suzhou, Jiangsu, China

³Aerospace Information Research Institute, Chinese Academy of Sciences, Chinese Academy of Sciences, Beijing, China.

⁴School of Electronic, Electrical and Communication Engineering, University of Chinese Academy of Sciences, Beijing, China.

D0809 ANALYSIS AND COMPENSATION OF DOPPLER SHIFT EFFECT OF GNSS-S RADAR

Tao Zhang^{1,2*}, Changhu Xue^{1,2}, Zongqiang Liu^{1,2}, Zhenghuan Xia^{1,2}, Chuang Zhang^{1,2}
¹State Key Laboratory of Space-Ground Integrated Information Technology, Beijing, China

²Beijing Satellite Information Engineering Institute, Beijing, China

D0816 MULTICHANNEL SPACEBORNE SAR SQUINTED SLIDING SPOTLIGHT IMAGING WITH NONLINEAR CHIRP SCALING

Sai Xiao^{1,2}, Pengnan Zheng¹, Xuan Wang¹, Hui Kuang⁴, Yan Wang^{1,2,3*}

¹Radar Research Lab, School of Information and Electronics, Beijing Institute of Technology, Beijing 100081, China

²Yangtze Delta Region Academy of Beijing Institute of Technology, Jiaxing, Zhejiang 314019, China

³Beijing Institute of Technology Chongqing Innovation Center, Chongqing 401120, China

⁴Remote Sensing Satellite General Department of China Academy of Space Technology, Beijing 100094, China

D0819 RESEARCH ON MILLIMETER-WAVE HOLOGRAPHIC IMAGING ALGORITHM BASED ON CONVOLUTIONAL INTEGRATION

Weixian Tan^{1,2}, Huan Wang^{1,2*}, Pingping Huang^{1,2}, Yaolong Qi^{1,2},

Wei Xu^{1,2}, YanminChen³, Jianxin Zhang³

¹Inner Mongolia University of Technology, Hohhot 010051, China

²Inner Mongolia Key Laboratory of Radar Technology and Application, Hohhot 010051, China

³OBE Terahertz Science and Technology (Beijing) Co., Ltd, Beijing 100023, China



D0831 RETRIEVAL OF OCEAN SURFACE CURRENT FROM GF-3 SAR IMAGERY USING DOPPLER SHIFT

Jianing Shao^{1,2}, Yanlei Du^{1*}, Xiaofeng Yang¹

¹State Key Laboratory of Remote Sensing Science, Aerospace Information Research Institute, Chinese Academy of Sciences, Beijing, China

²University of Chinese Academy of Sciences, Beijing, China

D0850 AN EXTENDED FREQUENCY NONLINEAR CHIRP SCALING ALGORITHM FOR HIGH-SPEED HIGH-SQUINT SAR WITH CURVED TRAJECTORY

Kun Deng¹, Yan Huang^{1*}, Zhanye Chen¹, Dongning Fu^{2,3}, Yating Chen¹, Weidong Li¹ ¹State Key Lab of Millimeter Waves, Southeast University, Nanjing 210096, China ²Hwa Create Technology Cop., Ltd., Beijing 100193, China ³HWA-NCUT Radar RF Simulation Laboratory, Beijing 100114, China

D0855 THEORETICAL LIMIT OF VARYING PULSE INTERVAL ABILITY TO SPACEBORNE SAR TERRAIN MATCHING CURVED IMAGING

Jinyang Huang¹, Yan Wang^{1,2,3*} Ke Chen¹, Hui Kuang⁴, Zegang Ding^{1,2,3}

¹Radar Research Lab, School of Information and Electronics, Beijing Institute of Technology, Beijing 100081,China

²Yangtze Delta Region Academy of Beijing Institute of Technology, Jiaxing 314019, China

³Beijing Institute of Technology, Chongqing 401331, China

⁴Remote Sensing Satellite General Department of China Academy of Space Technology, Beijing, 100094, China

D0860 COHERENT MOTION COMPENSATION INTEGRATED WITH FAST TIMEDOMAIN ALGORITHM FOR CIRCULARSAR IMAGING

Jialong Li, Haobo Zhu, Yifei Luo, Zao Wang, Song Zhou School of Information Engineering Nanchang University, Nanchang, China

D0862 RESOLVING RANGE AMBIGUITY IN EPC SAR BASED ON BEAMPATTERN PRECISE CONTROL

Yangyang Liu¹, Lan Lan^{1*}, Jingwei Xu¹, Guisheng Liao¹, Yongwei Zhang²
¹National Key Lab of Radar Signal Processing, Xidian University, No.2 South Taibai Road, 710071, Xi'an, China

²Department of Space Microwave Remote Sensing System, Aerospace Information Research Institute, Chinese Academy of Sciences, Beijing 100190, China

D0892 SYSTEM SENSITIVITY TESTING BASED ON L-BAND DIFFERENTIAL IMTERFEROMETRIC SAR SATELLITE

Linda Feng¹, Heng Zhang¹, Qi Chen¹, Guojun Wang^{2*}, Yongpeng Gao¹, WentingLiu¹
¹China Siwei Surveying and Mapping Technology Co.ltd, Beijing, China
²Aerospace Information Innovation Research Institute, Chinese Academy of Sciences, 9
Dengzhuang South Road, Haidian District, Beijing, China



D0897 AN IMPROVED DEEP ACTIVE LEARNING METHOD FOR SAR SHIP DETECTION

Jiangwei Liu¹, Fei Ma^{1*}, Qiang Yin¹, Fan Zhang¹

¹College of Information Science and Technology, Beijing University of Chemical Technology, Beijing, China

D0898 UNSUPERVISED SALTLAKE WATER EXTRACTION USING DEM AND DUAL-POLARIZATION SAR

Pengfei Wang¹, Fei Ma^{1*}, Qiang Yin¹, Fan Zhang¹

¹College of Information Science and Technology, Beijing University of Chemical Technology, Beijing, China

D0899 CROSS-DOMAIN SAR DETECTION METHOD BASED ON SALIENT OBJECT ALIGNMENT

Kaiou Hu¹, Hongjie Wan¹, Fei Ma^{1*}

¹College of Information Science and Technology, Beijing University of Chemical Technology, Beijing, China

D0901 RETRIEVAL OF NEARSHORE BATHYMETRY FROM SPACEBORNE SAR DATA COMBINING NRCS AND DOPPLER SHIFT

Jiamin Lin¹, Jian Wang¹, Xiaoqing Wang^{1*}

¹School of Electronics and Communication Engineering, Sun Yat-Sen University, Shenzhen, China

D0905 SHIP DETECTION IN SAR IMAGES BASED ON DATA AUGMENTATION AND ATTENTION MECHANISM

Futing Zhang, Qiang Yin*, Fan Zhang, Fei Ma, Yongsheng Zhou College of Information Science and Technology, Beijing University of Chemical Technology, Beijing, China

D0909 SUBSIDENCE MONITORING WITH POLARIMETRIC PHASE AND MULTI-TEMPORAL INSAR TECHNIQUES IN KUNMING CHANGSHUI INTERNATIONAL AIRPORT

Mingchun Wen¹, Mengshi Yang², Zhifang Zhao^{2*}

¹Institute of International Rivers and Eco-Security, Yunnan University, Kunming, China ²School of Earth Sciences, Yunnan University, Kunming, China

D0926 FULL APERTURE PHASE ERROR ESTIMATION FOR SPACEBORNE SPOTLIGHT SAR

Wenbin Gao^{1*}, Li Li¹, Peihe Liu¹

¹Department of Electronic and Communication Engineering, Beijing Electronic Science and Technology Institute, Beijing, China

D0927 CALIBRATION OF DEM GENERATION BY USING LUTAN-1 BISTATIC SAR DATA

Peizhen Li^{1,2}, Zhiwei Li¹, Tao Li^{2*}, Xiaoqing Zhou², Xiang Zhang²

¹Central South University, 410083, ChangSha, China

²Land Satellite Remote Sensing Application Center, MNR, 100048, Beijing, China



D0928 ESTIMATION AND CALIBRATION OF UAV TRAJECTORY DEVIATION FOR THROUGH-WALL RADAR DETECTION

Luying Chen^{1,2}, Xiaolu Zeng*^{1,2}, Xiaopeng Yang^{1,2}, Wanyu Zhang^{1,2}, Shichao Zhong^{1,2} ¹Beijing Institute of Technology, Beijing,100081, China ²Yangtze Delta Region Academy of Beijing Institute of Technology, Jiaxing, 314001,

²Yangtze Delta Region Academy of Beijing Institute of Technology, Jiaxing, 314001 China

D0929 SEPARABILITY ANALYSIS OF SHIP TARGETS BASED ON COMPACT POLARIMETRIC SAR FEATURES CONSTRUCTION

Zhaoxiang Ma, Qiang Yin*, Fengyuan Zhang, Fei Ma, Fan Zhang College of Information Science and Technology, Beijing University of Chemical Technology, Beijing, China

D0936 RFISM-NET: AN INTERFERENCE SEGMENTATION AND MITIGATION NETWORK FOR SAR

Xiaoyu Xu¹, Weiwei Fan¹, Feng Zhou^{1*}, Yunan Sun²

¹Key Laboratory of Electronic Information Countermeasure and Simulation Technology of Ministry of Education, Xidian University, Taibai South Road No.2, Xi'an, China ²Nanjing Military Repretitive Bureau, Nanjing, China

D0949 FEW-SHOT CLASS-INCREMENTAL SAR TARGET CLASSIFICATION BASED ON CLASS-AWARE BILATERAL DISTILLATION

Peng Li^{1*}, Xiaowei Hu¹, Cunqian Feng¹, Weike Feng¹ Air force Engineering University, Xi'an, China

D0974 DEVELOPMENT AND APPLICATION ANALYSIS OF LOW-COST DECOY TARGET AIRCRAFT

Xu Jun

The 38th Research Institute of China Electronics Technology Group Corporation, HeFei, China

D0988 INNOVATIVE POL-INSAR MODEL SYSTEM BASED ON GAMMA DISTRIBUTION: THEORETICAL UNIFICATION OF SEVERAL MODELS

Xiaofan Sun^{1*}, Shuai Jiang¹, Chong Song²

¹Beijing Institute of Spacecraft System Engineering, China Academy of Space Technology, Beijing 100094, China

²National Key Laboratory of Microwave Imaging Technology, Aerospace Information Research Institute, Chinese Academy of Sciences, Beijing 100190, China

D0994 A METHOD FOR VELOCITY ESTIMATION OF MOVING TARGETS BASED ON MULTI-ANGLE SAR IMAGE SEQUENCES

Zhibin Wang^{1*}, Qingjun Zhang¹, Zheng Lv¹, Jiuli Liu¹, Yashi Zhou¹, Taoli Yang²
¹Institute of Remote Sensing Satellite, China Academy of Space Technology, Beijing, China

²University of Electronic Science and Technology of China, Chengdu, China



D0998 A CONVOLUTIONAL AND VARIANT VISUAL TRANSFORMER FUSION NETWORK FOR SMALL SHIP DETECTION IN SAR IMAGES

Shengye Xu¹, Xinghai Hou², Li Lin³, Fukun Bi^{1*}

¹North China University of Technology, School of Information, Beijing, China

²Beijing North Zhitu Information Technology Co., Ltd, Beijing, China,

³DFH Satellite Co., Ltd, Beijing, China

D216 ANALYSIS OF POLARIMETRIC DISTORTIONS OFRADAR WAVES IN MAGNETIZED PLASMA SHEATH

Yanpeng Hu^{1*}, Wei Guo¹, Fangfang Shen¹, Xiaolu Tian², Peng Xiao³

¹School of Aerospace Science and Technology, Xidian University, Xi'an, China.

²Space Star Technology Co., Ltd., Beijing, China

³College of Information Engineering, Capital Normal University, Beijing, China

D269 AN ISAR IMAGING METHOD FOR MANEUVERING TARGET BASED ON FAST ITERATIVE SHRINKAGE THRESHOLDING ALGORITHM-PARTICLE SWARM OPTIMIZATION

Fengkai Liu¹, Darong Huang^{1*}, Xinrong Guo², Cunqian Feng¹

¹Air Force Engineering University, Xi'an 710051, China

²Armed Police Engineering University, Xi'an 710051, China

D275 ANALYSIS OF TIME-VARIANT IPP AND ISAR IMAGING FOR NON-COOPERATIVETARGETS WITH HIGHLY MANEUVERING MOTION

Zhijun Yang^{1*}, Weiming Tian², Yunkai Deng^{3*}, Xin Xie⁴

¹Chongqing Innovation Center, Beijing Institute of Technology, Chongqing, China

²School of Information of Electronics, Beijing Institute of Technology, Beijing, China

³School of Information of Electronics, Beijing Institute of Technology, Beijing, China

⁴School of Information of Electronics, Beijing Institute of Technology, Beijing, China

D312 ISAR IMAGING OF IFDS ECHO BASED ON GPU PARALLEL PROCESSING

Junfeng Lei¹, Tao Liu¹, Biao Tian^{1*}

¹School of Electronics and Communication Engineering, Shenzhen Campus of Sun Yat-sen University, Shenzhen, China

D322 SPACEBORNE SAR IMAGE SIMULATION BASED ON MULTI-POLARIZED SAR AIRBORNE DATA

Xi Chen^{1*}, Renyuan Chen¹

¹Earth Observation Research and Development Center No.38 Research Institute of China Electronic Technology Group Corporation, No.199 Xiangzhang Avenue, High tech Development Zone, Hefei, Anhui, China

D348 DEEP UNFOLDING FOR SPARSE APERTURE ISAR IMAGING VIA COMPRESSED SENSING: CIST+

Hongzhi Li¹, Jialiang Xu², Haoxuan Song³, Yong Wang^{4*}

¹Harbin Institute of Technology, Harbin, China

²Harbin Institute of Technology, No.92, West Dazhi Street, Harbin, China

³Harbin Institute of Technology, No.92, West Dazhi Street, Harbin, China

⁴Harbin Institute of Technology, No.92, West Dazhi Street, Harbin, China



D378 AN IMPROVED RANGE MIGRATION ALGORITHM BASED ON AZIMUTH TIME RESAMPLING FOR AUTOMOTIVE SAR WITH CURVED TRAJECTORY

Haolan Li¹, Ping Guo^{1*}, Rongshu Wang¹, Mengqi Zhang¹, Zhe Pan¹
¹College of Communication and Information Engineering, Xi'an University of Science and Technology, Xi'anShaanxi China

D432 A SCATTERING MECHANISM ANALYSIS MODEL FOR VESSELS IN POLARIMETRIC SAR IMAGES

Yifan Chen¹, Lamei Zhang^{1*}, Bin Zou¹
¹School of Electronics and Information Engineering, Harbin Institute of Technology, Harbin, China

D434 RESEARCH ON BROADBAND UNDERSAMPLING ISAR IMAGING METHOD FOR VEHICLE TARGETS

Meng Huang^{1,2}, Shiyang Tang^{2*}, Linrang Zhang²,Rou Xin¹,Hailong Kang¹
¹Hangzhou Institute of Technology, Xidian University, Hangzhou, China
²National Key Lab of Radar Signal Processing, Xidian University, Xi'an, China

D450 SAR ABSOLUTE RADIOMETRIC CALIBRATION METHOD BASED ON OFFSHORE WIND FARM

Qian Ying, Yongsheng Zhou*, Qiang Yin, Fei Ma, Fan Zhang College of Information Science and Technology, Beijing University of Chemical Technology, Beijing, China

D468 A ROBUST METHOD FOR ESTIMATION OF VELOCITY IN CHIRP-SUBPULSE STEPPED FREQUENCY RADAR

Jinfeng Wang^{1,2}, Rengli Liu^{1,2}, Xuelian Zhong^{1,2}, Hong Hu^{1,2}
¹The 38th Research Institute of China Electronics Technology Group Corporation, Heifei, China
²Key Laboratory of Aperture Array and Space Application, Heifei, China

D474 SAR IMAGE SIMULATION METHOD FOR COMPLEX TARGETS BASED ON SHADOW GEOMETRY MODEL

Xinchang Hu¹, Gang Li², Jianghong Han^{3*}
¹qiyuanlab, Beijing, China
²Tsinghua University, Beijing, China
³qiyuanlab, Beijing, China

D517 RESEARCH ON ISAR IMAGING METHOD OF LONG-DISTANCE HIGH-SPEED SPACE TARGETS

Ruyin Xue^{1*}, Jichuan Li¹, Danru Yu¹, Chen Zhao¹
¹Bejing Institute of Remote Sensing Equipment, Bejing, China



D574 SPARSITY-BASED NONPARAMETRIC PHASE ERROR CORRECTION FOR THZ SAR IMAGING

Yi Ding¹, Junpeng Shi², Shuyun Shi^{3*}

¹College of Electronic Engineering, National University of Defense Technology, Hefei 230037,

²College of Electronic Engineering, National University of Defense Technology, Hefei 230037,

³College of Electronic Engineering, National University of Defense Technology, Hefei 230037, China

D654 DEEP UNFOLDING NETWORK FOR SPARSE SAR IMAGING BASED ON COMPOUND REGULARIZATION

Guoru Zhou^{1,2,3*}, Zhongqiu Xu¹, Yizhe Fan^{1,2,3}, Zhe Zhang^{1,3},

Bingchen Zhang^{1,2,3}, Yirong Wu^{1,3}

¹Aerospace Information Research Institute, Chinese Academy of Sciences, Beijing, China

²Key Laboratory of Technology in Geo-spatial Information Processing and Application System, Chinese Academy of Sciences, Beijing, China

⁴School of Electronic, Electrical and Communication Engineering, University of Chinese Academy of Sciences, Beijing, China

D667 MANEUVERING TARGET IMAGING AND MOTION PARAMETER ESTIMATION BASED ON IMPROVED MAXIMUM LIKELIHOOD ESTIMATION

Mengdi Zhang¹, Hongyi Lu^{1*}, Shiyin Li¹, Zhiwei Li¹

¹School of Information and Control Engineering, China University of Mining and Technology, Xuzhou, China

D699 HIGH-SUCCESS-RATE ISAR IMAGING OF MANEUVERING TARGETS WITH A ROBUST OPTIMAL IMAGING TIME INTERVAL SELECTION ALGORITHM

Jiabo Fan¹, Shuai Shao^{1*}, Hongwei Liu¹

¹National Key Laboratory of Radar Signal Processing, Xidian University, Xi'an, 710071, China

D835 AN AUTOMATIC AND ACCURATE SEARCH METHOD OF SPACEBORNE SAR IMAGES BY GROUND CONTROL POINTS

Zhang Bin*, Wang Zhirui, Kang Changhui, Wang Liuliu, Li Shuang Beijing Institute of Radio Measurement, Beijing, China

D963 AN ADAPTIVE SCHEDULING ALGORITHM FOR MULTI-TARGET ISAR IMAGING RADAR BASED ON GREEDY ALGORITHM

Huan Yao¹, Hou Lou^{1*}, Dan Wang², Yijun Chen^{1,3}

¹School of Information Engineering, Engineering University of the People's Armed Police, Xi'an, China

²Institute of Information and Navigation, Air Force Engineering University, Xi'an, China

³The National Lab of Radar Signal Processing, Xidian University, Xi'an, China



Poster Session 3: Emerging Technology

Time: 15: 30 - 16: 30, December 4, 2023 Place: Liangjiang Grand Ballroom 1+2

Chair: Dr. Han Li, Beijing Institute of Technology, China

Prof. Haihong Tao, Xidian University, China

C0008 SYSTEMATIC ERROR MEASUREMENTS IN OBJECT HEIGHT ESTIMATION FOR AUTOMOTIVE RADARS

Sergei Shishanov^{1*}, Dmitry Zakhryapin, Anna Dzvonkovskaya¹, Boya Qin¹

¹Huawei Technologies Co. Ltd., Russia

C0079 REAL-TIME RANGE AMBIGUITIY RESOLVINGMETHOD FOR HIGH PRF SAR

Shilin Niu^{1,2*}, Guodong Jin^{1,2}, Xifeng Zhang^{1,2}, Hanqing Zhang^{1,2},

Xingbo Pan^{1,2}, Yuan Cheng³, and Daiyin Zhu^{1,2}

¹Nanjing University of Aeronautics and Astronautics, Nanjing, China

²Key Laboratory of Radar Imaging and Microwave Photonics, Ministry of Education, Nanjing, China

³AVIC Leihua Electronic Technology Research Institute, Aviation Industry Corporation

of China, Wuxi, China

C0088 MGLI: AN EFFICIENT INDEX FOR RDW DATAIN CLOUD ENVIRONMENT

Zhenyu Sheng^{1*}, Yu Chen¹, Cheng Liu¹, Yao Chen², Yu Zhu¹
¹No. 724 Research Institute of CSSC, Nanjing, Jiangsu, China
²Jiangsu Open University, Nanjing, Jiangsu, China

C0095 A NOVEL UNSCENTED PARTICLE FILTER FOR JOINT TRACKING ANDCLASSIFICATION OF MANEUVERING TARGET

Xirui Xue^{1*}, Shucai Huang², Daozhi Wei²

¹Graduate College, Air Force Engineering University, Xi'an, China

²Air and Missile Defense College, Air Force Engineering University, Xi'an, China

C0200 A SPARSE-PRIOR-BASED DATASET EXPANSION METHODFOR MICROWAVE RADAR IMAGING

Kaicheng Cao¹, Yuzhou Ran¹, Zhenwei Hou¹, Bo Fan^{1*}

¹National Innovation Institute of Defense Technology, Academy of Military Science, Beijing, China

C0241 LANDSLIDE DISPLACEMENT PREDICTION BASED ONTIMESERIESAND GRU-ATTENTION NEURAL NETWORK

Chengwei Huang¹, Xin Xie², Yunkai Deng^{2,3*}, Mengrui Liu¹

¹School of Electronic and Information Engineering, Chongqing Three Gorges University, Chongqing, China

²Radar Research Lab, School of Information and Electronics, Beijing Institute of Technology, Beijing, China

³Chongqing Innovation Centre, Beijing Institute of Technology, Chongqing, China



C0278 EFFICIENT IMPLEMENTATION OF BP IMAGINGALGORITHM ON FPGA

Mengrui Liu¹, Xin Xie^{2*}, Yunkai Deng^{2,3}, Wenliang Nie¹

¹School of Electronic and Information Engineering, Chongqing Three Gorges University, Chongqing, China

²Radar Research Lab, School of Information and Electronics, Beijing Institute of Technology, Beijing, China

³Beijing Institute of Technology Chongqing Innovation Center, Chongqing, China

C0303 MULTI-SENSOR MULTI-TARGET TRACKING METHOD WITHLIMITED FIELD OF VIEW

Kuiwu Wang^{1,2*}, Qin Zhang¹ and Xiaolong Hu¹

¹School of Air Defense and Missile Defense, Air Force Engineering University, Xi'an 710051, China;

²Graduate School, Air Force Engineering University, Xi'an 710051, China

C0306 A SPATIAL REGISTRATION ALGORITHM FORNETWORKED RADAR BASED ON GRIDS MERGING

Fengdeng Gu¹, Chang Gao^{1,2*}, Qingfu Zhang², Junkun Yan¹, Tianyi Jia¹, Hongwei Liu¹National Key Laboratory of Radar Signal Processing, Xidian University, Xi'an, 710071, China

²City University of Hong Kong, Kowloon, Hong Kong

C0330 JOINT TRACKING AND SHAPE ESTIMATIONMETHOD FOR TARGETS WITH MICRO-MOTIONS

Songyao Dou¹, Ying Chen¹, Yaobing Lu¹, Dewu Wang¹ Beijing Institute of Radio Measurement, Beijing, China

C0334 AN IMPROVED MEASUREMENT PIXEL SELECTION METHODOF GB-MIMO RADAR IMAGE APPLIED FORBRIDGE VIBRATION MEASUREMENT

Jiake Gao¹, Xiaoxiao Li², Hanpu Zhou¹, Wenyu Li¹, Yunkai Deng^{1,3*}, WeimingTian^{1,4} ¹Radar Research Lab, School of Information and Electronics, Bejing Institute of Technology, Bejing, People's Republic of China

²Beijing Building Research Institute Co., Ltd. of CSCEC, Beijing China, 100076

³Chongqing Innovation Center, Beijing Institute of Technology, China

⁴Advanced Technology Research Institute, Beijing Institute of Technology, Jinan 250300, China

C0335 A FAST IMPLEMENTATION ALGORITHM OF GRFT FOR COHERENT INTEGRATION OF HIGH-SPEED MANEUVERING TARGETS

Peiyi Fan^{1*}, Yifan Guo¹, Kun Qin¹, Haojuan Yuan¹, Xinze Zhang¹
¹Shanghai Aerospace Electronic Technology Institute, Shanghai, China

116



C0358 REALIZATION OF DUAL-CHANNEL GMTI REAL-TIME PROCESSING TECHNOLOGY BASED ON FPGA

Shuai Jiang¹, Yue Cao¹, YunHua Luo¹, ShuChen Guo¹, Xuan Zhou¹, XiaoBei Wang^{*}, ShuHao Zhang^{1,2}

¹Aerospace Information Research Institute, Chinese Academy of Sciences, Beijing 100094, China

²School of Electronic, Electrical and Communication Engineering, University of Chinese Academy of Sciences, Beijing 101408, China

C0409 AIR TARGET THREAT ASSESSMENTUSINGLATENT FEATURES ENHANCEDBAYESIANNETWORKS

Yaxian Ji^{1*}, Dekui Xing¹, Jiewen Zhao¹, Hongwei Gao¹, Guangchuang Zhang¹ Beijing Institute of Radio Measurement, Beijing, China

C0439 SURFACELET-IHS TRANSFORM-BASED FUSION OFSAR AND OPTICAL VIDEO

Zekai Yun¹,Xiaokun Sun^{2*}, Wenhang Li³, Rui Feng⁴, Canbin Hu⁵, Deliang Xiang⁶ ¹²³⁴⁵⁶College of Information Science and Technology, Beijing University of Chemical Technology, Beijing, China

C0445 MULTI-SENSOR TRACK ASSOCIATION ANDINTERRUPTED TRACK ASSOCIATION BASED ONDEEP LEARNING ALGORITHMS

Songtao Hu¹, Liang Chen², Jun Yang^{3*}

¹School of Information and Electronics, Beijing Institute of Technology, Beijing, China ²School of Information and Electronics, Beijing Institute of Technology, Beijing, China ³China Academic of Electronics and Information Technology, Beijing, China

C0481 PHASE CONGRUENCY BASED COMMON FEATURESALIENCY ENHANCEMENT FOR OPTICAL ANDSAR IMAGE MATCHING

Yuting Yang¹, Lingjun Zhao^{1*}, Kefeng Ji¹

¹College of Electronic Science and Technology, National University of Defense Technology, Changsha 410073, China

C0493 DESIGN AND IMPLEMENTATION OF ACONFIGURABLE PARALLEL FFT PROCESSOR INONBOARD SAR IMAGING SYSTEM BASED ON FPGA

Ming Xu¹, Jiawei Zhang², Yongrui Li^{1*}, Yifei Yin¹, Ao Zhang¹, Heng Dong^{1,3}, Liang Chen^{1,3} and Hao Shi¹

¹Beijing Key Laboratory of Embedded Real-time Information Processing Technology, Beijing Institute of Technology, Beijing 100081, China

²Shanghai Institute of Satellite Engineering, Shanghai 201109, China

³Sichuan TianFu New Area Beijing Institute of Technology Innovation Equipment Research Institute, Chengdu 610299, China

C0514 LENGTH ESTIMATION OF SHIPS THROUGH DUAL-RADAR COLLABORATIVE OBSERVATION

Hu Yihang¹, Ai Xiaofeng^{1*}, Wang Manxi¹, Zheng Yuqing¹

¹State Key Laboratory of Complex Electromagnetic Environment Effects on Electronics and Information System, National University of Defense Technology, Changsha 410073, China



C0527 MULTI-CARRIER LFM SIGNAL FUSION FOR RADAR INTERFERENCESUPPRESSION

Jinhu Li, Jiayuan Kong, Yuewen Zhou, Fangzheng Zhang*, Shilong Pan, Yihan Wang College of Electronic and Information Engineering Nanjing University of Aeronautics and Astronautics, Nanjing, China

C0536 EXPLORING THE POTENTIAL OF ULTRA-LOW LATENCY SPIKING NEURAL NETWORK IN REMOTE SENSING IMAGE CLASSIFICATION

Jiahao Li¹, Ming Xu¹, He Chen^{1,*}, Can Li¹
¹Beijing Key Laboratory of Embedded Real-Time Information Processing Technology, Beijing Institute of Technology, Beijing, China

C0552 MINIATURIZED PHASED ARRAY SIGNAL PROCESSING HARDWARE DESIGN BASED ON ADAPTIVE BEAMFORMING TECHNOLOGY

Haoran Wu¹, Zihan Geng², Ziao Wang², Xinghua Wang^{2,4}, Xiaoran Li^{2,4}, Quanwen Qi³, Fang Han³, Zicheng Liu⁵

¹The Third Institute of China Electronic Technology Group Corporation, Beijing 100015, China.

²School of Integrated Circuits and Electronics, Beijing Institute of Technology, Beijing 100081, China.

³Yangtze Delta Region Academy of Beijing Institute of Technology, Jiaxing, Zhejiang 314000, China.

⁴Advanced Technology Research Institute, Beijing Institute of Technology, Jinan, Shandong 250101, China.

⁵BIT Chongqing Institute of Microelectronics and Microsystems, Chongqing 401332, China.

C0584 ACTIVE AND PASSIVE COOPERATIVE TRACKING METHOD BASED ON WEIGHTED LEAST SQUARES

Chen Shuailin^{1*}, Chen Jinyu¹, Miao Haochun¹, Dang yuanjie¹, Li wei¹
¹Xi'an Modern Control Technology Research Institute, Xi'an 710000, China

C0635 RESEARCH ON DOA ESTIMATION AND SIGNALSORTING ALGORITHMS FOR MULTI-BASELINEPOLARIZATION INTERFEROMETER

Mingchao Qu^{1,2*}, Letian Han^{1,2}, Weijian Si^{1,2}

¹College of Information and Communication, Harbin Engineering University, Harbin, China

²Key Laboratory of Advanced Marine Communication and Information Technology, Ministry of Industry and Information Technology, Harbin Engineering University, Harbin, China



C0695 DESIGN OF A NON-UNIFORM INTERPOLATORFOR REAL-TIME PROCESSING OF FLAT EARTHREMOVAL OF INTERFEROMETRIC IMAGINGRADAR ALTIMETER

Xiao Jin^{1,2*}, Xiaojin Shi^{1,2}, Yunhua Zhang^{1,2}

¹CAS Key Laboratory of Microwave Remote Sensing, National Space Science Center, Chinese Academy of Sciences, Beijing, China

²University of Chinese Academy of Sciences, Beijing, China

C0814 MULTI-CHANNEL HBM PARALLELSTORAGE CONTROLLER FORSPACEBORNESAR IMAGING SYSTEM

Ao Zhang^{1,2}, Jiaping Zhou³, Yongrui Li^{1,2}, Zhihan Zhang^{1,2}, Ming Xu^{1,2*}, Zhu Yang^{1,3,4}, Yizhuang Xie^{1,2}

¹Radar Research Lab, School of Information and Electronics, Beijing Institute of Technology, Beijing 100081, China

²Beijing Key Laboratory of Embedded Real-time Information Processing Technology, Beijing 100081, China

³School of Electronics and Electrical Engineering Ningxia University, Yinchuan 750021, China

⁴Beijing Racobit Electronic Information Technology Co.Ltd, Beijing 100081, China

C0826 CPU+GPU ARCHITECTURE RADARREAL-TIMESIGNAL PROCESSING METHODBASEDONSIGNALDESCRIPTION TECHNOLOGY

Min Zhao¹, Qianshun Zou¹, Bing Sun^{1*}, Youbin Song², Jing Ma²

¹Beihang University, Beijing, China

²Beijing Simulation Center, Beijing, China

C0828 RESEARCH ON A METHOD OF REALIZING HIGH PERFORMANCE ULTRA-LONG PULSE COMPRESSION PROCESSOR BASED ON FPGA

HongHao Wu^{1,2,3}, TingTing Qiao^{1,2}, He Chen^{1,2}, YiZhuang Xie^{1,2*}, YongRui Li^{1,2}

¹Radar Research Lab, School of Information and Electronics, Beijing Institute of Technology, Beijing 100081, People's Republic of China

²Beijing Key Laboratory of Embedded Real-time Information Processing Technology, Beijing Institute of Technology, Beijing 100081, People's Republic of China

³Yangtze Delta Region Academy of Beijing Institute of Technology, Jiaxing, Zhejiang 314019, China

C0853 SPACEBORNE SAR IMAGING SYSTEM WITH HIGHPERFORMANCE POLYNOMIAL ENGINES

Zhihan Zhang^{1,2}, Yinsheng Xu³, Yongrui Li^{1,2}, Ao Zhang^{1,2}, Yizhuang Xie^{1,2*}

¹Radar Research Lab, School of Information and Electronics, Beijing Institute of Technology, Beijing 100081, China

²Beijing Key Laboratory of Embedded Real-time Information Processing Technology, Beijing 100081, China

³Shanghai Institute of Satellite Engineering, Shanghai 201109, China

C0934 RESEARCH ON REMOTE SENSING SATELLITE IMAGE COMPRESSION AND EVALUATION METHODS BASED ON GAN

Kan Cheng¹, Yafang Zou^{1*}, Zheng Lu¹, Hao Jin¹, Yuting Zhao¹, Kunpeng Xing¹ ¹China Academy of Space Technology, Beijing, China



C0951 JOINT CLASSIFICATION OF HYPERSPECTRAL ANDSAR DATA USING ASYMMETRIC RESIDUAL CROSSTRANSFORMER

Yaxiu Sun¹, Minhui Wang¹, Rui Sun¹, Lihong Hao², Jianhong Xiang^{1*}

¹National Key Laboratory of Communication Anti-Jamming Technology, College of Information and Communication Engineering, Harbin Engineering University, Harbin, China

²Agile and Intelligent Computing Key Laboratory, Chengdu, China

C0991 A FUSION ALGORITHM WITH SYNCHRONOUS ANDASYNCHRONOUSMEASUREMENTS FOR ACTIVEAND PASSIVE RADAR SYSTEMS

Dewu Wang^{1,2},Songyao Dou^{2*},Zhengwei Liu²,Quanhua Liu¹

¹School of Information and Electronics, Beijing Institute of Technology, Beijing, China ²Beijing Institute of Radio Measurement, Beijing, China

F0030 A NOVEL HYBRID SPARSE SAR IMAGINGALGORITHM BASED ONL1/2-NORM

Zhiqi Gao^{1,2}, Zhuang Yang^{1,2}, Pingping Huang^{1,2*}, Wei Xu^{1,2}, Weixian Tan^{1,2}
¹College of Information Engineering, Inner Mongolia University of Technology, Hohhot 010080, China

²Inner Mongolia Key Laboratory of Radar Technology and Application, Hohhot 010051, China

F0061 A CNN-BASED TARGET COMPONENT EXTRACTIONMETHODUNDER JAMMING BACKGROUND

Yu Zhang¹, Bo Jiu^{1*}, Youai Wu¹, Wenqi Jiang¹, Youlin Fan¹, Hongwei Liu¹
¹National Key Laboratory of Radar Signal Processing, Xidian University, Xi'an, China

F0240 TASK SCHEDULING OF RADAR CONSTELLATIONFOR CONTINUOUS AREA MONITORING

Guanren Chen^{1,2,3}, Wei Liu^{1,2,3}, Feng Qiu^{1,2,3}, Weiqi Zhou^{1,2,3}, Yanjun Hao^{1,2,3}, Linghao Xia^{1,2,3}and Yuhao Yang^{1,2,3}

¹Nanjing Research Institute of Electronics Technology, Nanjing 210039, China ²Key Laboratory of IntelliSense Technology, CETC, Nanjing 210039, China ³Jiangsu Provincial Key Laboratory of Detection and Perception Technology, Nanjing 210039, China

F0299 IMPROVED ORIENTED RCNN SARTARGETDETECTIONBASED ONTHE SAR TARGETFEATURES

Wan Huiyao¹, Jie Chen^{1,2*}, Cao Yice¹, Huang Zhixiang¹, WenTian Du¹, WuBocai²
¹Key Laboratory of Intelligent Computing and Signal Processing of Ministry of Education, School of Electronics and Information Engineering of Anhui University, Hefei, China

²38th Research Institute of China Electronics Technology Group Corporation, Hefei, China



F0304 SARGAP: A FULL-LINK GENERALDECOUPLINGAUTOMATIC PRUNING ALGORITHMFORDEEPLEARNING-BASED SAR TARGETDETECTORS

Yu Jingqian¹, Chen Jie^{1,2}, Wan Huiyao¹, Zhou Zheng¹, Cao Yice¹,

Huang Zhixiang¹, LiYingsong¹, Wu Bocai², Yao Baidong²

¹Key Laboratory of Intelligent Computing and Signal Processing of Ministry of Education, School of Electronics and Information Engineering of Anhui University, Hefei, China

²38th Research Institute of China Electronics Technology Group Corporation, Hefei, China

F0359 RESPIRATION ESTIMATION FOR INDOOR HUMAN VIA COMMODITYWIFI BASED ON TIME-FREQUENCY ANALYSIS

Kun Hu, Jiawei Huo, Zhongyu Li, Yuhua Zhang

University of Electronic Science and Technology of China, Chengdu, P.R.China

F0388 DESIGN AND VERIFICATION OF RADAR SYSTEMBA SEDONMBSE

Ran Zhang¹,Xuemei Yan^{1*},Zhong Yu¹,Zhaoqiang Sun¹,Hao Wang¹ Beijing Institute of Radio Measurement, Beijing, China

F0425 A COMPUTATIONALLY EFFICIENT SPARSESARIMAGINGNETWORK BASED ONADMM

Mengyang Zhan¹, Yinwei Li^{1*}, Qibin Zheng¹

¹Terahertz Technology Innovation Research Institute, University of Shanghai for Science and Technology, Shanghai, China

F0470 EXTRACTION OF GLACIER SURFACE FLOWVELOCITY FIELD BASED ON MULTI-SOURCE SARIMAGERY IN THE IGONG TSANGPO BASIN

Lanyu LI^{1*}, Haowei Shen¹, Beile Niu¹

¹Nanjing Research Institute of Electronic Technology, Nanjing, China

F0485 AIRPLANE SYMMETRY-BASED CONVOLUTIONAL NEURAL NETWORKFORAIRPLANE DETECTION IN REMOTE SENSING IMAGE

Bei Cheng^{1*}, Bo Wang¹, Zao liu¹, Qingwang Wang¹, Tao Shen¹, Yebo Gu¹
¹Kunming University of Science and Technology, No.727, Jingming South Road, Chenggong District, KunmingCity, Yunnan, China

F0520 OPTIMIZED WAVEFORM DESIGN FOR DISTANCE SIDELODESUPPRESSION IN NFMCW INTEGRATED RADAR AND JAMMINGSYSTEMS

Zhuochen Chen^{1*}, Shengqi Zhu^{2*}, Yongjun Liu³, Ximin Li⁴

¹National Laboratory of Radar Signal Processing, Xi'an, China

²National Laboratory of Radar Signal Processing, Xi'an, China

³National Laboratory of Radar Signal Processing, Xi'an, China

⁴National Laboratory of Radar Signal Processing, Xi'an, China



F0532 RADAR JAMMING STATE PREDICTION METHODBASED ON CNN LSTM

Chen Li¹, Jiaxiang Zhang², Zhennan Liang², Xinliang Chen^{1,2,3*}

¹Yangtze Delta Region Academy of Beijing Institute of Technology, Jiaxing, China ²Radar Research Lab, School of Information and Electronics, Beijing Institute of Technology, Beijing, China

³Key Laboratory of Electronic and Information Technology in Satellite Navigation (Beijing Institute of Technology), Ministry of Education, Beijing, China

F0550 EFFECTIVE VELOCITY ESTIMATION METHOD FOR PASSIVE LOCATIONBASED ON VIRTUAL APERTURE

Tong Zhang¹, Xin Zhang¹, Xiangyuan Wang¹, Qiang Yang^{1*}

¹Harbin Institute of Technology, Harbin, China

F0557 AN ALGORITHM FOR SIDELOBE SUPPRESSION OF RADAR ANDCOMMUNICATION INTEGRATED LFM-MSK SIGNAL

Xingguo Li¹, Yingying Wu², Rui Guo^{3*}, Shiyou Xu⁴

School of Electronics and Communication Engineering, Sun Yat-sen University, Shenzhen, China

F0652 DEVELOPMENT DEMANDS FOR REMOTE SENSING INFORMATIONPROCESSING

TECHNOLOGY: INSPIRED BY THE USPWSA

Lu Zheng^{1*}, Lu Xiaotian¹, Cai Zitao¹, Zhao Huijie¹, Liu Guoqing¹, Cheng Kan¹, Liang Xiaoyang¹
¹China Academy of Space Technology, 104 Youyi Road, Beijing, China

F0653 ANALYSIS ON FUTURE DEVELOPMENT DEMANDS OF REMOTE SENSING INFORMATION PROCESSING TECHNIQUES BASED ON THE DEVELOPMENT OF US MISSILE DEFENSE SYSTEM

Lu Zheng^{1*}, Cai Zitao¹, Zhao Huijie¹, Liu Guoqing¹, Cheng Kan¹, Liang Xiaoyang¹ China Academy of Space Technology, 104 Youyi Road, Beijing,

F0684 K-MEANS CLUSTERING BASED SPARSE CROSSENTROPY MINIMIZATION ALGORITHM FOR DOAESTIMATION

Qiang Guo^{1,2}, Hanyu Jiang^{1,2}, Jianhong Xiang^{1,2*}, Yu Zhong³

¹College of Information and Communication, Harbin Engineering University, Harbin, China

²Key Laboratory of Advanced Ship Communication and Information Technology, Harbin Engineering University, Harbin, China

³Agile and Intelligent Computing Key Laboratory, Chengdu, China

F0703 DCAMM-DYNAMIC CLUSTERING AND NETWORKINGALGORITHMFOR MOBILE AGENTS IN MANUFACTURING SCENE

Jiayi Hu¹, Shibo He¹, Zhiguo Shi², Yong Wang^{2*}

¹College of Control Science and Engineering, Zhejiang University, Hangzhou, China ²College of Information Science and Electronic Engineering, Zhejiang University, Hangzhou, China



F0741 DUAL-POLARIMETRIC SENTINEL-1 SAR TIME SERIES DATADESPECKLING USING RABASAR WITH LOW-RANK IMAGE

Yalin Liang¹, Xiangli Yang¹, Zhiguo Wang², Pingping Huang²,

Guan Cai³, Youping Xie³, Jianxi Yang^{1*}

¹School of Information Science and Engineering, Chongqing Jiaotong University, Chongqing, China

²College of Information Engineering, Inner Mongolia University of Technology, Hohhot, China

³The Second Surveying and Mapping Institute of Hunan Province, Changsha, China

F0794 3D SPARSE IMAGING AND POINT CLOUD ENHANCEMENT FORLOW SAMPLING RATES

Yifei Hu¹, Mou Wang¹, Lin Nie¹, Shunjun Wei^{1*}

¹School of Information and Communication Engineering, University of Electronic Science and Technology of China, Chengdu 611731, China

F0811 A LIDAR LOCALIZATION METHOD BASED ONSPATIO TEMPORAL FUSION AND QUALITYFILTERING

Jieqiong Wu^{1,2}, Jian Li^{1,2*}, Zihuan Hao^{1,2}, Liang Chen^{1,3}, Si Sun^{1,3}

¹Radar Research Lab, School of Information and Electronic, Beijing Institute of Technology, Beijing, China

²Key Laboratory of Electronic and Information Technology in Satellite Navigation (Beijing Institute of Technology), Ministry of Education, Beijing, China

³Advanced Technology Research Institute, Beijing Institute of Technology, Jinan, China

F0830 COMPARATIVE ANALYSIS OF SAR SHIPDETECTION METHODSBASED ON DEEPLEARNING

Tong Wei¹, Taoyang Wang^{1*}, Tiancheng Dong², Maoqiang Jing²,

Shili Chen¹, ConganXu³, Yu Liu³, Junfeng Wu³, Long Gao³

¹School of Remote Sensing and Information Engineering, Wuhan University, Wuhan, China

²State Key Laboratory of Information Engineering in Surveying, Mapping and Remote Sensing, Wuhan University, Wuhan, China

³Information Fusion Institute, Naval Aviation University, Yantai, China

F0869 COMPRESSIVE SPECTRAL IMAGING AND ITS APPLICATION

Huijie Zhao¹, Hao Zhang^{2*}, Zheng Lu¹, Hongchen Tang¹, Siheng Wang¹

¹Institute of Remote Sensing Satellite, China Academy of Space Technology,10094, Beijing, China

²State Key Laboratory of Pulsed Power Laser Technology, National University of Defense Technology, 230037, Hefei, China



F0883 A MULTI-CORE IMAGE ACQUISITION AND STORAGE SYSTEM WITHLOW-LIGHT ENHANCEMENT

Shidong Lv¹,Zhixian Hou¹,Chaoyue Wang²,Fang Han²,Quanwen Qi²,

Zicheng Liu⁴, Xinghua Wang^{1,3}, Xiaoran Li^{1,3}

¹School of Integrated Circuits and Electronics, Beijing Institute of Technology, Beijing 100081, China.

²Yangtze Delta Region Academy of Beijing Institute of Technology, Jiaxing, Zhejiang 314000, China.

³Advanced Technology Research Institute, Beijing Institute of Technology, Jinan, Shandong 250101, China.

⁴BIT Chongqing Institute of Microelectronics and Microsystems, Chongqing 401332, China.

F0917 KEYFRAME-BASED GLOBAL LOCALIZATIONINLARGE-SCALE SCENES

Si Sun^{1,3}, Jian Li^{1,2*}, Jieqiong Wu^{1,2}, Zihuan Hao^{1,2}, Dongqing Yang³

¹Radar Research Lab,School of Information and Electronic, Beijing Institute of Technology, Beijing, China

²Key Laboratory of Electronic and Information Technology in Satellite Navigation (Beijing Institute of Technology), Ministry of Education, Beijing, China

³Advanced Technology Research Institute, Beijing Institute of Technology, Jinan, China

F0992 AN IMPROVED COMPRESSIVE SENSINGALGORITHM BASED ON SPARSE BAYESIANLEARNING FOR RFPA RADAR

Ju Wang¹, Yi Zhao¹, Bingqi Shan^{1*}, Yi Zhong¹

¹School of Information and Electronics Beijing Institute of Technology, Beijing, China

Poster Session 4: Target and Environment Characteristics

Time: 15: 30 - 16: 30, December 4, 2023 Place: Liangjiang Grand Ballroom 1+2

Chair: Dr. Kai Cui, Beijing Institute of Technology, China

Dr. Zengdi Bao, Beijing Institute of Technology, China

C0016 INFLUENCE OF NOISE AND BANDWIDTH ON LMS-BASEDADAPTIVE NOISE CANCELLATION IN FMCW RADAR INTERFERENCE MITIGATION

Yihan Wang¹, Jinhu Li¹, Fangzheng Zhang^{1*}, Shilong Pan¹ College of Electronic and Information Engineering,

Nanjing University of Aeronautics and Astronautics, Nanjing, China

C0024 INTERRUPTED-SAMPLING REPEATER JAMMING(ISRJ)SUPPRESSION METHOD BASED ON SEGMENTED FRESH FILTERING TARGET DETECTION

Haibo Liu1², Jiamian Li¹, Shanshan Lu³, Feng Li^{14*}, Liang Zhang¹

¹Radar Research Laboratory, School of Information and Electronics, Beijing Institute of Technology, Beijing, 100081, China

²Advanced Technology Research Institute, Beijing Institute of Technology, Jinan, Shandong, China

³Xi'an Electronic Engineering Research Institute, Xi'an, China

⁴Beijing Institute of Technology Chongqing Innovation Center



C0051 INTERFERENCE MITIGATION FOR AUTOMOTIVE RADAR IN CONTINIOUS WAVELET TRANSFORM DOMAIN

Zheng Zhang¹, Shengheng Liu^{1*}, Lian Kou², Danfeng Shan², Tai Fei³,

Yongming Huang¹

¹Southeast University School of Information Science and Engineering, Nanjing 210096, China

²HELLA Shanghai Electronics Co., Ltd., Shanghai 201201, China

³HELLA GmbH & Co. KGaA, Lippstadt 59552, North Rhine-Westphalia, Germany

C0052 WIDEBAND JAMMING MITIGATION FOR TARGET DETECTION BASED ON TIME-FREQUENCY ANALYSIS AND SPARSE RECOVERY **METHOD**

Hai Long Zhang^{1,2}, Gong Zhang^{1*}, Ning Zhang²

¹ Key Laboratory of Radar Imaging and Microwave Photonics, Ministry of Education, Nanjing University of Aeronautics and Astronautics, Nanjing, China

² Nanjing Marine Radar Institute, Nanjing, China

RFI SUPPRESSION METHOD WITH IMPROVED EIGEN C0090 SUBSPACE DECOMPOSITION FOR LOW-FREQUENCY RADAR

Lin Chen¹, Xin Xie^{2,*}, Youwang Chen², Yunkai Deng^{2,3,4}, Xingwang Du¹

¹School of Electronic and Information Engineering, Chongging Three Gorges University, Chongqing, China

²Radar Research Lab, School of Information and Electronics, Beijing Institute of Technology, Beijing, China

³Chongqing Innovation Centre, Beijing Institute of Technology, Chongqing, China

⁴Advanced Technology Research Institute, Beijing Institute of Technology, Jinan, China

POLARIZATION DOMAIN COORDINATE MAPPING CANCELLATION C0148 METHOD BASED ON LEASTNORM SOLUTION OF COMPATIBLE NONHOMOGENEOUS LINEAR EQUATIONS

Yuguan Hou^{1*}, Yuanpeng Han¹, Caokui Liao¹, Yuwei Cai¹, and Xingpeng Mao¹ ¹Harbin Institute of Technology, Harbin, China

INFLUENCE OF APERTURE FILL TIME OFWIDEBAND C0250 INTERFERENCE ON ANTI-JAMMINGMETHOD OF MULTI-CHANNEL SAR

Yuanzheng Wang^{1*}, Long Zhuang¹, Yuekun Wang¹

¹Nanjing Institute of Electronic Technology, Nanjing, China

C0267 FDA RADAR TRANSMIT POWER ALLOCATION BASED ON THEO LEARNING ALGORITHM IN SPECTRUM-DENSE SCENARIOS

Changlin Zhou¹, Chunyang Wang¹, Jian Gong^{1*}, Mingjie Liu¹, Jiahua Xu¹

¹Air Defense and AntiMissile School, Air Force Engineering University, Xi'an,, China

JOINT FREQUENCY AND PRF AGILITYWAVEFORM DESIGN AND C0351 SIGNAL COHERENT ACCUMULATION AGAINST CROSS-PULSEREPEATER DECEPTION JAMMING

Endi Zhu¹, Yachao Li^{1*}, Jiadong Wang², Jiabao Ding¹, Jingyi Wei¹, Mingyue Ding¹ ¹National Key Laboratory of Radar Signal Processing, Xi'an, China

²Academy of Advanced Interdisciplinary Research, Xi'an, China



C0436 THINNED ARRAY ANTI-JAMMING ANGLE MEASUREMENT TECHNOLOGY BASED ON OBLIQUE PROJECTION

Jiahao Tian¹, Jianxiong Zhou¹*, Kaixin Zhou¹, Yu Lan¹
¹College of Electronic Science and Technology, National University of Defense Technology, Changsha, China

C0484 INTERFERENCE MITIGATION METHOD OF AUTOMOTIVE RADAR BASED ONHF-S-LFM WAVEFORM

Zhenpeng Sun¹, Chen Miao^{1*}, Wentao Zhang¹, Yue Ma¹, Wen Wu¹

¹Key Laboratory of Near-Range RF Sensing ICs & Microsystems, Nanjing University of Science and Technology, Nanjing, China

C0501 A FREQUENCY-DOMAIN SPARSE MULTIFUNCTIONAL ANTI-JAMMING WAVEFORMDESIGN AND PROCESSING METHOD

Wenxin Guan^{1,2}, Shaoqiang Chang^{1,2,3*}, Quanhua Liu^{1,2}, Xinliang Chen^{4,1,2,3}
¹School of Information and Electronics Beijing Institute of Technology, Beijing, China
²Key Laboratory of Electronic and Information Technology in Satellite Navigation, Beijing Institute of Technology, Beijing, China
³Chongqing Innovation Center, Beijing Institute of Technology, Beijing, China
⁴Yangtze Delta Region Academy of Beijing Institute of Technology, Jiaxing, China

C0511 RESEARCH ON THE INFLUENCE OF ARRAYCONFIGURATION AND NON-IDEAL FACTORS ONTHE INTERFERENCE SUPPRESSION PERFORMANCE OF DISTRIBUTED ARRAY RADARS

Xinran Sui¹, Ziming Zheng¹, Zhennan Liang^{1*}, Quanhua Liu^{1,2}

¹Key Laboratory of Electronic and Information Technology in Satellite Navigation, Ministry of Education, Beijing Institute of Technology, 100081, Beijing, China ²Chongqing Innovation Center, Beijing Institute of Technology, 401120, Chongqing, China

C0512 PERIODIC ISRJ SUPPRESSION WITHCONVOLUTION GENERATIVE NETWORK INDELAY-DOPPLER DOMAIN

Beichen Fan^{1*}, Pengcheng Wan¹, Yuanzhe Li¹, Weidong Hu¹, Xiaoyong Du¹, Tao Xu² ¹National Key Laboratory of Automatic Target Recognition, National University of Defense Technology, Changsha, China

²State Key Laboratory of Complex Electromagnetic Environment Effects on Electronics and Information System(CEMEE), National University of Defense Technology, Changsha, China

C0533 FORWARDING FALSE TARGET JAMMINGSUPPRESSION METHOD BASED ON PEAKDISTRIBUTION CHARACTERISTICS

Weiran Wang¹, Jiaxiang Zhang², Zhennan Liang², Xinliang Chen^{1,2,3*}

¹Yangtze Delta Region Academy of Beijing Institute of Technology, Jiaxing, China

²Radar Research Lab, School of Information and Electronics, Beijing Institute of Technology, Beijing, China

³Key Laboratory of Electronic and Information Technology in Satellite Navigation (Beijing Institute of Technology), Ministry of Education, Beijing, China



C0591 FALSE TARGET JAMMING IDENTIFICATION BASED ON CFAR WITHWIDEBAND DISTRIBUTED RADAR

Man Zhang^{1*}, Shaopeng Wei², Yonghong Xue³, Lei Zhang⁴

¹School of Electronics and Communication Engineering, Guangzhou University, Guangzhou 510006, China

²the College of Oceanography and Space Informatics, China University of Petroleum (East China), Qingdao266580, China

³Beijing Institute of Tracking and Communication Technology, Beijing 100094, China ⁴School of Electronics and Communication Engineering, Sun Yat-sen University, Guangzhou 510275, China

C0596 SUPPRESSION OF MAINLOBE DECEPTIVE JAMMERSUSING MULTI-DOMAIN CODING

Xiang Zhang¹, Lan Lan^{1*}, Guisheng Liao¹, Shengqi Zhu¹, Xianxiang Yu², Guolong Cui² ¹National Key Laboratory of Radar Signal Processing Xidian University, No.2 South Taibai Road, 710071,Xi'an, China

²School of Electronic Engineering, University of Electronic Science and Technology of China, No. 2006, XiYuan Da Dao, Gao Xin Xi Qu, 611731, Chengdu, China

C0610 A NOVEL SPACE-TIME METHOD FOR MULTI-CHANNEL SARINTERFERENCE MITIGATION

Xinyu Guan¹, Jiale Chen¹, Junfeng Zhu^{2*}, Kun Deng¹, Jixin Chen¹, Yan Huang^{1*}

¹State Key Lab of Millimetre Wave, Southeast University, Nanjing 210096, China

²SiChuan Cheng-Nan-Da Railway Investment Co., LTD, Shudao Investment Group, Chengdu 610000, China

C0625 SMSP JAMMING DETECTION METHOD FORAIRBORNE RADAR IN CLUTTER ENVIRONMENT

Jiachen Li^{1,3}, Zhi Sun^{1*}, Yukai Kong¹, Xianxiang Yu¹, Jing He², Guolong Cui¹, ZhaoyinXiang³

¹School of Information and Communication Engineering, University of Electronic Science and Technology of China, Chengdu, the People's Republic of China

²Southwest China Research Institute of Electronic Equipment, Chengdu, the People's Republic of China

³School of Mathematical Sciences, University of Electronic Science and Technology of China, Chengdu, the People's Republic of China

C0629 MAINLOBE DECEPTIVE INTERFERENCE MITIGATION IN EPCMIMO RADAR BASED ON COVARIANCE MATRIXRECONSTRUCTION

Jie Gao¹, Shengqi Zhu^{1*}, Lan Lan^{1*}, Jing-Jing Li², Ximin Li¹, Zhixin Liu¹
¹National Key Laboratory of Radar Signal Processing, Xidian University, Xi'an, China
²Air and Missile Defense College of Air Force Engineering University, Xi'an, China

C0633 A NOVEL METHOD FOR SUPPRESSING DENSE REPEATEDJAMMING IN FREQUENCY AGILE RADAR BASED ONSPARSE RECOVERY

Wantian Wang¹, Xi Yu¹, Juntian Bo¹, Hongzhang Gao¹, Hao Wu¹, Wei Li¹, Jiahao Zhang^{1*}

¹National Key Laboratory of Electromagnetic Energy, Naval University of Engineering, Wuhan, China



C0645 DECEPTIVE INTERFERENCE SUPPRESSION WITH A NOVEL FDAPMIMO RADAR

Fa Wei¹, Shengqi zhu^{1*}, Lan Lan^{1*}, Jing-Jing Li²,

Ximin Li¹, Zhengxi Wang¹, GuishengLiao¹

¹The National Key Laboratory of Radar Signal Processing, Xidian University, Xi'an, China

²Air and Missile Defense College of Air Force Engineering University, Xi'an, China

C0655 AN IMPROVED FORWARD-BACKWARD SPATIAL SMOOTHINGMUSIC ALGORITHM FOR COHERENT SIGNAL DIRECTION FINDING

Yuchen Wu^{1*}, Yu Sun², Wei Ge¹, Weijun Hong^{1*}

¹Beijing Laboratory of Advanced Information Network, Beijing University of Posts and Telecommunications, Beijing, China

²The Radio Monitoring Station of Heilongjiang Province, Heilongjiang, China

C0738 ANTI-RANGE DECEPTIVE JAMMING METHOD VIAPOLARIZATION RECEPTION DESIGN

Weiji Meng¹, Bunian Pan¹, Zhi Sun¹, Xianxiang Yu¹, Guolong Cui¹, Lei Zhu^{2*}
¹School of Information and Communication Engineering, University of Electronic Science and Technology of China, Chengdu, the People's Republic of China
²Southwest China Research Institute of Electronic Equipment, Chengdu, the People's Republic of China

C0757 DECEPTIVE JAMMING SUPPRESSION BASED ON COMPRESSEDSENSING AND SLOW-TIME CODING VIA SINGLE-CHANNEL SAR

Jiale Chen¹, Xinyu Guan¹, Kun Deng¹, Yuan Mao¹, Xuezhi Chen¹, Yan Huang^{1*}
¹State Key Lab of Millimeter Waves, Southeast University, Nanjing, China

C0821 AN IDENTIFICATION ALGORITHM OF CROSS POLARIZEDJAMMINGFOR SINGLE POLARIZED RADAR

Xiaowen Zhang^{1,2,3*}, Guolong Cui¹, Dan Li²

¹University of Electronic Science and Technology of China, ChengDu, China

²AVIC Leihua Electronic Technology Research Institute, WuXi, China

³Aviation Key Laboratory of Science and Technology on AISSS, WuXi, China

C0823 SUPPRESSION OF MAINLOBE DECEPTIVE JAMMERS WITHPOLARIMETRIC FDA-MIMO

Yixuan Guo¹, Shengqi Zhu^{1*}, Lan Lan^{1*}, Jie Gao¹, Yuxiang Gao¹
¹National Key Laboratory of Radar Signal Processing, Xidian University, Xi'an, China

C0825 FEW-SHOT RADAR ACTIVE DECEPTION JAMMING RECOGNITION:SPATIAL-GRAPH AGGREGATED FEATURE FUSION BASEDON TRANSFER LEARNING

Tengxin Wang¹, Yice Cao¹, Zhenhua Wu¹, Yonghong Xue², Lei Zhang³, Lixia Yang¹ ¹Information Materials and Intelligent Sensing Laboratory of Anhui Province, Anhui University, Hefei 230601, China

²Beijing Institute of Tracking and Communication Technology, Beijing 100094, China ³School of Electronics and Communication Engineering, Sun Yet-Sen University, Guangzhou 510006, China



C0836 MAINLOBE DECEPTIVE JAMMING SUPPRESSION WITHPOLARIMETRIC CHARACTERISTIC FDA-MIMO RADAR

Tiantian Zhong¹, Haihong Tao^{1*}, Han Cao¹, Haiyun Liao¹

¹National Key Laboratory of Radar Signal Processing, Xidian University, Xi'an, China

C0839 COOPERATIVE ANTI-JAMMING ALGORITHM FORNETWORKED RADARS BASED ON STRETCHPROCESSING

Xiaoyu Cong^{1*}, Chenyu Zhu¹, Shichen Shan¹, Yubing Han¹

¹School of Electronic and Optical Engineering, Nanjing University of Science and Technology, Nanjing, China

C0846 A DENSE FALSE TARGET JAMMING SUPPRESSIONMETHOD BASED ON INTER-PULSE PHASE AGILITYWAVEFORM

Yi Liu^{1,2}, Lixiang Ren^{1,2*}, Chaoxu Wang^{1,2}, Zihao Liu^{1,2}, Yuhang Gao^{1,2}, Kang Zhang³ ¹Radar Research Lab, School of Information and Electronics, Beijing Institute of Technology, Beijing 100081, China

²Key Laboratory of Electronic and Information Technology in Satellite Navigation (Beijing Institute of Technology), Ministry of Education, Beijing, 100081, China ³Beijing Institute of Radio Measurement, Beijing, China

C0863 UNSUPERVISED ANOMALY DETECTION FORRADAR ACTIVE DECEPTION JAMMING BASED ONDENOISING DIFFUSION IMPLICIT MODEL.

Jun Qian¹, Zhenhua Wu^{1,2*}, Yice Cao^{1*}, Wenjie Guo¹,

Jinxin Cui¹, Lei Zhang³, LixiaYang¹

¹Information Materials and Intelligent Sensing Laboratory of Anhui Province, Anhui University, Hefei, 230601, China

²East China Research Institute of Electronic Engineering, Hefei, 230031, China

³School of Electronics and Communication Engineering, Sun Yet-Sen University, Guangzhou, 510006, China

C0874 REINFORCEMENT LEARNING BASED TIMEDOMAIN MUTUAL INTERFERENCE AVOIDANCEFOR AUTOMOTIVE RADAR

He Xiao¹, Jianping Wang², Runlong Li¹, Yuan He^{1*}

¹Key Laboratory of Trustworthy Distributed Computing and Service, Beijing University of Posts and Telecommunications, Beijing, China

²Faculty of EEMCS, Delft University of Technology, Delft, Netherlands

C0882 SSFEN: SELF-SUPERVISED FEATUREEXTRACTION NETWORK FOR INTERRUPTEDSAMPLING REPEATER JAMMING SUPPRESSION

Tengwei Ji¹, Zhenhua Wu^{12*}, Yice Cao^{1*}, Jiafei Xu¹,

Jinxin Cui¹, Lei Zhang³, Lixia Yang¹

¹Information Materials and Intelligent Sensing Laboratory of Anhui Province, Anhui University, Hefei 230601, China

²East China Research Institute of Electronic Engineering, Hefei 230031, China

³School of Electronics and Communication Engineering, Sun Yet-Sen University, Guangzhou 510006, China



C0885 A NOVEL UNSUPERVISED ANTI-INTERMITTENTSAMPLING JAMMING METHOD FOR INTRA-PULSEAND INTER-PULSE FREQUENCY AGILE RADAR

Chenyang Zhou¹, Zhenhua Wu^{12*}, Yice Cao¹, Jiafei Xu¹,

Lei Zhang³, Lixia Yang¹, Wenjie GUO¹

¹Information Materials and Intelligent Sensing Laboratory of Anhui Province, Anhui University, Hefei, 230601, China

²East China Research Institute of Electronic Engineering, Hefei, 230031, China

³School of Electronics and Communication Engineering, Sun Yet-Sen University, Guangzhou, 510006, China

C0955 A RAPID ASSESSMENT METHOD FOR JAMMING SITUATIONTHREAT BASED ON SIGNAL-LEVEL

Min Zhao¹, Jiaxiang Zhang², Zhennan Liang², Xinliang Chen^{1,2,3*}, Quanhua Liu^{2,4}

¹Yangtze Delta Region Academy of Beijing Institute of Technology, Jiaxing, China

²Radar Research Lab, School of Information and Electronics, Beijing Institute of Technology, Beijing, China

³Key Laboratory of Electronic and Information Technology in Satellite Navigation (Beijing Institute of Technology), Ministry of Education, Beijing, China

⁴Beijing Institute of Technology Chongqing Innovation Center, Chongqing, China

E0028 RESEARCH ON SAR IMAGING OF HILLSIDE COMPOSITEENVIRONMENT BASED ON SBR-FBSM METHOD

Zhaolong Wang^{1*}, Xiaokuan Zhang¹, Chuangming Tong¹, Binfeng Zong¹, Jiahua Xu¹, Ninghui Li¹, Fan Lv¹, Qingkuan Wang¹, Yijin Wang¹, Tong Wang¹

¹Air Defense and Antimissile School, Air Force Engineering University, Xi'an, China

E0046 A NOVEL RADAR EMITTER FINGERPRINT FOR MULTIPLE PATHPROPAGATION ENVIRONMENT

Xuefei Wang¹, Mengtao Zhu^{2,3}, Ruibin Zhang¹, Yunjie Li^{1,3*}

¹School of Information and Electronics, Beijing Institute of Technology, Beijing, China

²School of Cyberspace Science and Technology, Beijing Institute of Technology, Beijing, China

³Laboratory of Electromagnetic Space Cognition and Intelligent Control, Beijing, China

E0054 THREE-DIMENSIONAL SCATTERING CENTER RECONSTRUCTION FORSINGLE-FREQUENCY MIMO ARC ARRAY RADAR

Qiming Zhang¹, Jinping Sun^{1*}, Dandan Gu², Changshun Yuan³

¹School of Electronic Information Engineering, Beihang University, Beijing, China

²National Key Laboratory of Scattering and Radiation, Shanghai, China

³Key Laboratory of Intelligent Sensing Materials and Chip Integration Technology of Zhejiang Province, Hangzhou Innovation Institute of Beihang University, Hangzhou, China

E0059 RESEARCH ON TARGET CHARACTERISTICS AND CLASSIFICATIONTECHNOLOGY OF SMALL UAV

Ma Xiaojing¹, Wu Weilu¹

¹School of Electronic Confrontation National University of Defense Technology. hefei. 230037)



E0135 ANALYSIS OF SHIPBORNE CROSS-EYE JAMMING COMBINEDWITH RANGE-GATE PULL-OFF JAMMING

Yun Cheng¹, Tianpeng Liu^{1*}, Jiaqi Tan¹

¹College of Electronic Science and Technology, National University of Defense Technology, Changsha, China

E0149 RETRODIRECTIVE CROSS-EYE JAMMING BASED ON THE PHASECONJUGATING ARRAY

Tianpeng Liu¹, Xuxiang Fan^{1*}, Yun Cheng¹, Jiaqi Tan¹, Zhongguo Wu²
¹College of Electronic Science and Technology, National University of Defense Technology, Changsha, China
²63892 Troop, The Chinese People's Liberation Army, Luoyang, China

E0155 TYPICAL ACTIVE JAMMING PERFORMANCEANALYSIS OF TRIANGULAR FMCW

Weiwu Lin¹, Xizhang Wei^{1*}, Jie Xiao¹, Jia Sun¹
¹School of Electronics and Communication Engineering, Sun Yat-sen University, Shenzhen, China

E0157 CLOSE-LOOP EMS EMULATOR WITH 3-D RCS MAP ANDGEOGRAPHICAL INFORMATION BASED PROPAGATION MODELLING

Jian Fang^{1*}, Qiqin Li¹, Jiehao Zhu¹, Jiang Liu¹
¹National Key Laboratory of Electromagnetic Space Security, Chengdu, P.R.China

E0162 STATISTICAL ANALYSIS OF SWARM TARGETS RADAR ECHO

¹Department of Electronics and Internet of things, Chongqing College of Electronic Engineering, Chongqing, China

E0273 WIDEBAND RADAR ECHO CANCELLATION BASEDON JOINT AZIMUTH INTERRUPTED-SAMPLINGAND FREQUENCY MODULATION

Qihua Wu¹, Lingyu Peng^{1*}, Xiaobin Liu¹, Feng Zhao¹, Xiaofeng Ai¹, Xiaoyi Pan¹ ¹College of Electronic Science and Technology, National University of Defense Technology, Changsha, China

E0415 TIME-VARYING ELECTROMAGNETICS CATTERING FEATURE EXTRACTION AND ANALYSIS FOR ROTOR TARGETS

Ji'er Wang^{1*}, Hongmei Ren¹, Chunzhu Dong¹, Zhihe Xiao¹, Ling Guan¹ National Key Laboratory of Scattering and Radiation, Beijing, China

E0422 DESIGN OF POLARIZATION-INSENSITIVEMULTILAYER ABSORBER FOR ULTRA-WIDEBANDRCS REDUCTION

Jian Yang¹, Jiadong Shang¹, Wenjing Zhang^{1*}
¹Beijing Institute of Remote Sensing Equipment, Beijing, China



E0438 AN INTERPULSE SHIP DISCRIMINATION METHODIN BISTATIC RADAR SYSTEM

Ye Yang¹, Kai Da², Yongfeng Zhu^{2*}, Qijun Lian¹, Qiang Fu¹

¹National Key Laboratory of Science and Technology on ATR, National University of Defence Technology, Changsha, China

²College of Electronic Science and Technology, National University of Defence Technology, Changsha, China

SEA CLUTTER PARAMETRIC MODEL MODIFICATION BASED E0547 ONMEASURED DATA

LiQiang^{1,2}, Chen Yong², DangXun Wang^{2*}, YinHong Cheng^{1,2}, XuShu Wen³, ZhouHao³ ¹College of Information and Communication Engineering, Communication University of China, Beijing, China

²National Key Laboratory Scattering and Radiation, 100854, Beijing, China ³Xidian University, 710126, Xi'an, China

E0573 DIFFUSION MODEL IN SEA CLUTTER SIMULATION

Haocheng Yang^{1*}, Yue Lin¹, Jianrong Zhang¹, Yulei Qian¹,

Yuanpeng Liu¹, Huaxing Kuang^{1,2}

¹Nanjing Marine Radar Institute, Nanjing, China

²Southeast University, Naniing, China

E0592 THE PRINCIPLE ANALYSIS OF TWO-ELEMENT CROSS-EYEJAMMING **BASED ON PHASED ARRAY**

Haonan Yang¹, Liang Zhou^{1*}, Yongcai Liu¹, Binbin Su¹, Jin Meng¹

¹National Key Laboratory of Science and Technology on Vessel Integrated Power System, Naval University of Engineering, Wuhan, China

CHAFF JAMMING RECOGNITION BASED ONPULSE DOPPLER RADAR E0606

Tianjun Zhang¹, Jiaxiang Zhang², Zhennan Liang², Xinliang Chen^{1,2}, Yuanyuan Song^{2,3*}

¹Yangtze Delta Region Academy of Beijing Institute of Technology, Jiaxing, China

²Radar Research Lab, School of Information and Electronics, Beijing Institute of Technology, Beijing, China

³Key Laboratory of Electronic and Information Technology in Satellite Navigation (Beijing Institute of Technology), Ministry of Education, Beijing, China

CORRECTION OF IONOSPHERICDISPERSIONFORSPACEBORNE SAR E0679 BASED ONDUAL-ANTENNASCHEME

Xincheng Gao¹, Wei Guo^{1,2}, Xiaoping Li^{1,2}, Bowen Bai¹, Haifeng Sun^{1,2}

¹School of Aerospace Science and Technology, Xidian University, Xi'an, 710071, China

²CountryPeng Cheng Laboratory, Shenzhen, 51800, China



E0705 HIGH-RESOLUTION RADAR GROUND CLUTTERGENERATION BY DENOISING DIFFUSIONPROBABILITY MODEL

Bingqian Yu^{1,4}, Qiang Zhou¹, Yanhua Wang^{1,2,3,4,5}, Liang Zhang^{1,2,3*}

¹School of Information and Electronics, Beijing Institute of Technology, Beijing 100081, China

²The Electromagnetic Sensing Research Center of CEMEE State Key Lab, Beijing Institute of Technology, Beijing 100081, China

³Beijing Key Laboratory of Embedded Real-time Information Processing Technology, Beijing 100081, China

⁴Beijing Institute of Technology Chongqing Innovation Center, Chongqing 401120, China

⁵Advanced Technology Research Institute, Beijing Institute of Technology, Shandong 250300, China

E0768 POLARIZATION PARAMETERS ESTIMATION OFRADAR JAMMING VIA FOUR-PROBE TWODIMENSIONAL GOLDEN SECTION

Ziyu Zhao¹, Ping Lang², Xiongjun Fu^{1,3,*}Jian Dong^{1,3,**}, Yang Liu⁴

¹School of Integrated Circuits and Electronics, Beijing Institute of Technology, 100081, Beijing, China

²Department of Electronic Engineering, Tsinghua University, 100084, Beijing, China

³Tangshan Research Institute of BIT, 063015, Tangshan, China

⁴Beijing Institute of Remote Sensing, 100854, Beijing, China

E0854 OPEN SET RECOGNITION OF RADAR ACTIVE JAMMING SIGNALSBASED ON RELATIVE ENTROPY

Zhongyi Guan¹, Shengqi Zhu¹, Lan Lan^{1*}, Ximin Li¹,

Yuxiang Gao¹, Xiang Zhang¹, Yanxing Wang¹

¹National Key Lab of Radar Signal Processing, Xidian University, No.2 South Taibai Road, 710071, Xi'an, China

E0907 INTRA-PULSE MODULATION FEATURE ANALYSISAND PARAMETER ESTIMATION OF PHASE ANDFREQUENCY MULTI-MODULATION SIGNAL

Chenle Xue^{1,2}, Zhiye Jiang³, Lixiang Ren^{1,2*}, Huayu Fan^{1,4}, Quanhua Liu^{1,5}

¹Radar Research Lab, School of Information and Electronics, Beijing Institute of Technology, Beijing 100081, China

²Key Laboratory of Electronic and Information Technology in Satellite Navigation (Beijing Institute of Technology), Ministry of Education, Beijing 100081, China

³National Key Laboratory of Science and Technology on Test Physics and Numerical Mathematics, Beijing Institute of Space Long March Vehicle, Beijing 100076, China

⁴Yangtze Delta Region Academy of Beijing Institute of Technology, Jiaxing 314019, China

⁵Chongqing Innovation Center, Beijing Institute of Technology, Chongqing 401120, China

E0932 PRECISE SIMULATION OF GROUND PENETRATIONRADAR DATA ON INHOMOGENEOUS MEDIA

Dingwu Dai¹, Lilong Zou², Yao Wang¹, Hai Liu^{1*}

¹Guangzhou University, Guangzhou, China

²University of West London, London, United Kingdom



E0979 SIMULATION METHODS AND DEVELOPMENT TRENDS OF RADAR TARGETMOTION FEATURES

GUO JIE¹, Li Xin², SI BIAO^{3*}

¹National Key Laboratory of Scattering and Radiatong, Beijing, China

E0997 PASSIVE ANTI-JAMMING DECISION-MAKING BASED ON DEEPREINFORCEMENT LEARNING

Jiaxiang Zhang¹, Weiran Wang^{1,2}, Zhennan Liang^{1*}, Xinliang Chen^{1,2}, Quanhua Liu^{1,3,4}
¹Radar Research Lab, School of Information and Electronics, Beijing Institute of Technology, Beijing, China

²Yangtze Delta Region Academy of Beijing Institute of Technology, Jiaxing, China ³Key Laboratory of Electronic and Information Technology in Satellite Navigation (Beijing Institute of Technology), Ministry of Education, Beijing, China

⁴Beijing Institute of Technology Chongqing Innovation Center, Chongqing, China

Poster Session 5: Radar Systems

Time: 15: 00 - 16: 00, December 5, 2023

Place: Gaoke Junior Ballroon 2

Chair: Dr. Zhennan Liang, Beijing Institute of Technology, China

Prof. Yong Chen, The 38Th Research Institute Of China Electronics Technology

Group Corporation, China

A0039 RESEARCH ON KEY TECHNOLOGIES OF PORTABLE

MULTIFUNCTION BATTLEFIELD RECONNAISSANCE RADAR

Jinliang DONG, Qingfeng SUN, Gan WANG, Yumeng ZHANG Nanjing Glarun Defense System Co.,Ltd, Nanjing, China

A0067 A METHOD FOR ANTI INTERRUPTED SAMPLING AND REPEATED JAMMING WITHIN MAIN LOBE BASED ON FIXED REFLECTION ARRAY

Lu Zeyuan^{1*}, Zhang Xuesen¹, Yang Xueya¹, Liu Shuai¹, Zhou Xingang²
¹China Electronics Technology Corporation 38th Research Institute, Hefei, China
²PLA national defense university military management college, Beijing, China

A0101 TARGET LOCALIZATION FOR SIMO RADAR USING TENSOR DECOMPOSITION

Yuanbing Cheng*, Shijian Shen

Nanjing Research Institute of Electronics Technology, Nanjing, China

A0102 RANGE-DOPPLER CHARACTERISTICS OF MULTIROTOR UNMANNED AERIAL VEHICLE IN LOW-FREQUENCY PASSIVE RADAR

Zhang Wenming, Fu Wenhui*, Xie Xiaoxia, Ai Xiaofeng

State Key Laboratory of Complex Electromagnetic Environment Effects on Electronics and Information System, National University of Defense Technology, Changsha 410073, China



A0121 AN ANGLE MEASUREMENT METHOD OF SUM-DIFFERENCE BEAMS FOR MACHINE-SCANNING VHF RADAR

TAO Yu, LE Yi, QIN Zhile, YING Yu

Nanjing Glarun Defense System Company, Nanjing, China

A0124 SAR TWO-DIMENSIONAL BEAM SCHEDULING METHOD FOR AZIMUTH LARGE ANGLE SCANNING

Jin Han

East China Research Institute of Electronic Engineering, Hefei 230088, China

A0192 A DUAL-BAND MICRO-DOPPLER FEATURE FUSION RECOGNITION METHOD BASED ON SELF-ATTENTION MECHANISM IN CHANNEL DOMAIN

Qingyuan Zhao, Chunmao Ye, Yaobing Lu

Beijing Institute of Radio Measurement, Beijing 100854, China

A0198 A 2-D SPECTRUM RECONSTRUCTION METHOD FOR SPACEBORNE SLIDING-SPOTLIGHT SAR WITH BV-PRI

Hui Kuang, Xianghao Kong, Yi Li, Wen Jiang*, Yu Wang, Heli Gao, Yashi Zhou Institute of Remote Sensing Satellite, China Academy of Space Technology, Beijing, China

A0205 A MIMO MILLIMETER-WAVE RADAR FOR HIGH-RESOLUTION IMAGING

Jixing Guan^{1*}, Wei Yin², Yewei Xia²

¹Artificial Intelligence Institute of China Electronics Technology Group Corporation, Beijing, China

²The 54th Research Institute of China Electronics Technology Group Corporation, Shijiazhuang, China

A0223 JOINT OPTIMIZATION OF TRANSMIT WAVEFORM AND MISMATCHED FILTER FOR JAMMING SUPPRESSION IN DISTRIBUTED RADAR

Mengmeng He^{1*}, Yizhen Jia¹, Wen-Qin Wang¹, Shunsheng Zhang²

¹School of Information and Communication Engineering, University of Electronic Science and Technology of China, Chengdu, Sichuan, P. R. China, 611731

²Research Institute of Electronic Science and Technology, University of Electronic Science and Technology of China, Chengdu, Sichuan, P. R. China, 611731

A0231 GROUND PENETRATING RADAR TARGET DETECTION METHOD BASED ON OPTIMIZED FASTER RCNN AND K-MEANS CLUSTERING

Changle Xin¹, Wentai Lei^{2*}, Chaopeng Luo^{3*}, Wei Xue³

¹School of Computer Science and Engineering, Central South University, Changsha, China

²School of Electronic Information, Central South University, Changsha, China

³Science and Technology on Near-Surface Detection Laboratory, Wuxi, China



A0253 MOTION MODELING AND ECHO DOPPLER FREQUENCY ANALYSIS OF MILLIMETER WAVEFUZE

Yingzhen Wei¹, Qi Li¹, Zhuangzhi Han², Guangxia Liu¹

¹School of Electronic and Information Engineering, Hebei University of Technology, Tianjin 300401, China

²Department of Electronic and Optical Engineering, Army Engineering University, Shijiazhuang 050003, China

A0259 RESEARCH ON SATELLITE-GROUND COLLABORATIVE LOCATION OF SPREAD SPECTRUM SIGNAL

Chang Xiong Xia, Qun Wan, Feng Gao

School of Information and Communication Engineering, University of Electronics Science and Technology of China, Chengdu, China

A0285 EXPLOITING THE DETECTION PERFORMANCE POTENTIAL OF HYBRIDPA-MIMO RADAR

Cheng Qi, Junwei Xie, Haowei Zhang, Zhengjie Li, Gangsheng Zhang, Zihang Ding Air Force Engineering University, Xi'an, China

A0333 LOW SIDELOBE PATTERN SYNTHESIS FOR AIRBORNE DISTRIBUTED COHERENT ACTIVE PHASED ARRAY RADAR

Xiuci Mo^{1,2}, Zihao Chen¹, Fengfeng Chen¹, Weidong Hu^{2*}

¹AVIC Leihua Electronic Technology Research Institute, Wuxi, China

²National Key Laboratory of Automatic Target Recognition, National University of Defense Technology, Changsha, China

A0363 SPACE-TIME ADAPTIVE PROCESSING ALGORITHM VIA RECIPROCAL-FILTER FOR AIRBORNE PASSIVE RADAR

Jinxin Sui*, Jun Wang*, Ziqian Huang, Aopeng Qu

National Key Laboratory of Radar Signal Processing, Xidian University, Xi'an 710071, China

A0364 A NOVEL DIRECTION FINDING METHOD WITH Y-TYPE BASELINE INTERFEROMETER

Jian Yang*, Huoming Li, Mengchen Dong

School of Engineering, Rocket Force University of Engineering, Xi'an 710025, China;

A0365 NODES SELECTION FOR AREA SURVEILLANCE IN NONCOHERENT RADAR NETWORK BASED ON NUMERICAL OPTIMIZATION

Rentuo Tao^{1,2}, Xianzhe Xu^{1,2}, Shikang Li^{1,2}, Meng Zhang^{1,2},

Yawei Chen^{1,2},Linghao Xia^{1,2}

¹Key Laboratory of Intelligent Sensing Technology of CETC

²Nanjing Research Institute of Electronics Technology, Nanjing, China

A0373 A VIRTUAL REFERENCE STATION CONSTRUCTION METHOD BASED ON TDOA PREDICTION FOR IGSO TRI-SATELLITE TDOA GEOLOCATION SYSTEM

Yihao Song^{1,2}, Puming Huang¹, Bo Liu¹, Xiaoyang Chen^{1,2*}, Shuai Li^{1,2}

¹Institute of Telecommunication and Navigation Satellites, China Academy of Space Technology, Beijing 100094, China

²Innovation Centre of Satellite Communication System, CNSA, Beijing 100094, China



A0377 A SPECIAL TYPE OF THE PASSIVERADAR IMAGING USING THE SELF-MULTIPATH SIGNALS ON SATELLITES

Yi Zhou¹, Ying Zhou², Hui Ma^{1*}, Shenghua Zhou¹, Yujie Zhang¹,

Haoran Sun¹, XueWang³, Lin Liu², Hongwei Liu¹

¹National Laboratory of Radar Signal Processing, Xidian University, Xi'an, China

²Beijing Institute of Remote-sensing Equipment Science and Technology on

Millimeter-wave Laboratory, Beijing, China

³Institude of Information Sensing, Xidian University, Xi'an, China

ANALYSIS OF THE EFFECT OF VIBRATION ERRORS IN ARC ARRAY A0408 SYNTHETIC APERTURE RADAR

Mengxue Xiao^{1,2}, Pingping Huang^{1,2}, Wei Xu^{1,2*}, Weixian Tan^{1,2}, Zhiqi Gao^{1,2}

¹College of Information Engineering, Inner Mongolia University of Technology,

Hohhot 010080, China

²Inner Mongolia Key Laboratory of Radar Technology and Application, Hohhot 010051, China

A0412 CLUTTER SUPPRESSION METHOD OF WIND FARM FOR AIRBORNE ARRAY RADAR BASED ON MULTI-CHANNEL DATA JOINT **PROCESSING**

He Weikun*, Li Shuang

Tianjin Key Laboratory for Advanced Signal Processing, Tianjin, China

KA-BAND SPACEBORNE VIDEO SAR IMAGING WITH LUOJIA-2 A0437

Maoqiang Jing¹, Jialei Wang¹, Feng Xiao^{2*}, Dehua He³, Guo Zhang¹,

Yanjun Zhang⁴, Jiaguo Zu³, Songbai Yu³, Hanwei Sun², Hongzhan Li¹, Heli Gao³

¹State Key Laboratory of information Engineering in Surveying, Mapping and Remote Sensing of Wuhan University, Wuhan, China

²Beijing Institute of Radio Measurement, Beijing, China

³Institute of Remote Sensing Satellites (IRSS) of the China Academy of Space Technology (CAST), Beijing, China

⁴State Key Laboratory of Water Resources Engineering and Management of Wuhan University, Wuhan, China

JOINT POWER AND BEAM ALLOCATION STRATEGY BASED ON CI A0443 FUSION IN NETWORKED COLLOCATED MIMO RADAR SYSTEM

Huang Jieyu¹, Xie Junwei¹, Zhang Haowei^{1*}, Li Zhengjie¹, Meng Xianliang¹, Wang Xi² ¹Air and Missile Defense College, Air Force Engineering University, Xi'an, China ²Xi'an Satellite Control Center, Xi'an, China

COMMON TARGETS POLARIMETRIC CALIBRATION TECHNIQUE A0478 FOR LONG BLIND RANGE RADAR

Lijia Tan^{1,3}, Weidong Li^{1,2,3*}, Rui Wang^{1,2,3}, Jiangtao Wang^{1,3},

Muyang Li^{1,3}, Cheng Hu^{1,2,3}

¹The Radar Research Lab, School of Information and Electronics, Beijing Institute of Technology, Beijing100081, China

²The Advanced Technology Research Institute, Beijing Institute of Technology, Jinan 250300, China

³Beijing Key Laboratory of Embedded Real-time Information Processing Technology, Beijing 100081, China;



A0505 RESEARCH ON DECORRELATION ANALYSIS AND IMAGE REGISTRATION METHOD FOR UAV INSAR

Zhiqiang Zhang¹, Xiangfei Nie¹, Zhijun Yang^{2*}, Xin Xie³,

WenliangNie¹, HaoxuanTeng¹

¹School of Electronic and Information Engineer, Chongging Three Gorges University, Chongging, China

²Chongging Innovation Center, Beijing Institute of Technology, Chongging, China

³School of Information of Electronics, Beijing Institute of Technology, Beijing, China

A0515 DISTRIBUTED ARRAY RADAR SYSTEM HIGH PRECISION JAMMING CANCELLATION METHOD BASED ON SUB-SAMPLING INTERVAL TIME DELAY COMPENSATION

Ziming Zheng¹, Weiming Pu¹, Xinran Sui¹, Dezhi Tian¹,

Zhennan Liang^{1*}, Quanhua Liu^{1,2}

¹Key Laboratory of Electronic and Information Technology in Satellite Navigation, Beijing Institute of Technology, Beijing, China

²Chongging Innovation Center, Beijing Institute of Technology, Chongging, China

A0518 AUTO-FOCUSED LEARNING IMAGING NETWORKFOR MIMO RADAR IN THE CASE OF MODEL MISMATCH

Tao Pu¹, Weike Feng^{1*}, Ning Wang², Xiaowei Hu¹, Qun Zhang³

¹Early Warning and Detection Department, Air Force Engineering University, Xi'an, China

²AVIC ShaanXi Huayan Aero-Instrument Co.Ltd, Xi'an, China

³Information and Navigation College, Air Force Engineering University, Xi'an, China

DIRECTION FINDING IN PARTLY CALIBRATED ARRAYS A0519 CONSIDERING INTER-SUBARRAY DISPLACEMENT AND SUBARRAY **INCLINATION**

Yihan Su, Lei Wang*, Yimin Liu, Xiqin Wang

Department of Electronic Engineering, Tsinghua University, Beijing, China

SPACEBORNE ACTIVE POSITIONING AND ACCURACY ANALYSIS A0543 USING TDOA

Oing Dong, Jie Liu*, Yongfei Mao

Institute of Remote Sensing Satellite of CAST, Beijing, China

A METHOD FOR IDENTIFYING SMALL FLOATING TARGET USING A0607 SEOUENTIAL INFORMATION

Hengli Yu, Guoqing Wang*, Zheng Cao, Hao Ding

Naval Aviation University, Yantai, China,

ROCK GLACIER KINEMATIC MONITORING USING THE MT-INSAR A0663 METHOD WITH HIGH-RESOLUTION RADARSAT-2 IMAGES

Xuefei Zhang¹, Min Feng^{2,3*}, Tao Li¹, Xiang Zhang¹, Xiaoqing Zhou¹, Xueguang Zhang⁴ Jing Lu¹

¹Land Satellite Remote Sensing Application Center, Ministry of Natural Resources, Beijing, China.

²National Tibetan Plateau Data Center, State Key Laboratory of Tibetan Plateau Earth System, Environment and Resources (TPESER), Institute of Tibetan Plateau Research, Chinese Academy of Sciences, Beijing, China.

³University of Chinese Academy of Sciences, Beijing, China.

⁴Yunnan Construction Investment First Survey Design Co. Ltd., Kunming, China



A0678 INVERSE SYNTHETIC APERTURE RADAR IMAGING OF SPACE TARGET BY USING ALTERNATING DIRECTION METHOD OF MULTIPLIERS

Tianshun Xiang^{1*}, Hongxing Dang¹, Mingdong Yang², Yang Gao¹, Juanjuan Yang¹ China Academy of Space Technology, Xi'an, China ²Nanjing Marine Radar Institute, Nanjing, China

A069 EFFICIENT MULTI-PARAMETER ESTIMATION BASED ON THE REDUCED-DIMENSION BEAM OFVEHICLE RADAR

Runhu Liu¹, Bingxia Cao^{2*}, Qi Song², Fenggang Yan², Ming Jin², Wei Yinsheng¹ School of Electronics and Information Engineering, Harbin Institute of Technology, Harbin 150000, China

²Institute of Information Engineering, Harbin Institute of Technology at Weihai, Weihai 264209, China

A0715 RESEARCH ON NON-CONTACT ELECTROCARDIOGRAM MONITORING BASED ON MILLIMETER-WAVE RADAR AND RESIDUAL UNET

Binyue Cao, Meiyun zhao, Bingwen Liu, Qinwen Ping, Mi He* School of Biomedical Engineering and Imaging Medicine, Army Medical University, Chongqing, China

A0746 TDM RADAR TARGET ANGLE AND VELOCITY ESTIMATION WITH FORWARD AND REVERSE TRANSMISSION PATTERNS

Chi Zhang¹, Ge Dong^{1*}, Bin Yang², Mingming Jin², Jiangyou Zhu²
¹School of Aerospace Engineering, Tsinghua University, Beijing, China
²School of Electronic Information Engineering, Beihang University, Beijing, China

A0751 OPTIMIZATION STUDY ON THE SITING OF MAINTENANCE STATIONS FOR DISTRIBUTED RADARS BASED ON AN IMPROVED K-MEANS ALGORITHM

Dingding Qi, Yingjun Zhao, Longyue Li*, Wei Wang*, Zhonghui Jia Air and Missile Defense College, Air Force Engineering University, Xi'an, China

A0783 LOW ANGLE ESTIMATION IN SYNTHETIC IMPULSE AND APERTURE RADAR

Mohsen Pourjoula*, Mohammad Karbasi, Mohammad Mahdi Nayebi Department Of Electrical Engineering, Sharif University Of Technology, Tehran, Iran

A0792 FREQUENCY CODING WAVEFORM WITH NON-UNIFORM SEGMENTED LFM FOR MIMO RADARS

Zhanju Huang, Xingguo Li, Rui Guo*

College of Electronics and Communication Engineering, Shenzhen Campus of Sun Yat-sen University Shenzhen, China

A0815 WAVEFORM DESIGN FOR NETTED COLOCATED-MIMO RADAR SYSTEM

Xiang Zhang, Cai Wen*, Shu Wen

School of Information Science and Technology, Northwest University, Xi'an, China



A0842 GROUND-BASED DISTRIBUTED RADAR SYNCHRONIZATION WITH LONG COHERENCE TIME

Junjie Yan¹, Linghao Li^{1*}, Zegang Ding^{1,2}, Xinnong Ma¹, Yangkai Wei¹, Yibo Gao¹
¹School of Information and Electronics, Beijing Institute of Technology, Beijing 100081, China:

²Beijing Key Laboratory of Embedded Real-time Information Processing Technology, Beijing 100081, China;

A0881 ROBUST BEAMFORMING METHOD BASED ON FDA-MIMO RADAR

Zhixia Wu*, Shengqi Zhu, Jingwei Xu, Lan Lan, Ximin Li, Feilong Liu, Yike Wang, Qingyun Kan

National Key Lab. of Radar Signal Processing, Xidian University, Xi'an 710071, China

A0886 A SEPARABLE WISHART DISSIMILARITY IN MULTITEMPORAL POLSAR IMAGERY

Jiahui Peng¹, Carlos L opez-Mart 1nez², Dapeng Tao³, Jun Ni^{4*}

¹Yunnan University School of Information Science & Engineering, Kunming, China ²Universitat Polit'ecnica de Catalunya Signal Theory & Communication Dept., Barcelona, Spain

A0888 CLUTTER AND INTERFERENCE COGNITIVE SUPPRESSION BASED ON TRANSMITTER OPTIMIZATION

Cong Liu¹, Yifeng Wu^{1*}, Member, IEEE, Xiaobo Deng², Lei Zhang¹,

Member, IEEE, Yulai Cong¹, Yue Zhang¹

¹School of Electronics and Communication Engineering, Sun Yat-sen University, Shenzhen 518107, China

²AVIC Leihua Electronic Technology Research Institute, Wuxi 214063, China

A0889 MAINLOBE DECEPTIVE JAMMER SUPPRESSION BASED ON QUADRATIC PULSE CODING IN FDA-MIMO RADAR

Yiqun Zhang¹, Guisheng Liao¹, Jingwei Xu^{1*}, Lan Lan¹, Zhixia Wu¹, Siwei Bi²
¹National Key Laboratory of Radar Signal Processing, Xidian University, China
²Beijing Electro-Mechanical Engineering Institute, Beijing, China

A0933 REMOTE SENSING INVERSION OF GRASS MOWING BASED ON TIME SERIES SAR SATELLITE IMAGES

Bo Zhang^{1,2}, Xiaolong Liu^{1,2*}, Yuejuan Chen^{1,2}, Pingping Huang^{1,2}

¹College of Information Engineering, Inner Mongolia University of Technology, Hohhot 010080, China

²Inner Mongolia Key Laboratory of Radar Technology and Application, Hohhot 010051, China

A0950 A PHASE SYNCHRONIZATION DEVICE AND METHOD FOR DISTRIBUTED RECEIVING RADAR BASED ON ORTHOGONAL SIGNALS

Weiping Li¹, Weichao Chen^{2*}

¹Xi'an Institute of Space Radio Technology, Xi'an, China

²Xi'an University of Posts & Telecommunications, Xi'an, China



A0956 A PHASE FILTERING METHOD FOR AIRBORNE STRIPMAP SAR BASED ON PIECEWISE POLYNOMIALS AND AKAIKE INFORMATION CRITERION

Xing Chen, Chengyi Tu, Zehua Zhang, Zhen Dong*, Zhihua He College of Electronic Science and Engineering, National University of Defense Technology (NUDT), Changsha,410073, China

A0964 DEVELOPMENT OF A DRONE-BORNE GPR SYSTEM FOR ICE THICKNESS DETECTION

Hai Liu*, YunLong Lian, Xu Meng Guangzhou University, Guangzhou, China

A0969 DEFORMATION MONITORING OF DATONG COALFIELD BASED ON LUTAN-1

Yanan Ji^{1,2*}, Xiang Zhang¹, Tao Li²

¹Jiangsu Key Laboratory of Resources and Environmental Information Engineering, China University of Mining and Technology, Xuzhou 221116, China;

²Land Satellite Remote Sensing Application Center, Ministry of Natural Resources, Beijing 100048, China;

A0973 ORBIT DETERMINATION ERROR ANALYSIS AND COMPENSATION FOR MULTI-STATIC GEO SAR IMAGING

Yan Liu¹, Wentao Zhang², Zhiyang Chen^{1,2*}, Xicho Dong^{1,3}

¹School of Information and Electronics, Beijing Institute of Technology, Beijing, China ²Advanced Technology Research Institute, Beijing Institute of Technology, Jinan 250300, China

³Beijing Institute of Technology Chongqing Innovation Center, Chongqing 401120, China

A0975 JOINT TRANSMITTER/RECEIVER PAIR SELECTION AND POWER ALLOCATION STRATEGY FOR MULTI-TARGET TRACKING IN NETTED RADAR SYSTEM

Jingjing Guo¹, Haihong Tao^{2*}

¹National Key Laboratory of Radar Signal Processing, Xidian University, Xi'an, China ²National Key Laboratory of Radar Signal Processing, Xidian University, Xi'an, China

A0986 VELOCITY ESTIMATION OF DRFM JAMMING SOURCE BASED ON DOPPLER DIFFERENCES IN DISTRIBUTED ARRAY RADAR

Weiming Pu¹, Ziming Zheng¹, Dezhi Tian¹, Zhennan Liang^{1*}, Quanhua Liu^{1,2}
¹Key Laboratory of Electronic and Information Technology in Satellite Navigation, Beijing Institute of Technology, Beijing, China

²Chongging Innovation Center, Beijing Institute of Technology, Chongqing, China

A0995 A RECEIVING COHERENCE METHOD OF AIRBORNE DISTRIBUTED RADAR BASED ON JOINT SEARCH OF STRONG SCATTERING POINTS

Kaixiang Zhang¹, Pufeng He¹, Zhennan Liang^{1*}, Quanhua Liu^{1,2}

¹Key Laboratory of Electronic and Information Technology in Satellite Navigation, Ministry of Education, Beijing Institute of Technology, Beijing 100081, China ²Chongqing Innovation Center, Beijing Institute of Technology, Chongqing, China



A206 MULTI-MODEL KALMANNET FOR MANEUVERING TARGET TRACKING

Xuehan Han, Ling Ding, Cheng Peng, WenWen Zeng,

Xin Zhang, Zheng Wen, LeZheng*

School of Information and Electronics, Beijing Institute of Technology, Beijing, China

A893 FLEXIBLE MULTI-GENERATOR MODEL WITH FUSED SPATIOTEMPORAL GRAPH FOR TRAJECTORY PREDICTION

Peiyuan Zhu¹, Fengxia Han², Hao Deng^{2*}

¹School of Electronic and Information Engineering, Tongji University, Shanghai, China

²School of Software Engineering, Tongji University, Shanghai, China

A959 A STUDY OF GHOSTS GENERATED BY TANGENTIAL REFLECTORS IN TRAFFIC RADAR

Yunlei Fu, Fu Yang, Baixiao Chen*

National Key Laboratory of Radar Singal Processing, Xidian University, Xi'an, China

C0010 A RANGE AND RADIAL VELOCITY MEASUREMENT METHOD BASED ON UP-CHIRP AND DOWN-CHIRP LFM SIGNAL IN PULSED RADAR

Hao Chen^{1*}, Yi Lei²

¹Key Lab of Aperture Array and Space Application, East China Research Institute of Electronic Engineering, Hefei, China

²School of Computer Science and Information Engineering, Hefei University of Technology, Hefei, China

C0041 BINARY CODE DESIGN FOR PULSE-DOPPLERRADAR PERFORMANCE ENHANCEMENT VIASLOW-TIME MODULATION

Ping Huang, Wenjun Wu, Jiong Xiao, Bo Tang*

College of Electronic Engineering, National University of Defense Technology, Hefei, China

C0060 WIDEBAND MIMO RADAR TRANSMIT BEAMPATTERN DESIGN VIA MANIFOLD OPTIMIZATION EMBEDDING WITH MOMENTUM INFORMATION

Laichun Li^{1,2}, Jinfeng Hu^{1,2}, Kai Zhong^{1,2},

Dongxu An^{1,2}, WeijieXiong^{1,2}

¹Yangtze Delta Region Institute (Quzhou), University of Electronic Science and

Technology of China, Quzhou, China

²Institute of Information and Communication Engineering



C0153 OPTIMIZATION METHOD OF INTER-PULSE PHASE AGILITY WAVEFORM

Zihao Liu^{1,2}, Lixiang Ren^{1,2*}, Huayu Fan^{1,3}, Quanhua Liu^{1,4}, Erke Mao^{1,2}

¹Radar Research Lab, School of Information and Electronics, Beijing Institute of Technology, Beijing 100081, China

²Key Laboratory of Electronic and Information Technology in Satellite Navigation (Beijing Institute of Technology), Ministry of Education, Beijing 100081, China ³Yangtze Delta Region Academy, Beijing Institute of Technology, Jiaxing 314033, China

⁴Chongqing Innovation Centre, Beijing Institute of Technology, Chongqing 401135, China

C0164 JOINT TRANSMIT SIGNAL AND RECEIVING FILTER DESIGNIN BARRAGE JAMMING WITH OPTIMIZED RECEIVED DYNAMIC RANGE

Yuan Cheng^{1,2*}, Xiuci Mo¹, Ming Gu¹, Jianfeng Lv¹, Jun Tang²

¹AVIC Leihua Electronic Technology Research Institute, 214083, Wuxi, China

² Tsinghua University, Department of Electronic Engineering, 100084, Beijing, China

C0201 INTEGRATED RADAR AND COMMUNICATION WAVEFORM DESIGN BASED ON SPACEBORNE ONE-BIT SAR SYSTEM

Xiaolu Tian¹, Peng Xiao^{2*}, Pengyu Ma², Yanan You³,

Wei Guo⁴ and Cheng Wang⁵

¹Space Star Technology Co., Ltd., Beijing, China

²College of Information Engineering, Capital Normal University, Beijing, China

³School of Artificial Intelligence, Beijing University of Posts and Telecommunications, Beijing, China

⁴School of Aerospace Science and Technology, Xidian University, Xi'an, China

⁵Qian Xuesen Laboratory of Space Technology, China Academy of Space Technology, Beijing, China

C0263 ROBUST WAVEFORM DESIGN FOR MIMO RADARDIRECTION FINDING

Da Li, Bo Tang*, Lei Xue

College of Electronic Engineering, National University of Defense Technology, Hefei, China

C0292 AN APPLIED OFDM CHIRP WAVEFORM DESIGNSCHEME FOR RADAR COINCIDENCE IMAGING

Biao Xue¹, Fan Shen², Gong Zhang, ^{1*}, Qijun Dai¹, Su Liu³

¹Key Laboratory of Radar Imaging and Microwave Photonics, Ministry of Education, No. 29, General Avenue, Nanjing, China

²Nanjing Marine Radar Institute, No. 30, Changqing Street, Nanjing, China

³School of Software Engineering Chongqing University of Posts and

Telecommunications Chongqing 400065, China



C0295 WAVEFORM DESIGN FOR PULSE RADAR BASED ON INTERRUPTED CODING MODULATION

Xiaobin Liu*, Qihua Wu, Zhaoyu Gu, Zhenyu Liu, Feng Zhao, Shunping Xiao The State Key Laboratory of Complex Electromagnetic Environment Effects on Electronics and Information System, College of Electronic Science and Technology, National University of Defense Technology, ChangSha, China

C0308 COUNTER-RECONNAISSANCE PERFORMANCE ANALYSIS OF AMPLITUDE CODED MODULATION RADAR WAVEFORM

Zhenyu Liu, Xiaobin Liu*, Qihua Wu, Feng Zhao, Zhiming Xu, Shunping Xiao The State Key Laboratory of Complex Electromagnetic Environment Effects on Electronics and Information System, College of Electronic Science and Technology, National University of Defense Technology, ChangSha, China

C0402 LOW-COMPLEXITY ALGORITHM FOR MASSIVE MIMO RADAR JOINT TRANSMIT WAVEFORM AND RECEIVE FILTER DESIGN

Minglong Deng^{1*}, Jing He¹, Qiu Yang¹²³, Xia Bijun¹, Ding Huai¹

¹National Key Laboratory of Electromagnetic Space Security, Chengdu, China

²School of Information and Communication Engineering, UESTC, Chengdu, China

³Unit 95786 of the PLA, Chengdu, China

C0442 INTEGRATED WAVEFORM DESIGN FOR MIMO DUAL FUNCTION RADAR-COMMUNICATION SYSTEM VIA MM-ADMM METHOD

Liangting Zhan¹, Jing Yang^{1*}, Ning Wang¹, Xianxiang Yu², Changan Shi³
¹School of Electrical and Information Engineering, Zhengzhou University, Zhengzhou, China

²School of Information and Communication Engineering, University of Electronic Science and Technology of China, Chengdu, China
³Unit 63891 of the People's Liberation Army, Luoyang, China

C0472 STCA RADAR MULTI-DIMENSIONAL AMBIGUITY FUNCTION CHARACTERISTICS OPTIMIZATION

Qikai Wang, Shengqi Zhu*, Xiongpeng He*, Lan Lan¹, Ximin Li, Hanghang Wang National Key Lab of Radar Signal Processing, Xidian University, No.2 South Taibai Road, 710071 Xi'an, China

C0487 RESEARCH ON SEGMENTED RECONSTRUCTION MULTIPLE FALSE TARGETS SUPPRESSION JAMMING TECHNOLOGY BASED ON IMPROVED QUANTUM-REAL GENETIC ALGORITHM

Qingping Wang^{1,2}, Yanqi Wang^{1,2*}, Chao Wang^{1,2}, Zhenghui Gong¹, Naichang Yuan^{1,2}
¹College of Electronic Science and Technology, National University of Defense Technology, Changsha, China

²State Key Laboratory of Complex Electromagnetic Environment Effects on Electronics and Information System, National University of Defense Technology, Changsha, China



C0497 JOINT OPTIMIZATION ALGORITHM FOR INTEGRATED TRANSMISSION AND RECEPTION OF OFDM DETECTION AND COMMUNICATION ON W-ADMM

Wenshuai Ji¹, Yuxiao Song¹, Hangyu Lin¹ Biao Tian^{1*}, Jingyang Xie¹ School of Electronics and Communication Engineering, Shenzhen Campus of Sun Yat-sen University, Shenzhen, China

C0516 DESIGN OF NON-UNIFORM FREQUENCY-PHASE HYBRID MODULATION RADAR WAVEFORM AND SEGMENTED COMPLEMENTARY MISMATCH FILTERING

Yuanshuai Li¹, Hao Zhang¹, Hongtu Shi², Shaoqiang Chang¹³, Yuxiang Chen^{4*}

¹Key Laboratory of Electronic and Information Technology in Satellite Navigation, Ministry of Education, Beijing Institute of Technology, 100081, Beijing, China

²Unit 93147 of The PLA, 610051, Chengdu, China

³Changaing Inspection Content Paiiing Institute of Technology, 401120, Changaing

³Chongqing Innovation Center, Beijing Institute of Technology, 401120, Chongqing, China

⁴Beijing Racobit Electronic Information Technology Co., Ltd., 100081, Beijing, China

C0566 EXTENDED RANGE DETECTION OF SEA-SURFACE TARGET BASED ON PRI-AGILE AND FREQUENCY- AGILE WAVEFORM

Yaxin Ji^{12*}, Yong Li¹, Huangrong Zhou²

¹School of Electronics and Information, Northwestern Polytechnical University, Xi'an, China

²AVIC Leihua Electronic Technology Research Institute, Wuxi, China

C0613 ON CYCLIC FREQUENCY SIDELOBE AND RANGESIDELOBE REDUCTION FOR LPI RADARWAVEFORM

Yujie Wang¹, Qiao Shi^{2*}, Tao Yu¹, Yu Zhou¹, Zhengchun Zhou²

¹The School of Mathematics, Southwest Jiaotong University, Chengdu, China

²The School of Information Science and Technology, Southwest Jiaotong University, Chengdu, China

C0615 SAR-COMMUNICATION INTEGRATION BASED ONFBMC-OQAM WAVEFORMS

Lingjun Dai*, Jie Wang, Jincheng Li, Meng Wang, Jiajia Fu Nanjing University of Information Science & Technology, Nanjing, China

C0632 OPTIMIZATION OF RADAR WAVEFORM BASEDON THE WEIGHTED AMBIGUITY FUNCTION BEHAVIOR

Xinhai Wang¹, Hu Song¹, Feng Xiong^{1*}, Zhenyu Wu¹, Su Liu², Qijun Dai³

¹Nanjing Marine Radar Institute, Nanjing, China

²School of Software Engineering, Chongqing University of Posts and

Telecommunications Chongqing, China

³Key Laboratory of Radar Imaging and Microwave Photonics, Ministry of Education, Nanjing University of Aeronautics and Astronautics, Nanjing, China



C0698 CHARACTERISTICS ANALYSIS OF STEPPED FREQUENCY CHIRP SIGNAL USING UNIFORM INTERRUPTED MODULATION

Tiehua Zhao, Qihua Wu*, Zhiming Xu, Feng Zhao and Shunping Xiao The State Key Laboratory of Complex Electromagnetic Environment Effects on Electronics and Information System College of Electronic Science and Technology, National University of Defense Technology, Changsha, China

C0726 A FORMAL STUDY OF THE DOPPLER TOLERANCE OF HIGHFREEDOM PARAMETERIZED FM (HFPFM) CODE

Jingkai Huang, Guodong Jin*, Xifeng Zhang, Yu Wang, Daiyin Zhu

C0786 INTER-PULSE CARRIER FREQUENCY AGILE DESIGN FOR COGNITIVE RADAR

Yin Li¹, Tao Fan¹, Xianxiang Yu¹, Lan Lan², Huai Ding^{3*}, Guolong Cui¹
¹School of Information and Communication Engineering, University of Electronic Science and Technology of China, Chengdu, the People's Republic of China
²National Key Laboratory of Radar Signal Processing, Xidian University, Xi'an, the People's Republic of China
³The 29th Research Institute of China Electronics Technology Group Corporation, Chengdu, the People's Republic of China

C0798 DESIGN OF MISMATCHED FILTER WITH GOOD DOPPLER TOLERANCE VIA MAJORIZATION MINIMIZATION

Hao Zhang¹, Yuanshuai Li¹, Shaoqiang Chang^{1,2}, Yuanyuan Song^{1*}

¹Key Laboratory of Electronic and Information Technology in Satellite Navigation, Ministry of Education, Beijing Institute of Technology, 100081, Beijing, China

²Chongqing Innovation Center, Beijing Institute of Technology, 401120, Chongqing, China

C0813 UNIMODULAR SEQUENCE SET DESIGN WITH LOWWEIGHTED CORRELATION PROPERTIES

Yuhang Gao^{1,2}, Lixiang Ren^{1,2*}, Huayu Fan^{1,3}, Quanhua Liu^{1,4}, Erke Mao^{1,2}

¹Radar Research Lab, School of Information and Electronics, Beijing Institute of Technology, Beijing 100081, China

²Key Laboratory of Electronic and Information Technology in Satellite Navigation (Beijing Institute of Technology), Ministry of Education, Beijing 100081, China

³Yangtze Delta Region Academy of Beijing Institute of Technology, Jiaxing, 314033, China

⁴Chongqing Innovation Center, Beijing Institute of Technology, Chongqing, 401120, China

C0849 DESIGN OF UNIMODULAR SEQUENCES WITHGOOD DOPPLER TOLERANCE WITH MIMO RADAR

Jiawei Qi, Lan Lan*, Guisheng Liao, Jingwei Xu, Shengqi Zhu National Key Laboratory of Radar Signal Processing, Xidian University, No.2 South Taibai Road, 710071, Xi'an, China



Poster Session 6: Advanced Signal Processing Algorithms

Time: 15: 00 - 16: 00, December 5, 2023

Place: Gaoke Junior Ballroon 2

Chair: Dr. Yupei Wang, Beijing Institute of Technology, China

Dr. Weidong Hu, Beijing Institute of Technology, China

C0001 NOISE-ASSISTED MULTIVARIATESUCCESSIVE VARIATIONAL MODE DECOMPOSITION

Lihong Qiao¹, Zehua Wang¹, Yuhang Shi¹

¹Department of Computer Science and Technology, Chongqing University of Posts and

Telecommunications Chongqing, China

C0002 RANGE-AMBIGUITY-FREE TARGET LOCALIZATION USING CHIRPED-FDA

Mengqi Liu¹, Shengheng Liu^{1,2*}, Hao Chi Zhang¹, Le Peng Zhang¹, Yahui Ma³

¹School of Information Science and Engineering, Southeast University, Nanjing 210096, China

²Purple Mountain Laboratories, Nanjing 211111, China

³China Academy of Electronics and Information Technology, Beijing 100041, China

C0031 SELECTION MATRIX DESIGN FOR SPARSE ARRAY SIGNAL PROCESSING

Yule Zhang^{1,2}, Hao Zhou^{2*}, Guoping Hu², Chenghong Zhan^{1,2}, Shuhan Guo^{1,2}

¹Graduate College, Air Force Engineering University, Xi'an, China

²Air and Missile Defense College, Air Force Engineering University, Xi'an, China

C0040 LEARNING-EMPOWERED FREQUENCY-DOMAIN SINGLE-SNAPSHOT DOA ESTIMATION IN FMCW AUTOMOTIVE RADARS

Mengfei Li¹, Shengheng Liu^{1,2*}, Lei Li³, Yixin Jin¹, Yongming Huang^{1,2}

¹School of Information Science and Engineering, Southeast University, Nanjing 210096, China

²Purple Mountain Laboratories, Nanjing 211111, China

³Hella Shanghai Electronics Co., Ltd., Shanghai 201201, China

C0044 ANGLE SUPER-RESOLUTION BASED ON IAA ALGORITHM OF ARPR

Rui Liu^{12*}, Huangrong Zhou², Jindong Zhang¹, Fan Ding²

¹NUAA College of Electronic and Information engineering, Nanjing Jiangsu in China ²AVIC Leihua Electronic Technology Research Institute, Wuxi Jiangsu in China

C0045 AN ALGORITHM FOR SEPARATING MOVING TARGETS FROM GROUND CLUTTER BASED ON BEAM PATTERN AMPLITUDE

Xiaoyu Qin, Tao Li*, Bin Deng, Jun Yi, Hongqiang Wang

College of Electronic Science, National University of Defense Technology, Changsha, China



C0058 BIOLOGICALLY INSPIRED VIRTUAL APERTURE EXPANSION METHOD FOR SMALL APERTURE MULTI-ANTENNA ARRAYS

HongBo Li¹, AiJun Liu^{2*}, Qiang Yang¹, Changjun Yu², Zhe Lyu²

¹School of Information and Electrical, Harbin Institute of Technology, Harbin, China

²School of Information and Electrical, Harbin Institute of Technology (Weihai), Weihai, China

C0082 CALIBRATION METHOD FOR GAIN-PHASE ERRORS OF HFSWR BASED ON SEA CLUTTER

HongBo Li¹, AiJun Liu^{2*}, Qiang Yang¹, Changjun Yu², Zhe Lyu²

¹School of Information and Electrical, Harbin Institute of Technology, Harbin, China

²School of Information and Electrical, Harbin Institute of Technology (Weihai), Weihai, China

C0161 COMPLEX CLUTTER SUPPRESSION ALGORITHM BASED ON SUBBAND PROCESSING FOR PASSIVE BISTATIC RADAR

Luo Zuo¹, Congsi Wang^{1*}, Ziqian Huang², Yuefei Yan¹, Wenjuan Wang¹, Jie Tan¹, MengWang³, Zhihai Wang⁴, Haitao Shi⁴, Yan Wang⁵

¹Guangzhou Institute of technology, Xidian University, 510555, Guangdong, China

²National Laboratory of Radar Signal Processing, Xidian University, 710071, Xi'an, China

³Research Institute of Shaanxi Huanghe Group Co., Ltd., 710043, Xi'an, China

⁴CETC No.38 Research Institute, Hefei, 230088, China

⁵School of Information and Control Engineering, Xi'an University of Architecture and Technology, Xi'an,710055, China.

C0193 ESTIMATION METHOD OF DIRECTION OF DEPARTURE VIA CONSTANT MODULUS CONSTRAINT ON MULTICARRIER SIGNAL

Ya Bin Li¹, Jing Yu Zhai¹, Fei Song¹, Chang Xiong Xia¹, Yi Peng Liu¹, Qun Wan^{1*}
¹School of Information and Communication Engineering, University of Electronic Science and Technology of China, Chengdu, China

C0194 AN ARBITRARY ARRAY PASSIVE LOCALIZATION ALGORITHM USING NEAR-FIELD EFFECTS

Xie Wei¹, Zhu Jiang², Qing Haobo², Zhao Chaoyue²

¹University of Electronic Science and Technology of China, Chengdu, China

²National Information Control Laboratory, Chengdu, China

C0248 TRANSLATIONAL ACCELERATION COMPENSATION OF SPACE TARGET VIA POLYNOMIAL FITTING

Jianjun Chen*, Jianlin Wu, Huijuan Xu, Tingtao Cui, Jie Gao, Sheng Luo Uint 63620, Lanzhou, China

C0296 ADAPTIVE DOPPLER PROCESSING FOR FOLDED CLUTTER MITIGATION OF INTER-PULSE PHASE-CODED WAVEFORM

Dehua Zhao*, Xiaojian Xu, Chunxiao Wu, Jinli Meng, Miaohong Cai, Liang Zhang Nanjing Research Institute of Electronics Technology, Nanjing, China



C0301 JOINT CHANNEL ESTIMATION AND ZERO-DOPPLER CLUTTER SUPPRESSION FOR PASSIVE RADAR UNDER MULTIPLICATIVE DISTORTIONS VIA REGULARIZED ECA

Yijia Guo¹, Jun Geng^{1*}, Siqi Liu¹

¹School of Electronics and Information Engineering, Harbin Institute of Technology, Harbin, China

C0317 CNN-GRU-BASED SINGLE-CHANNEL BLIND SOURCE SEPARATION OF COMPLEX SIGNALS

Weilin Luo¹, Xiaobai Li^{1*}, Hao Li¹, Hongbin Jin², Songzi Hao¹, Ruijuan Yang¹ Department of Intelligence, Air Force Early Warning Academy, Wuhan 430019, People's Republic of China

²Department of Air and space, Air Force Early Warning Academy, Wuhan 430019, People's Republic of China

C0321 COMPUTATIONALLY EFFICIENT COHERENT INTEGRATION ALGORITHM BASED ON DBO FOR WEAK MANEUVERING TARGET

Tingting Duan¹, Xiaoli Yi¹, Jinzhi Xiang^{1*}, Haoran Yang¹, Jiacheng Yu¹, Mo Su'e² ¹Beijing Institute of Radio Measurement, Beijing, China ²National University of Defense Technology, Hunan, China

C0336 JOINT RANGE AND ANGLE ESTIMATION WITH COPRIME FDA-MIMO RADAR

Xiaoxia Duan¹, Shengqi Zhu^{1*}, Lan Lan^{1*}, Ximin Li, Yuxiang Gao, Yixuan Guo ¹National Key Lab of Radar Signal Processing, Xidian University, No.2 South Taibai Road, 710071 Xi'an, China

C0343 AN APPROACH FOR MULTI-BEAM ANGLE MEASUREMENT AT SUBARRAY LEVEL

Jiaolong Shan^{1*}, Chengjun Lu¹, MingMing Guo²
¹AVIC Leihua Electronic Technology Research Institute, Wuxi, China
²Nanjing University of Aeronautics and Astronautics, Nanjing, China

C0344 A SINGLE-FRAME VELOCITY DISAMBIGUATION ALGORITHM FOR FMCW RADAR WITH HIGH-PRECISION RANGING

Zhengguang Xu^{1*}, Yaling Chen¹, ShanYong Wei¹, Peng Zhang²

¹School of Electronic Information and Communications, Huazhong University of Science and Technology, Wuhan 430074, China

²School of Geodesy and Geomatics, Wuhan University, Wuhan 430074, China

C0356 AN ADMM-BASED LOW-COMPLEXITY ALGORITHM FOR ATOMIC NORM MINIMIZATION IN DOA ESTIMATION

Teng Ma¹, Minglei Yang^{1*}, Hangui Zhu², Dingsen Zhou¹

¹National Key Laboratory of Radar Signal Processing, Xidian University, Xi'an, China ²School of electronic information, Wuhan University, Wuhan, China



C0374 FDA RADAR TARGET DETECTION UNDER THE ARRAY PHASE ERRORS

Libing Huang¹, Shunsheng Zhang^{2*}, Siyao Xiao², Wen-Qin Wang¹
¹School of Information and Communication Engineering, University of Electronic Science and Technology of China, Chengdu 611731, China
²Research Institute of Electronic Science and Technology, University of Electronic Science and Technology of China, Chengdu 611731, China

C0387 A MODIFIED ALTITUDE ESTIMATIONMETHOD FOR AIRBORNE SAR BY MULTI-CHANNEL DOPPLER SPECTRUMSHARPENING

Hong Hu*, Fengsheng Huang, Rengli Liu, Xuelian Zhong Key Laboratory of Aperture Array and Space Application, No. 38 Research Institute, China Electronics Technology Group Corporation, Hefei, China

C0391 A HIGH-RESOLUTION IMAGING ALGORITHM FOR SYNTHETIC APERTURE INTERFEROMETRIC RADIOMETRY BASED ON UNSUPERVISED PULSE-COUPLED NEURAL NETWORKS

Xinpeng Chen, Dong Zhu*, Fei Hu School of Electronic Information and Communications, Huazhong University of Science and Technology, Wuhan, China

C0424 AN OPTICAL TO SAR TRANSFORMATION METHOD FOR SAR IMAGE AUGMENTATION

Xiaokun Sun¹, Xinwei Li², Deliang Xiang³, Rui Feng⁴, Canbin Hu⁵* ¹²³⁴⁵College of Information Science and Technology, Beijing University of Chemical Technology, Beijing, China

C0427 A NOVEL GROUND-TRACK FMCW SAR IMAGING METHOD BASED ON MODIFIED WAVENUMBER DOMAIN ALGORITHM

Qing Ling¹, Jingtao Ma², Penghui Huang^{1*}, Peili Xi³, Chanjuan Zhao⁴, Qing Lu³, Yan Jiang³, Haitao Wang³, Xingzhao Liu¹

¹School of Electronic Information and Electrical Engineering, Shanghai Jiao Tong University, Shanghai, China

²Innovation Academy for Microsatellites of CAS, Shanghai, China

³Shanghai Institute of Satellite Engineering, Shanghai, China

⁴Shanghai Aerospace Electronics Technology Institute, Shanghai, China

C0462 DIRECT POSITIONING ALGORITHM BASED ON FREQUENCY DIVERSE MIMO RADAR

Ziheng Zhao, Bo Wang, Qi Liu, Yu Zhou, Rui Guo*

School of Electronics and Communication Engineering, Sun Yat-sen University, Shenzhen, China



C0471 NEURAL NETWORK-BASED SELF-INTERFERENCE CANCELLATION METHOD FOR IN-BAND FULL-DUPLEX SYSTEM

HongYu Zhu¹, WeiDong Hu², Chao Wang^{1*}, Yuan Ye³, NaiChang Yuan¹ ¹College of Electronic Science and Technology, National University of Defense Technology, Changsha, China

²National Key Laboratory of Automatic Target Recognition, National University of Defense Technology, Changsha, China

³Hunan Institute of Advanced Technology, Changsha, China

C0506 ISAR REFOCUSING ALGORITHM FOR MANEUVERING SHIP TARGETS SAR DATA BASED ON PARAMETRIC SPARSE BAYESIAN LEARNING

Shichao Xiong¹, Haobo Wang¹, Jiacheng Ni^{1*}, Hongwei Zhang¹, Benyuan Lv¹, HangYuan¹, Ying Luo¹, Qun Zhang^{1,2}

¹Information and Navigation College, Air Force Engineering University, Xi'an, China ²Key Laboratory of Wave Scattering and Remote Sensing Information, Fudan University, Shanghai, China

C0513 IMPROVED PROPAGATOR METHOD FOR RANGE AND ANGLE ESTIMATION WITH FDA-MIMO RADAR

Feilong Liu^{1*}, Shengqi Zhu^{1*}, Jingwei Xu¹, Ximin Li¹, Lan Lan¹, Zhixia Wu¹
¹National Key Laboratory of Radar Signal Processing, Xidian University, Shaanxi, China

C0529 A NEW ESTIMATOR FOR THE NUMBER OF HIGH-DIMENSIONAL SIGNALS USING RATIO OF HIGHER-ORDER MOMENTS

Lewen Zhang¹, Yao Rong^{1*}, Mengjiao Tang¹, Xiaolin Du², and Fan Li³

¹Yunnan Key Laboratory of Statistical Modeling and Data Analysis, Yunnan University, Kunming, China

²School of Computer and Control Engineering, Yantai University, Yantai, China ³CAAC Key Laboratory of Flight Techniques and Flight Safety, Civil Aviation Flight University of China, Guanghan, China

C0531 RESOLVING RANGE AMBIGUITY VIA TRANSMIT BEAMFORMING WITH TIME DIVERSITY ARRAY RADAR

Kun Yu¹, Shengqi Zhu^{1*}, Lan Lan¹, Biao Yang¹, Jingjing Zhu¹
¹National Key Laboratory of Radar Signal Processing, Xidian University, Xi'an, China

C0549 FAST BLOCK SPARSE BAYESIAN LEARNING FOR RECOVERY OF BLOCK-SPARSE SIGNAL

Zichen Ning, Juan Zhao*, Xia Bai, Tao Shan

School of Information and Electronics, Beijing Institute of Technology, Beijing 100081, China



C0553 SYNTHESIS OF SPARSE LINEAR ARRAYS WITH TENSOR **DECOMPOSITION**

Yangjingzhi Zhuang¹, Yuxin Xu¹, Xuejing Zhang^{1*}, Zishu He¹,

Ziwei Wang², HongfeiYang³, Lili He³

¹University of Electronic Science and Technology of China, Chengdu, China

²Beijing institute of Control and Electronics Technology, Beijing, China

³Jiangnan Institute of Mechanical and Electrical Design, Guivang, China

COHERENT INTEGRATION FOR PASSIVE RADAR BASED ON SPARSE C0556 REPRESENTATION AND ATOMIC NORM MINIMIZATION

Xinying Fu, Xia Bai*, Juan Zhao, Tao Shan

School of Information and Electronics, Beijing Institute of Technology, Beijing, China

STEEL REINFORCEMENT POLARIZATION CHARACTERISTIC C0558 CALIBRATION METHOD BASED ON ALFORD ROTATION

Shubo Liang¹, Xiaopeng Yang¹, Conglong Guo¹, Yanjie Cao¹, Tian Lan^{2*}

¹School of Information and Electronics, Beijing Institute of Technology, Beijing, China

²Chongging Innovation Center, Beijing Institute of Technology, Chongging, China

TARGET POSITIONING WITH THE MS-MU-MIMO-OFDM SIGNAL C0562 BASED ON THE UNITARY APPROXIMATE MESSAGE PASSING

Xiaoyong Lyu^{1*}, Dongfang Luo¹, Baojin Liu¹, and Wenbing Fan¹

¹School of Electrical and Information Engineering, Zhengzhou University, Zhengzhou, 450001, China

C0572 MARITIME RADAR WEAK TARGET DETECTION AGAINST WEATHER CLUTTER BASED ON FCOS NETWORK AND DYNAMIC RELU

Yulei Qian^{1*}, Chun Ding¹, Ying Lu¹, Haocheng Yang¹, Huaxing Kuang¹,

Yuanpeng Liu¹, Yimian Dai²

¹Nanjing Marine Radar Institute, Nanjing, China

²College of Computer Science and Engineering, Nanjing University of Science and Technology, Nanjing, China

COHERENT PROCESSING METHOD FOR FREQUENCY AGILE RADAR C0586

Yang Li¹²³, Xiangyu Wang¹³, Nan Liu¹²³, Zaiyang Wang¹³, Xueyao Hu^{123*}

¹School of Information and Electronics, Beijing Institute of Technology, Beijing, China

²Beijing Institute of Technology Chongqing Innovation Center, Chongqing, China

³Electromagnetic Sensing Research Center of CEMEE State Key Laboratory, Beijing, China

SPECTRAL-SPATIAL ATTENTION FUSION TRANSFORMER FOR C0616 HYPERSPECTRAL IMAGE CLASSIFICATION

Xiangyu Ji¹, Jingpeng Gao¹, Geng Chen^{1*}, Lu Gao²

¹College of Information and Communication Engineering, Harbin Engineering

University, Harbin, China

²National Key Laboratory of Science and Technology on Test Physics and Numerical Mathematics, Beijing Institute of Space Long March Vehicle, Beijing, China



C0624 ANECHOIC CHAMBER EQUIVALENT SIMULATION METHOD FOR INTERMITTENT TRANSCEIVER ECHO BASED ON SPACE TARGET ELECTROMAGNETIC SCATTERING DATA

Zhenyu Qiao, Xiaobin Liu, Ailun Xie, Qihua Wu, Feng Zhao, Ling Wang*
The State Key Laboratory of Complex Electromagnetic Environment Effects on
Electronics and Information System, College of Electronic Science and Technology,
National University of Defense Technology, Changsha, China

C0631 MoPPE: A MOMENT-PERCENTILE PARETO ESTIMATOR FOR SEA CLUTTER

Jianrong Zhang^{1*}, Haocheng Yang¹, Yuanpeng Liu¹, Yulei Qian¹, Qi Wang¹, Huaxing Kuang¹
¹Nanjing Marine Radar Institute, Nanjing, China

C0673 HIGH RESOLUTION ISAR IMAGING BASED ON 2-D FMFSBL-NET

Xinyi Tang^{1*}, Yujie Zhang¹, Xueru Bai¹

¹National Key Laboratory of Radar Signal Processing, Xidian University, Xi'an, China

C0682 KULLBACK-LEIBLER DIVERGENCE BASED ANGLE ESTIMATION IN LOW SNR

Huageng Liu¹, Xinliang Chen^{2*}

¹School of Mathematics and Statistics, Beijing Institute of Technology, Beijing, China ²Yangtze Delta Region Academy of Beijing Institute of Technology, Jiaxing, China

C0683 GRIDLESS DOA ESTIMATION FOR AUTOMOTIVE RADARS WITH VARIOUS ARRAY GEOMETRIES: THE NON-VANDERMONDE ATOMIC SOFT THRESHOLDING APPROACH

Silin Gao^{1,2,3}, Muhan Wang^{1,2,3,4,5}, Zhe Zhang^{1,4,5*}, Bingchen Zhang^{1,2,3}, Yirong Wu^{1,2,3} ¹Aerospace Information Research Institute, Chinese Academy of Sciences, Beijing 100094, China

²Key Laboratory of Technology in Geo-spatial Information Processing and Application System, Chinese Academy of Sciences, Beijing 100190, China

³School of Electronic, Electrical and Communication Engineering, University of Chinese Academy of Sciences, Beijing 100049, China

⁴Key Laboratory of Intelligent Aerospace Big Data Application Technology, Suzhou 215123, China

⁵Suzhou Aerospace Information Research Institute, Suzhou 215123, China

C0685 A ROBUST HIGH-RESOLUTION SPARSE ISAR IMAGING METHOD BASED ON DEEP UNFOLDING NETWORK

Yuhang Tian^{1*}, Yue Wang¹, Xueru Bai¹

¹National Key Laboratory of Radar Signal Processing, Xi'an, China

C0686 MULTI-SOURCE JOINT IMAGING METHOD FOR SHIPBORNE GNSS-S

Wenning Gao^{1,2}, Fuzhan Yue^{1,2*}, Changhu Xue^{1,2}, Zhilong Zhao^{1,2}, Zhenghuan Xia^{1,2}
¹State Key Laboratory of Space-Earth Integrated Information Technology, Beijing, China

²Beijing Institute of Satellite Information Engineering, Beijing, China



C0687 PASSIVE RADAR DIRECT WAVE SIGNAL RECONSTRUCTION METHOD BASED ON FRACTIONAL DOMAIN BLIND SOURCE SEPARATION

Jiangyun Deng¹, Zhi Sun^{1*}, Haonan Zhang¹, Xingtao Jiang¹,

Zihao Xiao¹, Xiaolong Li¹, Guolong Cui¹

School of Information and Communication Engineering, University of Electronic Science and Technology of China, Chengdu, the People's Republic of China

C0704 AN INCREMENTAL RANGE AND UNAMBIGUOUS VELOCITY ESTIMATION APPROACH WITH FDAMIMO RADAR

Yanxing Wang¹, Shengqi Zhu^{1*}, Lan Lan^{1*}, Ximin Li¹, Feilong Liu¹, Zhuochen Chen¹ National Key Laboratory of Radar Signal Processing, Xidian University, Xian, China

C0723 FASTICA BASED SINGLE-CHANNEL RADAR SIGNAL SEPARATION ALGORITHM

Xinyu Wang¹, Jin Zhao², Xianliang Wu^{3*}

¹Key Lab of Intelligent Computing & Signal Processing, Ministry of Education, Anhui University, Hefei, China

²Key Lab of Intelligent Computing & Signal Processing, Ministry of Education, Anhui University, Hefei, China

³Key Lab of Intelligent Computing & Signal Processing, Ministry of Education, Anhui University, Hefei, China

C0749 POWER EQUALIZATION MODEL BASED ON NEURAL NETWORKS FOR UNEQUAL POWER DOA ESTIMATION

Jun Wang^{1,2,3}, Yan Chang¹, Zihan Wu¹, Zhiquan Zhou^{1,2,3*}

¹Harbin Institute of Technology (Weihai), Weihai, China

²Shandong Provincial Key Laboratory of Marine Electronic Information and Intelligent Unmanned Systems

³Key Laboratory of Cross-Domain Synergy and Comprehensive Support for Unmanned Marine Systems, Ministry of Industry and Information Technology

C0755 NON-CONTACT RADAR VITAL SIGNS DETECTION BASED ON DBO-VMD AND COEFFICIENT DISCRIMINATION

Hongtao Zhao¹, Minglei Yang^{1*}, Longtao Chang¹, Xueyi Wang¹

¹National Key Laboratory of Radar Signal Processing, Xidian University, Xi'an, China

C0761 QUANTUM FAST ITERATIVE SHRINKAGE THRESHOLDING ALGORITHM FOR RADAR IMAGE RECOVERY

Xiaowen Liu¹, Ying Luo², Fang Yuan¹, Kai Li1, Haipeng Li¹

¹Test Center, National University of Defense Technology, Xi'an, China

²Institute of Information and Navigation, Air Force Engineering University, Xi'an, China

C0801 NR-ADMM-NET: A NOISE ROBUST TIME-FREQUENCY ENHANCEMENT METHOD

Xiaodan Liu^{1*}, Xiaotian Liu¹, Xueru Bai¹

¹National Key Laboratory of Radar Signal Processing, Xidian University, Xi'an, China



C0844 SPECTRUM-DECOMPOSITION BASED FAST-TIME DOMAIN ALGORITHM FOR SAR ECHO GENERATION

Yingying Zhang, Ming Shi, Jie Guo, Zao Wang, Song Zhou School of Information Engineering Nanchang University, Nanchang, China

C0852 LOW-COMPLEXITY DOA AND POLARIZATION ESTIMATION VIA MOVING SPARSE NESTED ARRAY

Lijun Lu¹, Guojun Jiang^{1*}, Yunlong Yang², Rui Xu¹, Ge Tang¹, Keyu Zhai¹ School of Information Science and Engineering, East China University of Science and Technology, Shanghai, China

²School of Information Science and Technology, Donghua University, Shanghai, China

C0859 SPATIALLY VARYING SIDELOBE SUPPRESSION FOR SPACEBORNE SAR TERRAIN MATCHING CURVED IMAGING

Chenyu Li^{1,2}, Yan Wang^{1,2,3*}, Xuan Wang¹, Hui Kuang⁴, Zegang Ding^{1,2,3}
¹Radar Research Lab, School of Information and Electronics, Beijing Institute of Technology, Beijing 100081, China

²Yangtze Delta Region Academy of Beijing Institute of Technology, Jiaxing 314019, China

³Beijing Institute of Technology, Chongqing 401331, China

⁴Remote Sensing Satellite General Department of China Academy of Space Technology, Beijing, 100094, China

C0873 A LONG-TIME COHERENT INTEGRATION METHOD FOR MARINE MOVING TARGET DETECTION WITH GNSS-S RADAR

Yao Zhang¹, Hongqiang Wang¹, Yue Pang¹, Shichao Jin¹, Zhenghuan Xia^{1*}
¹State Key Laboratory of Space-Ground Integrated Information Technology, Beijing Institute of Satellite Information Engineering, Beijing, China

C0887 A FAST BACK-PROJECTION ALGORITHM BASED ON EQUIVALENT SLANT RANGE MODEL FOR HIGH-SOUINT SAR IMAGING

GaoTian Xu¹, Tianyi Ca², Yachao Li^{1*}, Tinghao Zhang¹

¹National Key Laboratory of Radar Signal Processing, Xidian University, Xi'an, China ²Beijing Institute of Remote-Sensing Equipment, Beijing, China

C0896 SIMULTANEOUS EXTRACTION-OF-REFERENCE AND DIRECTION-FINDING FOR COHERENT SIGNALS

Xiang Yu Peng¹, Lu Yao Sun¹, Ning Liu², Kai Chang², Qun Wan^{1*}
¹School of Information and Communication Engineering, University of Electronic Science and Technology of China, Chengdu, China
²Northern Institute of Electronic Equipment, Beijing, China

C0930 DEEP SBL NETWORK-BASED DOA ESTIMATION FOR NESTED ARRAY WITH MUTUAL COUPLING

Xiaolong Su, Zhenghui Gong*, Panhe Hu, Tianpeng Liu and Zhen Liu College of Electronic Science and Technology, National University of Defense Technology, Changsha 410073, China



C0953 A COHERENT WEAK SIGNAL DIRECTION FINDING METHOD BASED ON ANISOTROPIC COUPLING

Qun Wan^{1*}, Bo Chen Du¹, Si Long Tang², Yan Hong Liu², Ning Liu³, Kai Chang³
¹School of Information and Communication Engineering, University of Electronic Science and Technology of China, Chengdu, China
²Tongfang Industrial Co., Ltd

³Northern Institute of Electronic Equipment, Beijing, China

C0966 JOINT PULSE SIGNAL DETECTION AND DOA ESTIMATION ALGORITHM BASED ON EIGENVALUE DISTRIBUTION of SAMPLE AUTOCORRELATION MATRIX

Xiang Yu Peng¹, Rui Dong Liu¹, Ning Liu², Kai Chang², Qun Wan^{1,3*}
¹School of Information and Communication Engineering, University of Electronic Science and Technology of China, Chengdu, China
²Northern Institute of Electronic Equipment, Beijing, China
³Precision Measurement Radar System Technology Key Laboratory of Sichuan Province

C0970 SPARSE REPRESENTATION BASED DOA ESTIMATION OF MIXED CIRCULAR AND NON-CIRCULAR SIGNALS

Jinfeng Zhang, Liya Xu, Ping Chu, Qianhui You, Bin Liao Guangdong Key Laboratory of Intelligent Information Processing, College of Electronics and Information Engineering, Shenzhen University, Shenzhen 518060, China

C0985 PARAMETER ESTIMATION FOR COMPOUND INTERRUPTED SAMPLING AND REPEATING JAMMING

China

Liyi Liu¹, Qinzhe Lv¹, Yaojun Wu¹, Yinghui Quan^{1*}
¹Department of Remote Sensing Science and Technology, School of Electronic Engineering, Xidian University, Xi'an 710071, China

C1000 QUADRATURE PHASE-CODED SIGNAL MODEL AND SIGNAL PROCESSING METHOD FOR FREQUENCY DIVERSE ARRAY RADAR

Changjie Wang¹, Siqi Li^{2*}, Xinliang Chen¹, Quanhua Liu²

¹Key Laboratory of Electronic and Information Technology in Satellite Navigation (Beijing Institute of Technology), Ministry of Education, Beijing 100081, China

²Chongqing Innovation Center, Beijing Institute of Technology, Chongqing 401135,



Poster Session 7: Advanced Radar Application

Time: 15: 00 - 16: 00, December 5, 2023

Place: Gaoke Junior Ballroon 2

Chairs: Dr. Bin Wang, Beijing Institute of Technology, China

Dr. Gen Li, Beijing Institute of Technology, China

Prof. Yuhao Yang, The 14th Research Institute of China Electronics Technology

Group Corporation, China

B0136 THE SYNTHESES DESIGN OF AN S-BAND 32-CHANNELBROADBAND FILTER AND MONITORING NETWORK

Songtao Xi¹, Rui Xu²

¹Nanjing Glarun Defense System Co., Ltd, Nanjing, China

²Nanjing Research Institute of Electronics Technology, Nanjing, China

B0203 DESIGN OF ASYMMETRIC BEAM ANTENNA AND ITS GAIN JITTEROPTIMIZATION METHOD

Song Li, Ziqiang Tong*

Freetech Intelligent Systems Co., Ltd, Shanghai, China

B0243 SURFACE MOUNTED HIGH-POWER DIRECTIONAL COUPLER BASED ON CERAMIC QUAD FLAT NO-LEAD PACKAGE

Xi-tong Feng¹, Xiao-ju Zhu², Qian Li¹, Zheng-bin Wang^{1*}

¹The College of Electronic and Optical Engineering, Nanjing University of Posts and Telecommunications, Nanjing, China

²Portland Institute, Nanjing University of Posts and Telecommunication, Nanjing, China

B0256 OPTIMIZATION DESIGN OF POWERDENSITYANDCOMPREHENSIVE EFFICIENCY FOR Ka BANDSOLID STATE TRANSMITTING DEVICE

Xi Xia, Heng Zang, Xiaochao Jing, Xiaofan Xu* NO.724 Research Institute of CSSC, Nanjing, China

B0287 CAVITY FILTER WITH MIXED ELECTROMAGNETIC COUPLING

Han-ping Fang¹, Xi-tong Feng², Xu Zhang², Zheng-bin Wang^{2*}

¹Nanjing glarun defence system co., ltd., Nanjing 210039, China.

²The College of Electronic and Optical Engineering, Nanjing University of Posts and Telecommunications, Nanjing, China

B0339 A QUANTIZED LOBES REDUCTION METHODBASED ON THINNED STRATEGY FOROVERLAPPED SUBARRAY ARCHITECTURE

Hui Zeng¹, Zhenhai Xu^{1*}, Gongqing Yang¹, LuoShengbin Wang¹, Wei Dong², Shangqing Pu¹, Shunping Xiao¹

¹College of Electronic Science and Technology, National University of Defense Technology, Hunan, Changsha, China

²National University of Defense Technology, Hunan, Changsha, China



B0340 MODULAR SUBARRAYED LARGE-ELEMENTSPACING ARRAY DESIGN UTILIZING GRADIENT OPTIMIZATION

Gongqing Yang*, Hui Zeng, Zhenhai Xu, Shengbin Luo Wang The auothors are with the State Key Laboratory of Complex Electromagnetic Environmental Effects on Electronics and Information System, National University of Defense Technology, Changsha 410073, China

B0383 DIFFERENCE PATTERN SYNTHESIS FOR SUBARRAYED MONOPULSELINEAR ARRAY VIA COMPRESSED SENSING

Xiaowen Zhao^{1,2*}, Yunhua Zhang^{1,2}

¹CAS Key Laboratory of Microwave Remote Sensing, National Space Science Center, Chinese Academy of Sciences, Beijing, China ²The University of Chinese Academy of Sciences, Beijing, China

B0454 SUBARRAYED ARRAY THINNING USING ITERATIVE FFT

Bingfan Liu^{1*}, Zhenyu Li¹, Baixiao Chen², Bing Gao¹, Huaigen Zhang¹
¹Nanjing Research Institute of Electronics Technology, Nanjing, China
²National Laboratory of Radar Signal Processing, Xidian University, Xian, 710071, China

B0482 MULTI-OBSERVATION SCHEME FOR ARBITRARY SPARSE ARRAY MOTION

Yule Zhang^{1,2}, Hao Zhou^{2*}, Guoping Hu², Ghenghong Zhan^{1,2}, Shuhan Guo^{1,2}
¹Graduate College, Air Force Engineering University, Xi'an, China
²Air and Missile Defense College, Air Force Engineering University, Xi'an, China

B0538 A NOVEL PHASE-ONLY PATTERN NULLING ALGORITHM

Chengjun Lu*, Ziqiang Meng, Jiaolong Shan AVIC Leihua Electronic Technology Institute, Wuxi, China

B0605 PERFORMANCE ANALYSIS OF SCANNING GAIN FOR IRREGULAR ULTRA WIDEBAND PHASED ARRAY ANTENNAS BASED ON SUBARRAYS

Liang Zhou, Yongcai Liu, Haonan Yang, and Jin Meng National Key Laboratory for Electromagnetic Energy, Wuhan, China

B0799 LOW-PROFILE ORBITAL ANGULAR MOMENTUM ANTENNA WITH CIRCULAR POLARIZATION BASED ON

POLARIZATION-CONVERSION TRIFUNCTIONAL METASURFACE

Li Guo*, Longxin Jiao, Wanchun Yang

School of Automation and Electronic Information, Xiangtan University, Xiangtan, China

B0871 A LOW-PROFILE MINIATURIZED SECOND-ORDER BANDPASS FREQUENCY SELECTIVE SURFACEBASED ON LIQUID CRYSTAL

Jian-Feng Lv^{1*}, Yong Zhang¹, Tao Zhang¹, Yuan Cheng¹, Fan-Yi Meng²
¹AVIC Lei hua Electronic Technology Institute, Wuxi, China
²Harbin Institute of Technology, Harbin, China



B795 CORRELATION ANALYSIS OF ENTROPY AND SCANNING PERFORMANCE BASED ON IRREGULAR SUBARRAY DESIGN

Xinxin Li¹, Wei Dong^{2*}, Zhenhai Xu¹, Shunping Xiao¹

¹College of Electronic Science and Technology, National University of Defense Technology, Changsha, China

²College of Advanced Interdisciplinary Studies, National University of Defense Technology, Changsha, China

B820 THE DESIGN OF RF-DIGITAL INTEGRATED MICROSYSTEM FOR REMOTE SENSING APPLICATIONS

Guoliang Zhu^{1,2*}, Xuan Wang², Jinjian Zhang², Feng Liu²

¹Beijing Institute of Technology, Beijing, China

²Beijing Research Institute of Telemetry, Beijing, China

C0038 A NOVEL DICTIONARY-CORRECTED SPARSERECOVERY STAP ALGORITHM BASED ON PRIOR KNOWLEDGE

Zhiqi Gao^{1,2}, Caimei Zhao^{1,2}, Pingping Huang^{1,2*}, Wei Xu^{1,2}, Weixian Tan^{1,2} ¹College of Information Engineering, Inner Mongolia University of Technology, Hohhot 010080, China

²Inner Mongolia Key Laboratory of Radar Technology and Application, Hohhot 010051, China

C0062 DESIGN OF AGILE MULTI-BEAM WAVE CONTROL SYSTEM BASEDON KA PHASED ARRAY ANTENNA

HUANG Zhen, DONG Huijuan, YU Qingfa

No.38 Research Institute of China Electronic Technology Group Corporation, Heifei, China

C0084 A DIRTY PAPER FORCING ZERO MULTI-BEAMFORMING ALGORITHM FOR KA-BAND RADAR

Yumeng Zhang, Xinyi Zha, Xiaoqing Xia*

Nanjing Glarun Defense System Co., Nanjing, China

C0100 A MODIFIED GENETIC ALGORITHM BASED ONTHE MONARCH SCHEME FOR THINNED PLANARARRAY SYNTHESIS

Zheming Guo, Baixiao Chen*, Saiqin Xu, Hao Lian

National Key Laboratory of Radar Signal Processing, Xidian University, Xi'an, China

C0141 A NOVEL MIMO-STAP FILTER FOR HETEROGENEOUS CLUTTER SUPPRESSION AND JOINT TRANSMIT WAVEFORM DESIGN

Lai Jiang¹, Yaowen Li², Yu Liu^{1*}, Zhizhuo Jiang²

¹Department of Electronic Engineering, Tsinghua University, Beijing, China

²Tsinghua Shenzhen International Graduate School, Tsinghua University, Shenzhen, China

C0189 A FAST OFF-GRID STAP ALGORITHM BASED ON MARGINAL LIKELIHOOD MAXIMIZATION

Xinying Zhang, Tong Wang*

National Key Laboratory of Radar Signal Processing Xidian University, Xi'an City, China



C0217 ANALYSIS ON THE MINIMAL NUMBER OF UNIFORM SUB-BANDS FOR WIDEBAND ADAPTIVE BEAMFORMING

Zhenzhen Hu¹, Jun Wang^{1,2}, Zhao Dong¹, Bin Yang^{1*}

¹School of Electronic and Information Engineering, Beihang University, Beijing, P. R. China

²Hangzhou Innovation Institute of Beihang University, Hangzhou, P. R. China

C0345 DIRECTION-OF-ARRIVAL ESTIMATION AND SELF-CALIBRATION IN PARTIALLY CALIBRATED ACOUSTIC VELOCITY SENSORS

Jianmin Li¹, Wei Zhang²

¹The 29th Research Institute of China Electronics Technology Group Corporation, Chengdu, China

²National Key Laboratory of Electromagnetic Space Security, Chengdu, China

C0390 DATA-DEPENDENT CHANNEL SELECTION METHOD FOR STAP BASED ON MVDR CRITERION

Li Yu¹, Chen Jinming¹, Cheng ZiYang², Wang Weiwei^{1*}, Zhang Jun¹, Wu Tao¹, Duan Chongdi¹

¹Xi'an Institute of Space Radio Technology, No.504, East Changan Street, Changan district, Xi'an, China

²University of Electronic Science and Technology of China, No. 2006, Xiyuan Street, West Gaoxin district, Chengdu, China

C0395 PERFORMANCE ANALYSIS OF SUBARRAY-LEVEL STAP FOR SPACE-BASED EARLY WARNING RADAR

Yufan Li¹, Xingjia Yang¹, Keqing Duan^{1*}, Yongliang Wang²

¹School of Electronics and Communication Engineering, Sun Yat-Sen University, Shenzhen, China

²Wuhan Early Warning Academy, Wuhan, China

C0545 ROBUST ADAPTIVE BEAMFORMING BASED ON INTERFERENCE STEERING VECTOR ESTIMATION AND PROBABILITY CONSTRAINED UNDER POSITION ERRORS

Wolin Li1, Bowen Han¹, Hongzhe Miao^{1,2}, Xiaodong Qu^{1*}, Xiaopeng Yang^{1,2} ¹School of Information and Electronics, Beijing Institute of Technology, Beijing 100081, China.

²Yangtze Delta Region Academy of Beijing Institute of Technology, Jiaxing 314001, China.

C0589 CRAMÉR-RAO BOUNDS OF DIRECTION-OF-ARRIVAL ESTIMATION FOR END-FIRE ARRAY AIRBORNE RADAR

Haihong Wang¹, Runrong Chen¹, Wenchong Xie², Keqing Duan^{1*}

¹School of Electronics and Communication Engineering, Sun Yat-sen University, Shenzhen, China

²Wuhan Early warning Academy, Wuhan, China



C0724 QUANTIZATION ANALYSIS OF FREQUENCY DIVERSE ARRAYS BASED ON SYMMETRICLOGARITHMS FREQUENCY OFFSET

Changyu Pei^{1,2*}, Wei Xu^{1,2}, Pingping Huang^{1,2}, Weixian Tan^{1,2}, Zhiqi Gao^{1,2}, Yaolong Qi^{1,2}

¹Inner Mongolia Key Laboratory of Radar Technology and Application, Hohhot, Inner Mongolia, China

²College of Information Engineering, Inner Mongolia University of Technology, Hohhot, Inner Mongolia, China

C0851 AN APPROACH TO WEAK SIGNAL EXTRACTION UNDER IGNORANCE OF DIRECTION OF ARRIVAL

Ning Liu^{1,2}, Yi Liu¹, Kai Chang², Xiang Yu Peng¹, Qun Wan^{1*}
¹University of Electronic Science and Technology of China, Chengdu, China
²Northern Institute of Electronic Equipment, Beijing, China

C0923 KNOWLEDGE-AIDED COVARIANCE MATRIX ESTIMATION ALGORITHM BASED ON GEOMETRIC MEAN IN STAP FOR AIRBORNE RADAR

Yang Jing¹, Xiaolin Du^{1*}, Guolong Cui², Jibin Zheng³, Jianbo Li⁴

¹School of Computer and Control Engineering, Yantai University, Yantai, China

²School of Information and Communication Engineering, University of Electronic Science and Technology of China, Chengdu, China

³National Key Laboratory of Radar Signal Processing, Xidian University, Xi'an, China

⁴School of Communication and Information Engineering, Chongqing University of Posts and Telecommunications, Chongqing, China

C0982 RADAR AND COMMUNICATION SPECTRAL COEXISTENCE DESIGN UNDER MOBILE MULTI-TARGET SCENARIOS

Junhui Qian^{1*}, Jinru Zhang¹, Zhuoran Sun¹, Guobin Qian², Shiyuan Wang²
¹School of Microelectronic and Communication Engineering, Chongqing University, Chongqing, 400044, China

²School of Electronic and Information Engineering, Southwest University, Chongqing, 400715, China

G015 WATER LEVEL VARIATION OF HONGZE LAKE MEASURED BY TIANGONG-2 INTERFEROMETRIC IMAGING RADAR ALTIMETER

Xueyan Kang^{1*}, Yunhua Zhang¹, Yanhong Wang², Xiao Dong¹, Wenshuai Zhai¹ CAS Key Laboratory of Microwave Remote Sensing, National Space Science Center, Chinese Academy of Sciences, Beijing, China

²River and Coastal Engineering Department, Nanjing Hydraulic Research Institute, Nanjing, China



G027 AN ENHANCING BIOLOGICAL ECHO CLASSIFICATION METHOD WITH POLARIMETRIC WEATHER RADAR USING RANDOM FOREST CLASSIFIERS

Zhuoran Sun^{1,2,3}, Rui Wang^{1,2,3*}, Kai Cui^{1,2,3,4}, Huafeng Mao^{1,2,3},

Cheng Hu^{1,2,3}, DongliWu⁵

¹Radar Research Laboratory, School of Information and Electronics, Beijing Institute of Technology, Beijing, China, 100081

²Advanced Technology Research Institute, Beijing Institute of Technology, Jinan, China, 250300

³Beijing Key Laboratory of Embedded Real-time Information Processing Technology, Beijing, China, 100081

⁴School of Computer Sciences, Beijing Institute of Technology, Beijing, China, 100081 ⁵Meteorological Observation Centre of China, Meteorological Administration, Beijing, China, 100081

G106 DESIGN AND GROUND EXPERIMENT OF ASTEROID INTERNAL STRUCTURE DETECTION RADAR (AISDR) ONBOARD TIANWEN-2 MISSION

Ruidong Liu^{1*}. Shuanlao Li¹. Shi Zheng¹. Yinguang He¹. Shun Dai².

Peng Liu³.Hongxing Dang¹. Xiaomin Tan¹

¹Xi'an Branch China Academy of Space Technology, Xi'an,100071, China

²National Astronomical Observatories, Chinese Academy of Sciences, Beijing 100101, China National Space Science Centre, Beijing 100190, China

G125 SSA-LSTM URBAN SURFACE DEFORMATION CHANGE PREDICTIVE MODEL RESEARCH BASED ON TIMING INSAR

Yuejuan Chen^{1,2}, Siai Du^{1,2}, Pingping Huang^{1,2*}, Cong Ding^{1,2},

Yaolong Qi^{1,2}, WeixianTan^{1,2}, Wei Xu^{1,2}, Bo Yin^{2,3}

¹College of Information Engineering, Inner Mongolia University of Technology, Hohhot 010080, China

²Inner Mongolia Key Laboratory of Radar Technology and Application, Hohhot 010051, China

³College of Resources and Environmental Engineering, Inner Mongolia University of Technology, Hohhot010051, China

G235 RETRIEVAL OF PRECIPITATION INTENSITY BY DOPPLER PROCESSING AND LINEAR REGRESSION USING Ka-BAND CW RADAR

Genhua Chen, Taorong Qiu, Man Hu, Zheye Tang

Nanchang Institute of Technology (NIT), Nanchang, China

G264 RESEARCH OF OBSERVING HARBOUR MARINE FOGS AND RETRIEVING VISIBILITY BASED ON MILLIMETER WAVE RADAR

Liu Guangpu¹, Chen Binyuan^{2*}

¹Atmospheric Sounding and Technical Support Centre of Fujian Province, Fuzhou, China

^{2*}Zhangzhou Meteorological Bureau, Zhangzhou, China



G307 RESEARCH ON RADAR IMAGE CHANGE DETECTION BASED ON WEIGHT DENOISING AND DISCRETE COEFFICIENT K-MEANS CLUSTERING

Yuejuan Chen^{1,2}, YangLiu^{1,2}, Pingping Huang^{1,2*}, Yaolong Qi^{1,2},

Weixian Tan^{1,2}, Wei Xu^{1,2}, Bo Yin^{2,3}

¹College of Information Engineering, Inner Mongolia University of Technology, Hohhot 010080, China

²Inner Mongolia Key Laboratory of Radar Technology and Application, Hohhot 010051, China

³College of Resource and Environmental Engineering, Inner Mongolia University of Technology, Hohhot010051, China

G310 DETECTING VERTICES OF HYPERBOLAS IN GPR DATA USING FULLY CONVOLUTIONAL NEURAL NETWORK

Conglong Guo¹, Xiaopeng Yang^{1,2}, Shubo Liang^{1,2}, Yanjie Cao¹, Tian Lan^{1,2*}

¹Beijing Institute of Technology, Beijing, China

²Chongqing Innovation Center, Beijing Institute of Technology, Chongqing, China

G320 A TIME-VARIANT CROSS-TRACK ERROR PHASE REMOVAL METHOD FOR ATI-SAR

Shuhang Wang^{1,2}, Weiya Kong¹, Feng Xiao¹, Yong Zhao¹, Wei Dong¹, Hanwei Sun^{1*}

¹Beijing Institute of Radio Measurement, Beijing 100039, China

²The Graduate School of Second Academy of China Aerospace, Beijing 100854, China

G329 A QUANTITATIVE ESTIMATION METHOD OF MIGRATING INSECTS USING WEATHER RADAR BY HIGH RESOLUTION RADAR JOINT OBSERVATION

Jiayi Li^{1,2}, Kai Cui^{1,3,4*}, Cheng Hu^{1,2}, Rui Wang^{1,2}, Huafeng Mao^{1,2}

¹Radar Research Laboratory, School of Information and Electronics, Beijing Institute of Technology, Beijing, China, 100081

²Key Laboratory of Embedded Real-time Information Processing Technology, Radar Research Laboratory, School of Information and Electronic, Beijing Institute of Technology, Beijing, China, 100081

³School of Computer Sciences, Beijing Institute of Technology, Beijing, China, 100081
 ⁴Advanced Technology Research Institute, Beijing Institute of Technology, Jinan, China, 250300

G355 COMPARATIVE ANALYSIS OF REFLECTIVITY FACTORS BETWEEN GPM SPACEBORNE DUALFREQUENCY PRECIPITIATION RADAR AND SBAND RADAR

Qian Yang¹, Fei Ye¹, Lixia Shi^{2*}, Wei She³, Lu Li⁴, Jiao He¹,

Jiazhi Yin¹, Zehao Huang¹, Yiyuan Fu¹

¹Changsha Meteorological Radar Calibration Center, Changsha, China

²Inner Mongolia Bayannur Meteorological Bureau, Bayannur, China

³Changsha Meteorological Bureau, Changsha, China

⁴CMA Meteorological Observation Centre, Beijing, China



G367 HYBRID INTEGRATION DETECTION OF MOVING TARGET WITH MODERATELY FLUCTUATING RCS

Hongying Zheng, Qilei Zhang*, Yongsheng Zhang, Shangqu Yan College of Electronic Science and Technology, National University of Defense Technology, Changsha, China

G379 ASSESSMENT OF REFINED X-BAND POLARIMETRIC RADAR TECHNOLOGY APPLICATION

Hui Wang¹, Yue Lai¹, Siteng Li^{2*}, Haifeng Yu³, Shuai Zhang⁴, Qingchun Meng¹

¹Beijing Meteorological Observation Center, Beijing, China

²Institute of Urban Meteorology, Beijing, China

³HuaYun Metstar Radar (Beijing) Co., Ltd, Beijing, China

⁴Radar Meteorological Center, CMA, Beijing, China

G399 URBAN AREA EXTRACTION BASED ON POLARIMETRIC FEATURES USING DP-UNET

Canbin Hu¹, Yifei Wang¹, Xiaokun Sun^{1*}, Hongyun Chen¹,

Yang Chen¹, Deliang Xiang^{1,2,3}

¹College of Information Science and Technology, Beijing University of Chemical Technology, Beijing, China

²Beijing Advanced Innovation Center for Soft Matter Science and Engineering, Beijing University of Chemical Technology, Beijing, China

³Interdisciplinary Research Center for Artificial Intelligence, Beijing University of Chemical Technology, Beijing, China

G414 AN INSECT SWARM SEGMENTATION ALGORITHM BASED ON MASK R-CNN

Zhibo Zhang^{1,3}, Weidong Li^{1,2,3}*, Rui Wang^{1,2,3}, Lianjun Wang^{1,3}, Fan Zhang^{1,3}, ChengHu^{1,2,3}

¹Radar Research Lab, School of Information and Electronics Beijing Institute of Technology, Beijing, China

²Advanced Technology Research Institute, Beijing Institute of Technology, Jinan, Shandong, China

³Beijing Key Laboratory of Real-Time Information Processing Technology of Embedded (Beijing Institute of Technology), Beijing, China

G420 MULTILAYER RANGE MIGRATION BASED ON AUTOFOCUSING TECHNOLOGY USING GPR DATA

Jingbo Wang¹, Xiaopeng Yang¹, Tian Lan^{2*}

¹School of information and electronics, Beijing Institute of Technology, 100081, Beijing, China

²Chongqing Innovation Center, Beijing Institute of Technology, 401120, Chongqing, China

G475 SINGLE-CHANNEL MILLIMETER WAVE RADAR NLOS IMAGING BASED ON MULTIPATH EFFECT

Chenrui Zhang, Zhanyu Zhu*

School of Electronic and Information Engineering, Soochow University, 215006, Suzhou, China



G476 MULTIBAND ITERATIVE COHERENT PROCESSING METHOD BASED ON THE ADMM FRAMEWORK

Ruimin Lu^{1,3}, Weidong Li^{1,2,3*}, Rui Wang^{1,2,3}, Lianjun Wang^{1,3},

Muyang Li^{1,3}, Cheng Hu^{1,2,3}

¹Radar Research Lab, School of Information and Electronics, Beijing Institute of Technology, Beijing, China

²Advanced Technology Research Institute, Beijing Institute of Technology, Jinan, China ³Key Laboratory of Real-Time Information Processing Technology of Embedded (Beijing Institute of Technology), Ministry of Education, Beijing, China

G489 THE OPTIMAL PARTITION NUMBER ESTIMATION ALGORITHM BASED ON VARIATIONAL INFERENCE

Jichuan Zhang¹, Qi Jiang^{1*}, Liang Xu¹, Rui Wang¹²³, Cheng Hu¹²³

¹The Radar Research Lab, School of Information and Electronics, Beijing Institute of Technology, Beijing100081, China

²The Advanced Technology Research Institute, Beijing Institute of Technology, Jinan 250300, China

³The Beijing Key Laboratory of Embedded Real-Time Information Processing Technology, Beijing 100081, China

G499 FULLY POLARIZED RADAR TARGET DETECTION AND WAVEFORM OPTIMIZATION UNDER RAINY CONDITION

Xinda Li¹, Xu Cheng², Xinjie Ju¹, Xuesong Wang¹, Jianbing Li^{1*}

¹College of Electronic Science and Technology, National University of Defense Technology, Changsha, Hunan410073, China

¹State Key Laboratory of Complex Electromagnetic Environment Effects on Electronics and Information System, Changsha, Hunan 410073, China

²School of Computer Science and Engineering, Wuhan Institute of Technology, Wuhan 430205, China

²Hubei Key Laboratory of Intelligent Robot, Wuhan 430205, China

G559 NEAR-FIELD MILLIMETRE WAVE SAR IMAGING FOR NONDESTRUCTIVE TESTING

Huihui Dai, Yuhui He, Weikai Luo, Fangzheng Zhang*, Shilong Pan College of Electronic and Information Engineering Nanjing University of Aeronautics and Astronautics, Nanjing, China

G564 PERFORMANCE OF LOGISTIC AND TENT CHAOTIC SEQUENCES IN DIRECT SPREAD SPECTRUM COMMUNICATION APPLICATION

Guangkai Liu^{1*}, Guo Jie¹, Cheng Cheng¹, Jin Wang², Da Tang¹

¹Beijing Institute of Tracking and Telecommunication Technology, Beijing, China

²Shanghai Aerospace Electronic Technology Institute, Shanghai, China



G565 CLASSIFICATION OF BIRD AND DRONE BASED ON RADAR TIME-FREQUENCY ANALYSIS

Jialin Li^{1,2,3}, Weidong Li^{1,2,3*}, Rui Wang^{1,2,3}, Haibo Liu^{1,3},

Lianjun Wang^{1,2,3}, TianRan Zhang⁴

¹Radar Research Lab, School of Information and Electronics, Beijing Institute of Technology, Beijing 100081, China

²Advanced Technology Research Institute, Beijing Institute of Technology, Jinan, Shandong 250300, China

³Beijing Key Laboratory of Embedded Real-time Information Processing Technology (Beijing Institute of Technology), Ministry of Education, Beijing 100081, China ⁴Beijing Institute of Electronic System Engineering, Beijing 100854, China

G670 AN EARTH-BASED RADAR HIGH RESOLUTION IMAGING TECHNOLOGY OF THE MOON BASED ON SUB-APERTURE DELAY DOPPLER ALGORITHM

Guangwei Zhang^{1,2*}, Zegang Ding^{1,2,3}, Yi Wei^{1,2}, Gen Li^{1,2}, Tianyi Zhang^{1,2}

¹School of Information and Electronics, Beijing Institute of Technology, Beijing, China ²Beijing Key Laboratory of Embedded Real-time Information Processing Technology, Beijing Institute of Technology, Beijing, China

³Chongqing Innovation Center, Beijing Institute of Technology, Chongqing, China

G681 APPLICATION OF GROUND PENETRATING RADAR 3D DETECTION IN TUNNEL ENGINEERING

YANG Bing¹, LI Xinzheng², ZHANG Xiaowei², WANG Boquan³, JIN Xiaoguang^{1*}
¹School of Civil Engineering, Chongqing University, Chongqing 400045, China
²China Railway Changjiang Traffic Design Group Co. Ltd., Chongqing 401121, China
³The 5th Engineer Co. Ltd. of China Railway 11th Bureau Group, Chongqing 400030, China

G722 TIME DOMAIN ECHO SIMULATION OF AIRSHIPBORNE WEATHER RADAR BASED ON GROUNDBASED RADAR DATA

Zhijie Hu¹, Xichao Dong^{1*}, Zewei Zhao¹, Sihan Wang¹

¹Beijing Institute of Technology Chongqing Innovation Center, Chongqing, China

G742 CONVEX OPTIMIZATION BASED NEAR FIELD FOCUSING TECHNIQUE

Hao Wang¹, Qifei Zhang¹, Lianfeng Chen¹, Linyan Guo^{1,2*}

¹School of Geophysics and Information Technology, China University of Geosciences, Beijing 100083, China

²Key Laboratory of Intraplate Volcanoes and Earthquakes (China University of Geosciences, Beijing) , Ministry of Education, Beijing 100083, China

G750 ORBIT ERROR ESTIMATION IN GROUND-BASEDRADAR LUNAR 3D IMAGING BASED ON MINIMUMENTROPY

Yuewen Yang^{1,2}, Kaiwen Zhu^{1,2*}, Zhen Wang^{1,2}, Zegang Ding^{1,2,3}

¹Radar Research Laboratory, School of Information and Electronics, Beijing Institute of Technology, Beijing, China

²Beijing Key Laboratory of Embedded Real-time Information Processing Technology, Beijing Institute of Technology, Beijing, China

³Beijing Institute of Technology Chongqing Innovation Center, Chongqing, China



G758 DETECTION OF PRE-SEISMIC DEFORMATION OF 2021 MADUO M7.4 EARTHQUAKE BY USING ASF HYP3

Weiwei Bian, Jicang Wu*, Baocheng Lei, Lei Zhang, Hongyu Liang Tongji University, College of Surveying and Geo-Informatics, Shanghai, China

G762 GROUND-BASED RADAR THREE-DIMENSIONAL IMAGING FOR MOON UNDER SPARSE OBSERVATIONS

Peiyao Liu^{1,2,3}, Kaiwen Zhu^{1,2*}, Zhen Wang^{1,2}, Zegang Ding^{1,2,3}

¹Radar Research Laboratory, School of Information and Electronics, Beijing Institute of Technology, Beijing, China

²Beijing Key Laboratory of Embedded Real-time Information Processing Technology, Beijing Institute of Technology, Beijing, China

³Chongqing Innovation Center, Beijing Institute of Technology, Chongqing, China

G764 MONITORING DEFORMATION OF BAIHETAN HYDROPOWER STATION BEFORE AND AFTER RESERVOIR IMPOUNDMENT BY USING TCP INSAR TECHNOLOGY

Kaiwen Yang¹, Jicang Wu^{1*}, Lei Zhang¹, Hongyu Liang¹, Weiwei Wu², Guojie Meng² ¹College of Surveying and Geo-Informatics, Tongji University, Shanghai, China ²Institute of Earthquake Forecasting, China Earthquake Administration, Beijing

G800 JOINT ACCURACY EVALUATION METHOD OF MULTIPLE SCENARIOS FOR GNSS-BASED INSAR SYSTEM

Yunxuan Duan^{1,2}, Feifeng Liu^{1,2*}, Zhixiang Xu¹

¹School of Information and Electronics, Beijing Institute of Technology, Beijing, China ²Key Laboratory of Electronic and Information Technology in Satellite Navigation (Beijing Institute of Technology), Ministry of Education, Beijing 100081, China

G880 GEO-CORRECTION METHOD FOR MICRO-DEFORMATION MONITORING RADAR IMAGE AND DEM FUSION

Zhiyong Wang, Weixian Tan*, Pingping Huang, Yaolong Qi, Wei Xu, Zhiqi Gao, Yuejuan Chen, Xinru Guo

Inner Mongolia University of Technology, Hohhot 010051, China Inner Mongolia Key Laboratory of Radar Technology and Application, F

Inner Mongolia Key Laboratory of Radar Technology and Application, Hohhot 010051, China

G895 DESIGNS OF EARTH-BASED BI-STATION SYSTEM COMBINED WITH RADAR AND RADIO TELESCOPE FOR POLIN-SAR APPLICATION IN RADAR ASTRONOMY

Song YANG^{1,2}, Qiang GUO¹, Zonghua DING², Jinghai SUN³

¹Harbin Engineering University, Harbin, China

²China Research Institute of Radiowave Propagation, Qingdao, China

³The National Astronomical Observatories of the Chinese Academy of Sciences, Beijing, China



G919 PRELIMINARY RESULT OF TIME DELAY ESTIMATION METHOD BASED ON RANGE VERNIER TECHNIQUE

Yumin Zhu^{1,2}, Han Li^{1*}, Tianyi Zhang¹, Junjie Huang¹, Zegang Ding^{1,2}

¹School of Information and Electronics, Beijing Institute of Technology, Beijing, China

²Chongqing Innovation Center, Beijing Institute of Technology, Chongqing, China

G920 STUDY AN ADAPTIVE MEAN FILTERING METHOD FOR DIFFERENTIAL SAR INTERFEROMETRY

Weizuo Zhao, Weixian Tan*, Pingping Huang, Yaolong Qi, Wei Xu, Zhiqi Gao, Yuejuan Chen

Inner Mongolia University of Technology, Hohhot 010051, China

Inner Mongolia Key Laboratory of Radar Technology and Application, Hohhot 010051, China

G931 ANALYSIS OF PHASE SPACE-VARING CHARACTERISTICS OF CIRCULAR APERTURE MICRO-DEFORMATION MONITORING RADAR

Xinru Guo^{1,2}, Weixian Tan^{1,2*}, Yuan Gao³, Pingping Huang^{1,2}, Yaolong Qi^{1,2},

Wei Xu^{1,2},Zhiqi Gao^{1,2}, Xingyan Guo^{1,2}, Zhiyong Wang^{1,2}

¹Inner Mongolia University of Technology, Hohhot 010051, China

²Inner Mongolia Key Laboratory of Radar Technology and Application, Hohhot 010051, China

³Aerospace New Meteorological Technology Co., Ltd.

G958 ROTATIONAL STATUS INVERSION OF ASTEROIDS BASED ON ELLIPSOIDAL MODEL

Jiaxing Wang¹, Zehua Dong^{1,2*}, Zegang Ding^{1,2}

¹School of Information and Electronics, Beijing Institute of Technology, Beijing 100081, China

²Chongqing Innovation Center, Beijing Institute of Technology, Chongqing 401147, China

G968 ECHO MODELING FOR ASTEROIDS WITH ROUGH SURFACE INGOUND-BASED SAR IMAGING

Ziyi Zhou^{1,2}, Kaiwen Zhu^{1,2}, Yangkai Wei^{1,2*}, Zegang Ding^{1,2,3}

¹School of Information and Electronics, Beijing Institute of Technology, Beijing, China ²Beijing Key Laboratory of Embedded Real-Time Information Processing Technology,

Beijing Key Laboratory of Embedded Real-Time Information Processing Technology, Beijing, China

³Chongqing Innovation Center, Beijing Institute of Technology, Chongqing, China

G996 HIGH-PRECISION DSM-BASED ALGORITHM FOR SAR ABSOLUTE RADIATION CALIBRATION

Fanyi Tang¹, Junrui Wang², Zhibin Wang³, Jiahan Lou¹, Huancheng Guo¹, ZhenfangLi^{1*}

¹National Key Laboratory of Radar Signal Processing, Xidian University, Xi'an, China

²ShangHai Institute of Aerospace Electronics Technology, Shanghai, China

³Country Institute of Remote Sensing Satellite, China Academy of Space Technology, Beijing, China



B0576 A THIN TUNABLE ABSORBING METAMATERIAL FOR INTELLIGENT STEALTH IN L BAND

Yu Huaijin¹

¹Unit 95696 of PLA, Chongqing, China

D0006 SATELLITE-MISSILE BISTATIC FORWARDLOOKING SAR IMAGING OF SHIP TARGET VIA HYBRID SAR-ISAR ALGORITHM

Guangzhao Qian¹, Yong Wang²


¹ School of Electronics and Information Engineering, Harbin Institute of Technology, Harbin, China

 $^{\rm 2}$ School of Electronics and Information Engineering, Harbin Institute of Technology, Harbin, China



About Chongqing

Hongya Cave (Hongyadong)



Hongya Cave has a history of over 2,300 years. It was a military fortress from the ancient Ba State (1046 BC - 256 BC) to the Ming and Qing Dynasties (1368 - 1911), and was also the site of the earliest and most developed pier of ancient China. The site now houses a large-scale stilt house complex built alongside a steep cliff on the bank of Jialing River. It has become a popular destination for visitors to experience Bayu culture - a Chinese ethnic culture, and taste delicious food. The stunning night view is a highlight and should not be missed. Hongyadong is an

11-storey, 75 meters (245 feet) stilt house abutting a steep cliff. It is popular with tourists for its similar appearance to a building in Spirited Away, a masterpiece of a famous Japanese cartoonist, Hayao Miyazaki. It is incredible that the 1st floor and the 11th floor are accessible by two different roads. Visitors can take an elevator to each level where various bars, café and restaurants are arranged. People can also see the symbolic Hongya Dripping on the 2nd floor, which is a small waterfall cascading down the cliff-face. It is regarded as one of the 12 Bayu Sites.

Ciqikou (Chongqing Ancient Town)



Ciqikou means "Porcelain Port" in Chinese by its name. In the early Qing Dynasty, due to the abundance and transfer of porcelain, the place was named Ciqikou as an important pier along the Jialing River. There is a poem goes that "Hundreds of ships are rowing ashore in the daytime, thousands of lights are shinning brightly in the evening", showing the prosperity of the town at the time. Also, epitomizing the ancient Chongqing, Ciqikou is reputed as "Little Chongqing". In Ciqikou, you can not only enjoy the

charm of ancient architecture, but also experience the authentic Chongqing food. At the same time, there are a variety of handicraft shops, specialty food stalls and tea houses in the town, which make people linger.

Chongqing Jiefangbei Pedestrian Street



Jiefangbei stands in the most prosperous downtown center of Chongqing Jiefangbei, or the People's Liberation Monument, formerly known as the Monument of Victory in the War of Resistance, is a 27.51-meter high building. It is the center of the city, marked as Chongqing's commercial heart. It is surrounded by broad, paved pedestrian square and numerous glassy office skyscrapers and highrise hotels. Jeifangbei Shopping Square, itself completed at the end of 1997, is 400 meters from east to west, and 350 meters from north to south, covering an area

of 24, 400 m². Around the square are more than 3,000 stores various kinds of shops, with more than two dozen shopping centers, star-graded hotels, offices such as banks, stock markets, trade and finance companies, postal and telecommunication services, and places of entertainment.



Dazu Rock Carvings



Dazu Rock Carvings in Chongqing are famous for their large scale, exquisite carvings, diverse themes, rich connotations and complete preservation. These carvings can date from the 9th to the 13th century. It integrates the essence of Chinese Buddhism, Taoism and Confucianism, and has become a bright pearl in Chinese grotto art with its distinctive characteristics of nationality and life. With a large number of physical images and written historical materials, it shows the style of Chinese stone carving art

and the development and change of folk religious beliefs from different aspects from the end of the ninth century to the middle of the 13th century, and has made important contributions to the innovation and development of Chinese stone carving art, and has irreplaceable historical, artistic and scientific value of the previous grottoes. Many Europeans, especially the French, dote on Dazu stone carvings.

Wulong Sinkhole



Wulong Sinkhole in Chongqing represents the extraordinary workmanship of nature, creating a geological wonder. The sinkhole is located in Wulong Tiankeng National Geopark, which is the largest national geopark in Chongqing. With the natural sinkhole group, bridge group, the wonder of the ground crack, and spectacular waterfall as its main features, Wulong Sinkhole has been designated as a key scenic spot globally. It mainly includes the sinkhole itself, Natural Three

Bridges and Wulong Crack scenic spot. The karst geological and geomorphic features in the park are particularly prominent. With the world's largest naturally-formed bridge group and the world's second largest sinkhole group, as well as the typical karst landform characteristics, these surface cracks are synonymous for being spectacular and majestic. Here is not only a great sightseeing resort, but also a teaching book for people to see nature, understand nature, and learn to protect nature.



Transportation

Hilton Chongging Liangjiang New Area



Arrival guide

Hilton Chongqing Liangjiang New Area is located in the heart of Chongqing Liangjiang New Area, close to Chongqing Liangjiang Digital Economy Industrial Park. The hotel is just a 10-minute drive from North Square of Chongqing North Railway Station, and close to Chongqing Jiangbei International Airport. It is also easy to reach Guanyinqiao Shopping Center, Hongya Cave, Ciqikou and other internet-famous spots.

From Airport

Chongqing Jiangbei International Airport

20 km, a 21-minute drive from Chongqing Jiangbei International Airport.

From Railway Station

North Square of Chongqing North Railway Station

5 km, a 10-minute drive from North Square of Chongqing North Railway Station.

Chongqing West Railway Station

18 km, a 20-minute drive from Chongqing West Railway Station.

From Metro

Honghudonglu station

617 m, a six-minute walk from Honghudonglu station.

雷科防务 RAG

Beijing Raco Defense Technology Co, Ltd. (abbr. "RACODEF") is a public company in Shenzhen Stock Exchange (SZSE: 002413), with a registered capital of 1.34 billion RMB, and over 2,000 employees. RACODEF is composed of a series of subsidiary companies, including Beijing Racobit Electronic Information Technology Co., Ltd., Bejing Racobit Aerospace Information Technology Co., Ltd., Chengdu ACTi Technology & Development Co., Ltd., Xi'an Keyway Technology Co., Ltd., Xi'an HengDa Microwave Technology Development Co., Ltd. and YaoYun Technology (Xi'an) Co., Ltd, and focusing on businesses of radar systems, application of satellites, intelligent controlling, secure storage and intelligent & Internet connecting utilities. RACODEF adhere to independent innovation, and mastering several key technologies, is national high-tech enterprise. RACODEF has a national postdoctoral research station, and has official enterprise technological centers in Beijing and Sichuan province, is also qualified as a national "little giant" firm. RACODEF has manufacturing bases in Xi' an and Chengdu, utilizing advanced manufacturing technologies, and established intelligent CNC.

RACODEF always carries out its activities based on the enterprise spirits motto of "for country, team-working, hard-working, innovative", adhere to leading the innovation, blending development, focusing on serve the development of national defense and military industry, also national economy construction. Offering top class products, solutions and services to our customers.





More Information